

CONCEPT PLAN REVIEW: TRINITY COURT (PROJECT #21-071)

SUMMARY REPORT

TOWN OF CHAPEL HILL PLANNING DEPARTMENT

Colleen Willger, Director Judy Johnson, Assistant Director

PROPERTY ADDRESS

Trinity Court, off of Pritchard Avenue Extension

MEETING DATE

November 17, 2021

APPLICANT

Timmons Group, on behalf of Town of Chapel Hill

STAFF RECOMMENDATION

That the Council adopt the resolution transmitting comments to the applicant regarding the proposed development.

PROCESS

- The Council will hear the applicant's presentation, receive comments from the Community Design Commission, Housing Advisory Board, and Stormwater Management Utility Advisory Board, hear public comments, and offer suggestions to the applicant.
- Because this review is a Concept Plan submittal, statements by individual Council members this evening do not represent an official position or commitment on the part of a Council member with respect to the position he or she may take when and if the Council considers a formal application.
- The Community Design Commission reviewed a concept plan for this site on October 26, 2021.
- The Housing Advisory Board reviewed a concept plan for this site on November 9, 2021.
- The Stormwater Management Utility Advisory Board reviewed a concept plan for this site on October 26, 2021.

DECISION POINTS

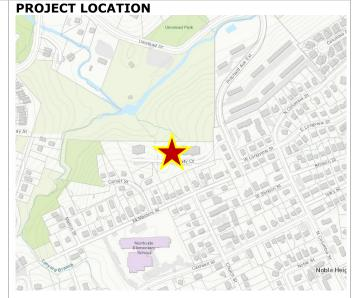
 The site is identified on the Future Land Use Map as High Residential, described as generally 8-15+ units per acre.

PROJECT OVERVIEW

This approximately 3.5-acre site is located on the west side of Pritchard Avenue Extension between Umstead Drive and North Columbia Street and is zoned Residential-4 (R-4). The property currently is the site of the Trinity Court Public Housing development.

The applicant proposes to demolish the two existing buildings and construct approximately 54 new affordable rental dwelling units within two buildings. The parcel is bisected with a 50-foot Jordan Buffer zone as well as a sewer easement. The proposal does not include encroachment into the stream buffer.

The Town's Urban Designer has had an introductory meeting with the project team. As the project details develop, the Urban Designer will be engaged for input into the review process.



ATTACHMENTS

- 1. Concept Plan Report
- 2. Draft Staff Presentation
- 3. Resolution A, transmitting comments to the applicant
- 4. Advisory Board recommendations
- 5. Applicant Materials



LONG-RANGE PLANS EVALUATION

The following report provides an evaluation by staff of the Concept Plan site, based on long-range planning considerations.

| PROPOSED LAND USE Affordable Housing | |
|--|--|
| SURROUNDING PROPERTIES – EXISTING LAND USES Vacant (North), Single Family (South, East & West) | |
| FLUM SUB-AREA NA | |
| | |
| | |
| ☐ Climate Action and Response Plan (NEW) | |
| $\hfill \square$ West Rosemary Street Development Guide | |
| ☐ Central West Small Area Plan | |
| | |
| | |

SUMMARY OF PLAN CONSIDERATIONS AFFECTING SITE

Map excerpts on following pages demonstrate the Plan Considerations listed below. The location of Trinity Court is marked with the symbol.

Future Land Use Map (FLUM)

Not applicable.

Mobility and Connectivity Plan

- No proposed bike facilities are proposed for this site.
- Facilities are proposed to the site north of this site.
- The applicant should **coordinate with Chapel Hill Transit** for the latest information on BRT design, station locations and any potential connections.

Parks Comprehensive Plan

- The site is adjacent to Umstead Park and falls within its Community Park Service Area / Neighborhood Park Service Area.
- No additional Neighborhood Parks or Community Parks are proposed in the vicinity of the site.

Greenways Master Plan

- There are no proposed greenway facilities impacting the site.
- Facilities are proposed to the site north of this site.

Chapel Hill Bike Plan

• Mapping of future bike facilities in the Bike Plan is superseded by the Mobility and Connectivity Plan. The Bike Plan provides some additional detail on facility design.

Cultural Arts Plan

- No opportunities for integrating public art are identified at locations that impact the site.
- Facilities are proposed to the site north of this site.

Stormwater Management Master Plan

 The site is located in the Middle Bolin Creek. The applicant should coordinate with Chapel Hill's Stormwater Management Division to understand relevant stormwater considerations.

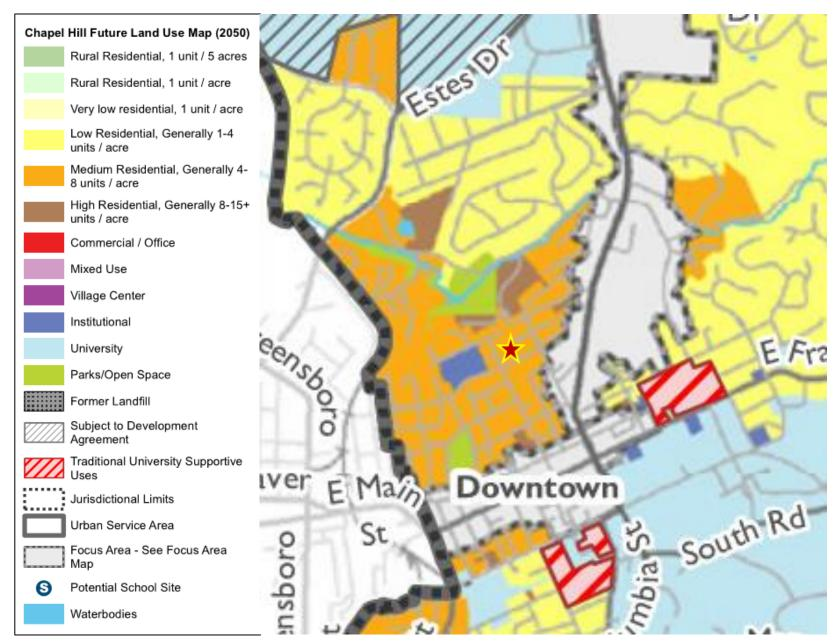
Climate Action and Response Plan (NEW)

(Note: no map excerpt provided, as the Plan is generally text-based)

- Developing the site in accordance with the Future Land Use Map would contribute to the following Plan actions:
 - Create walkable, bikeable, transit-served neighborhoods
 - Increase bicycling, walking, and transit use
- Conditions for development could contribute to the other actions in the plan such as:
 - Net-zero emissions for new construction
 - Create a town-wide EV charging station network
 - Protect water quality, natural, and agricultural resources
 - Enhance green infrastructure

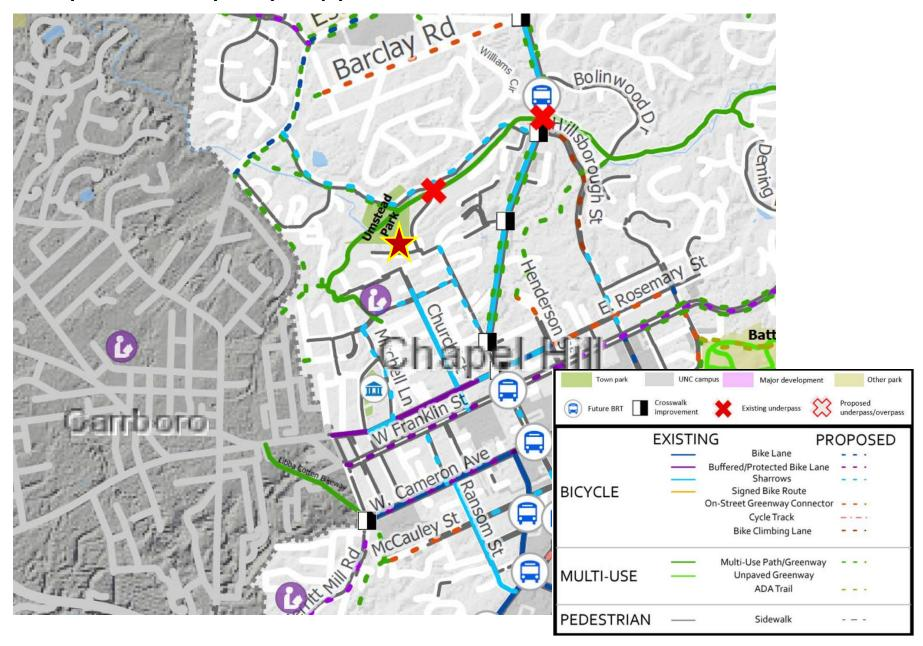
Trinity Court

Future Land Use Map (FLUM)



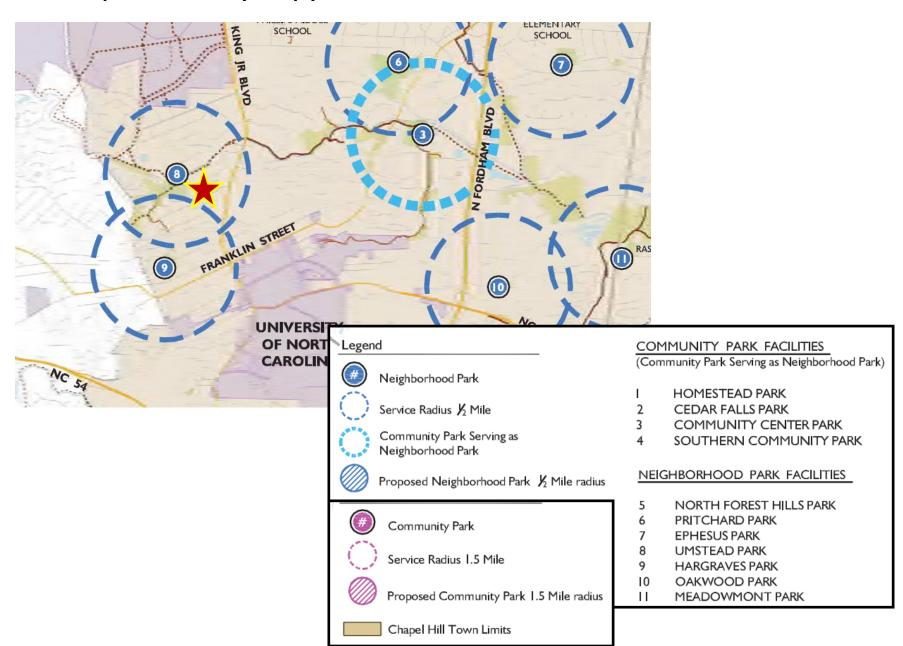
Trinity Court

Mobility and Connectivity Plan (Excerpt)

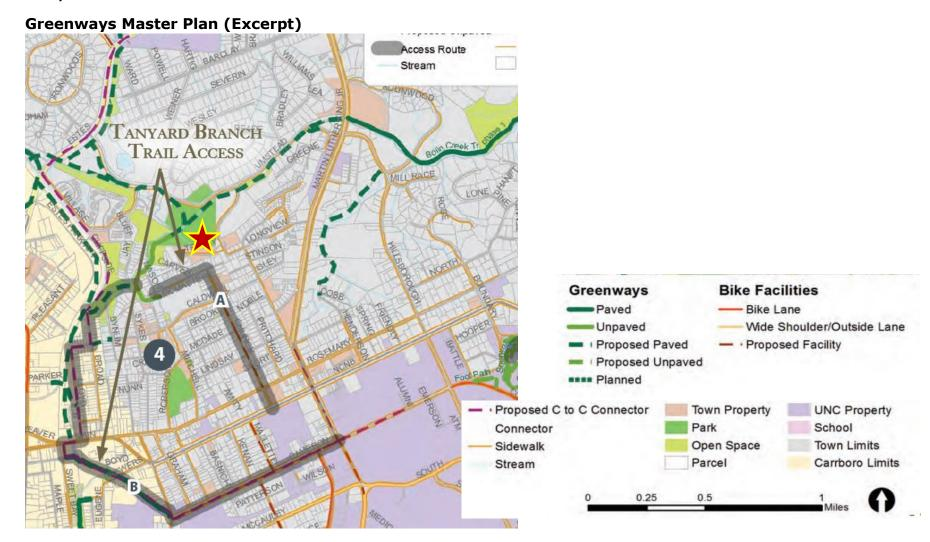


Trinity Court

Parks Comprehensive Plan (Excerpt)



Trinity Court



Trinity Court

Cultural Arts Plan (Excerpt)



Stormwater Management Master Plan (Excerpt)

