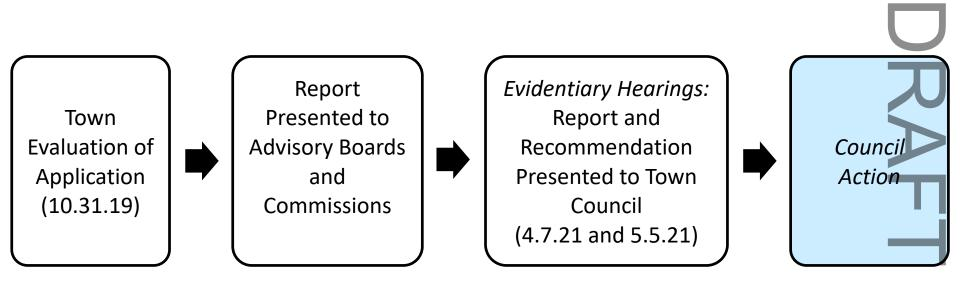


University Place Special Use Permit Modification

Town Council June 9, 2021

Consider Adoption of Resolution of Consistency and Enactment of Ordinance A.



University Place– Type of Application

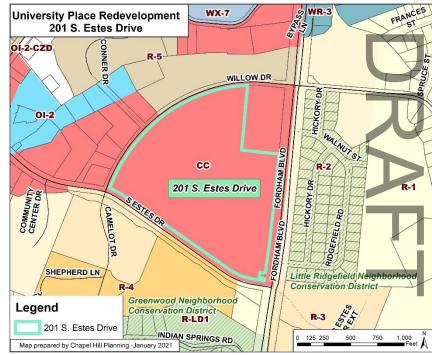
4.5.2 Standards and Findings of Fact.

- 1. That the use or development is located, designed, and proposed to be operated so as to maintain or promote the public health, safety, and general welfare;
- That the use or development complies with all required regulations and standards of this chapter, including all applicable provisions of articles 3 and 5, the applicable specific standards contained in the supplemental use regulations (article 6), and with all other applicable regulations;
- 3. That the use or development is located, designed, and proposed to be operated so as to maintain or enhance the value of contiguous property, or that the use or development is a public necessity; and
- 4. That the use or development conforms with the general plans for the physical development of the town as embodied in this appendix and in the comprehensive plan.

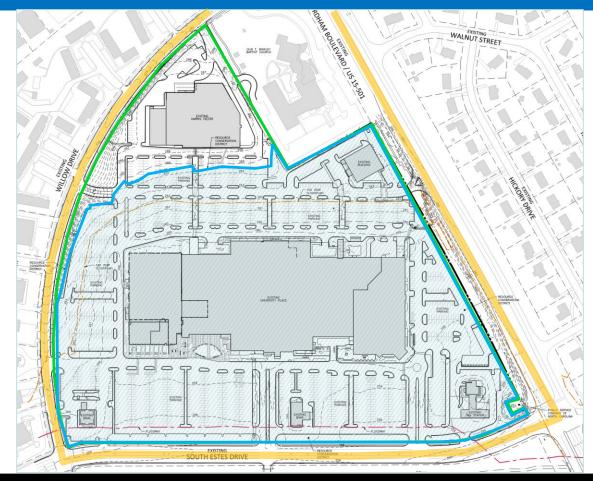
University Place– Project Summary

The proposal defines uses and building area within a phased block plan, paired with Design Standards, that will influence the development. No exact building layout is proposed at this time. The applicant has proposed limited uses as compared to what is permitted by the Community Commercial (CC) zoning designation.

- Floor area: up to 810,914 sq. ft.
- Land area: 43.4 acres
- Current zoning: Community Commercial (CC)
- Permitted Uses, outlined in the Design Standards, include residential, office, hotel, commercial, and wireless communication facilities.
- The Transportation Impact Analysis conveys impacts related to each phase of the project build-out



University Place– Existing Conditions



University Place–Updates since Public Hearing

- Multi-family conversion rights
- Fordham Boulevard multi-use path
- Solar Installation
- Affordable Housing



- Modifications to regulations include:
 - Dimensional Standards (Height, Setbacks, Impervious Surface)
 - Required Buffers and Tree Canopy Coverage
 - Parking Standards
 - Signs
 - Resource Conservation District Standards

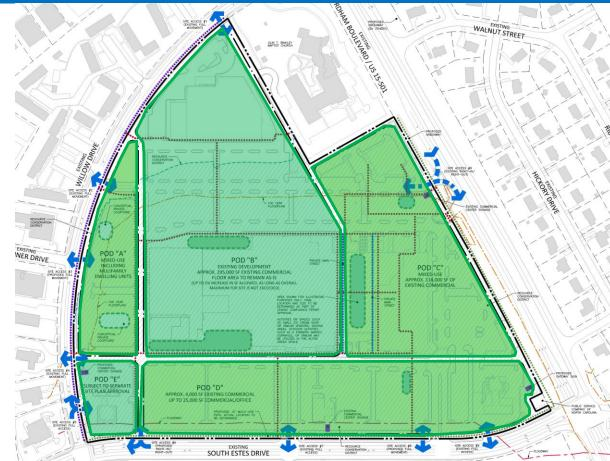
Consider Adoption of Resolution of Consistency and Enactment of Ordinance A.

University Place– Recommendations

Boards/Commissions	Recommendation	Conditions/Comments	
Community Design Commission	Approval		
Transportation and Connectivity Board	Approval with Conditions	Additional Transit stops, traffic calming, bike storage locations	
Housing Advisory Board	Approval		
Environmental Stewardship Advisory Board	Approval with Conditions	Tree canopy, additional green efforts	
Planning Commission	Approval with Conditions	Impervious surface, tree canopy coverage, signage	
Stormwater Management Utility Advisory Board	Approval with Conditions	Impervious surface, flood plain	

	Phase 1 (2023)	Phase 2 (2025)	Phase 3 (2027)	
Commercial	350,000 sq ft		100,000 sq ft	
Residential	255 units		45 units	
Office		50,000 sq ft	100,000 sq ft	
Hotel			150 Rooms	

University Place–Proposed Changes



Pod A – Existing surface parking to become a dense multi-use w/ new parking structure Pod B-±295,000 SF of existing commercial to be renovated. Conversion of interior mall space into exterior

Space with enhanced outdoor amenity and green spaces

Pod C- Demo of portion of mall. To be focused around central park/ green space. Will be pedestrian focused flanked by urban 'main streets' Pod D-Existing parking area. Limited due

to the floodplain. There may be redevelopment of a few existing buildings, which include banks and gas station. <u>Pod E</u> – Existing bank, currently under review for a zoning compliance permit for a demo and rebuild.