

CONCEPT PLAN REVIEW: JAY STREET APARTMENTS, 66 JAY STREET (PROJECT #21-027)

SUMMARY REPORT

TOWN OF CHAPEL HILL PLANNING DEPARTMENT

Colleen Willger, Director

Judy Johnson, Assistant Director Becky McDonnell, Planner II

	DEDTY	ADDE	FCC
PKU	PERTY	AUUK	(E22

66 Jay Street

MEETING DATE

May 19, 2021

APPLICANT

Taft-Mills Group, LLC, on behalf of Town of Chapel Hill

STAFF RECOMMENDATION

That the Council adopt the resolution transmitting comments to the applicant regarding the proposed development.

PROCESS

- The Council will hear the applicant's presentation, receive comments from the Community Design Commission, Housing Advisory Board, and Town Urban Designer, hear public comments, and offer suggestions to the applicant.
- Because this review is a Concept Plan submittal, statements by individual Council members this evening do not represent an official position or commitment on the part of a Council member with respect to the position he or she may take when and if the Council considers a formal application.
- The Community Design Commission reviewed a concept plan for this site on May 10, 2021.
- The Housing Advisory Board reviewed a concept plan for this site on May 11, 2021.

DECISION POINTS

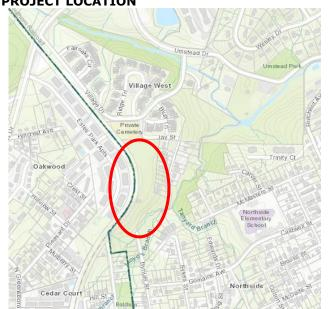
- A Special Use Permit (SUP) or Conditional Zoning review is typically required for the formal application. Alternatively, the applicant could request a Development Agreement.
- The applicant has been advised to discuss their preferred process with Council tonight.

PROJECT OVERVIEW

The 7.5-acre site consists of a parcel situated south and west of Jay Street, to the east of the Southern Railroad right-of-way and is south of Village West. The site is currently zoned Residential-3 (R-3) and is mostly wooded.

The proposal is to construct two apartment buildings with approximately 48-52 dwelling units. The proposal is an affordable housing complex. The Town has entered into a Memorandum of Understanding and is negotiating an agreement with a development partner to develop affordable housing on this Town-owned property. The site contains approximately 1.9 acres of Resource Conservation District buffer area associated with the Tanyard Branch.

PROJECT LOCATION



ATTACHMENTS

- 1. Concept Plan Report
- 2. Draft Staff Presentation
- 3. Resolution A
- 4. Advisory Board Comments
- 5. Applicant Materials

OHAPEL HILL

LONG-RANGE PLANS EVALUATION

Jay Street Apartments

The following report provides an evaluation by Planning Staff of the Concept Plan site, based on long-range planning considerations.

PROPERTY ADDRESS	APPLICANT	CURRENT ZONING DISTRICT
66 Jay Street	1 /	Residential-3 (R-3)
	the Town of Chapel Hill	

EXISTING LAND USE Vacant	PROPOSED LAND USE Multifamily Residential		
SURROUNDING PROPERTIES – EXISTING LAND U Mixture of Residential uses (single-family, townhomes,	ROUNDING PROPERTIES – EXISTING LAND USES are of Residential uses (single-family, townhomes, low-rise multifamily) as well as a cemetery to the north		
FUTURE LAND USE MAP (FLUM) FOCUS AREA Not included	FLUM SUB-AREA Not applicable		
OTHER APPLICABLE ADOPTED PLANS ☑ Mobility and Connectivity Plan	⊠ Cultural Arts Plan		
☑ Parks Comprehensive Plan			
□ Greenways Master Plan	$\ \square$ West Rosemary Street Development Guide		
☐ Chapel Hill Bike Plan	☐ Central West Small Area Plan		

SUMMARY OF PLAN CONSIDERATIONS AFFECTING JAY STREET SITE

Map excerpts on following pages demonstrate the Plan Considerations listed below. The location of Jay Street property is marked with the symbol.

Future Land Use Map (FLUM)

The Future Land Use Map (2050) was adopted on December 9, 2020. It supersedes the 2020 Land Use Plan.

• The project area is shown as Medium Residential, generally 4-8 units/acre.

Mobility and Connectivity Plan

- The site is located adjacent to the Northside Neighborhood Conservation District. There are existing sidewalks nearby.
- The Bolin Creek Greenway and Tanyard Branch Greenway are located nearby, as well as a proposed extension of the greenway along the Southern Railroad right of way.

Parks Comprehensive Plan

- The site falls in the Neighborhood Park Service Radius of Umstead Park, and in the Community Park Service Radius of the Community Center Park.
- No additional Neighborhood Parks or Community Parks are proposed in this area.

Greenways Master Plan

• The existing Bolin Creek Greenway and Tanyard Branch Greenway are nearby, and a greenway along the Southern Railroad right of way is proposed, adjacent to the site.

Chapel Hill Mobility and Connectivity Plan

The Mobility and Connectivity Plan was adopted by Council in October 2020.

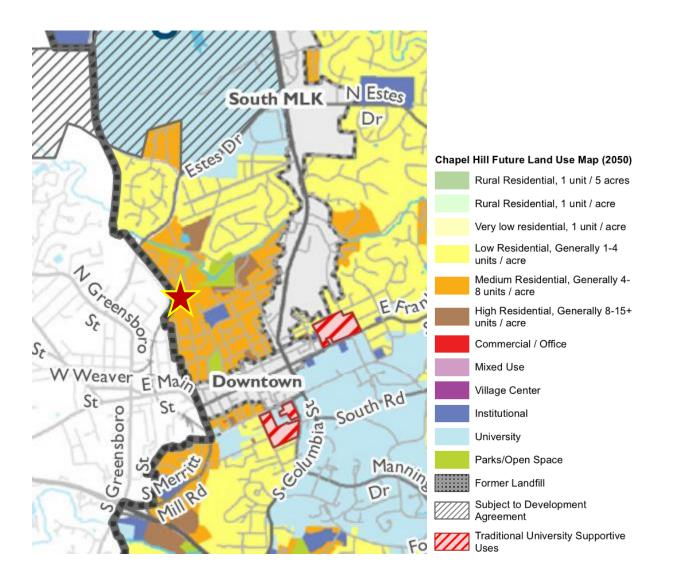
Cultural Arts Plan

• The Cultural Arts Plan identifies locations that are opportunities for integrating public art. No locations are proposed adjacent to this site.

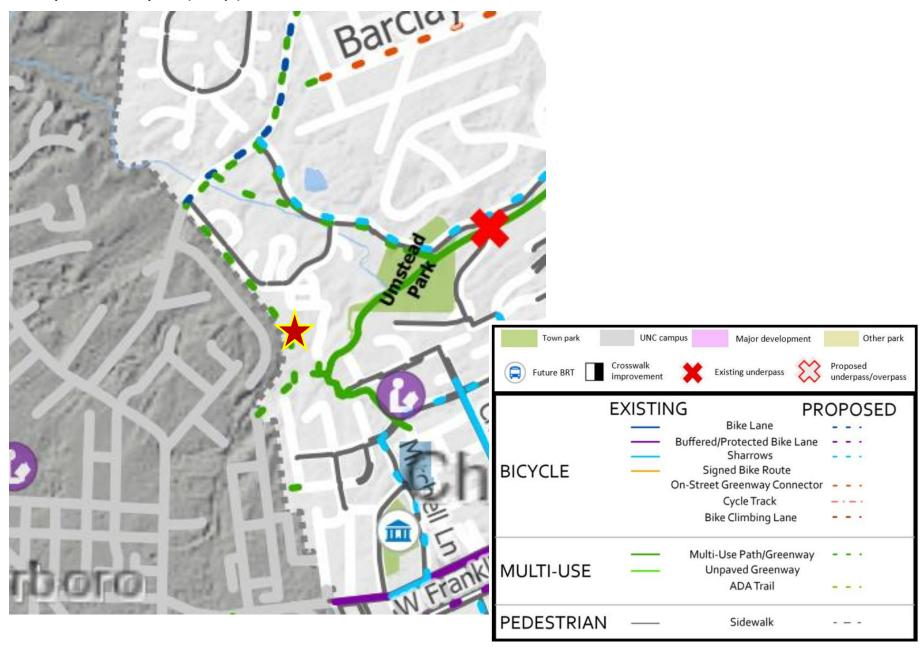
Stormwater Management Master Plan

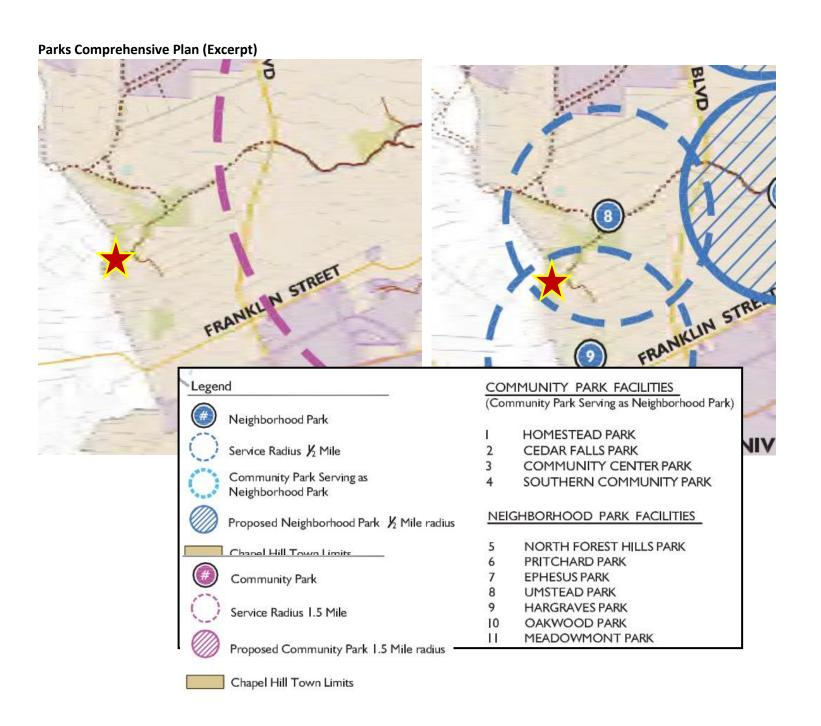
• The site is located in the Middle Bolin Street Subwatershed (BL4). The applicant should coordinate with Chapel Hill's Stormwater Management Division to understand relevant stormwater considerations.

Future Land Use Map (Excerpt)

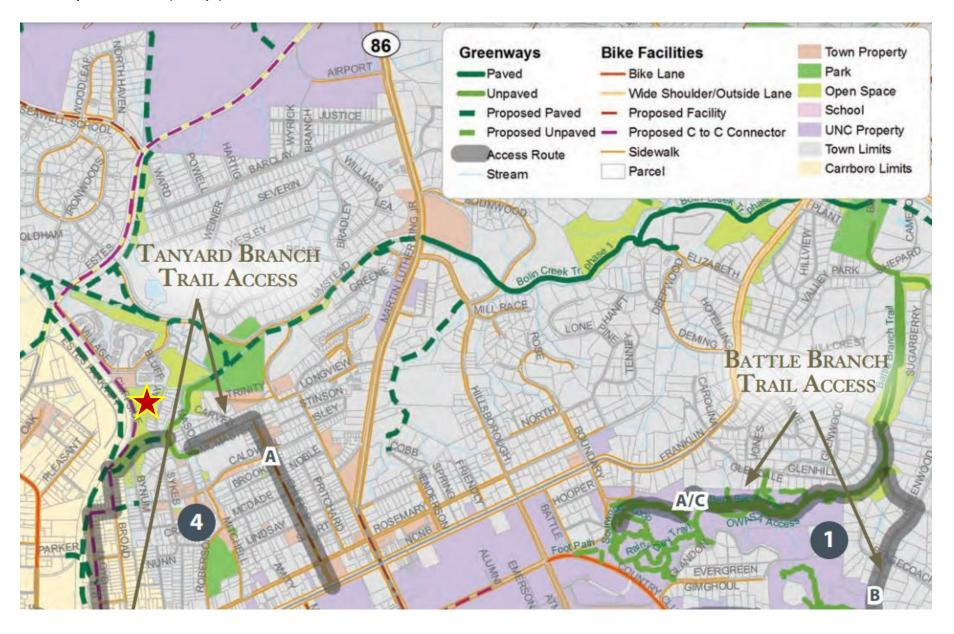


Mobility & Connectivity Plan (Excerpt)





Greenways Master Plan (Excerpt)



Cultural Arts Plan (Excerpt)

Shared Improvement Corridor

Proposed Paved Greenway

TTA Rail Corridor (Adopted 9-14-05)

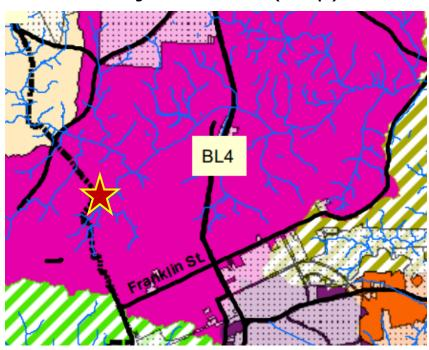
Future Non-Street Pedestrian and Transit Facilities

Future Nature Trail

Entranceway or Major Cross-Connector



Stormwater Management Master Plan (Excerpt)



Town Public Art: Existing or Funded B Existing Public Art Funded & Planned Public Art Public Lands & Town Boundaries Town Owned Land UNC Owned Land UNC Owned Land Chapel Hill Urban Services Boundary 2000 D 2000 Feet