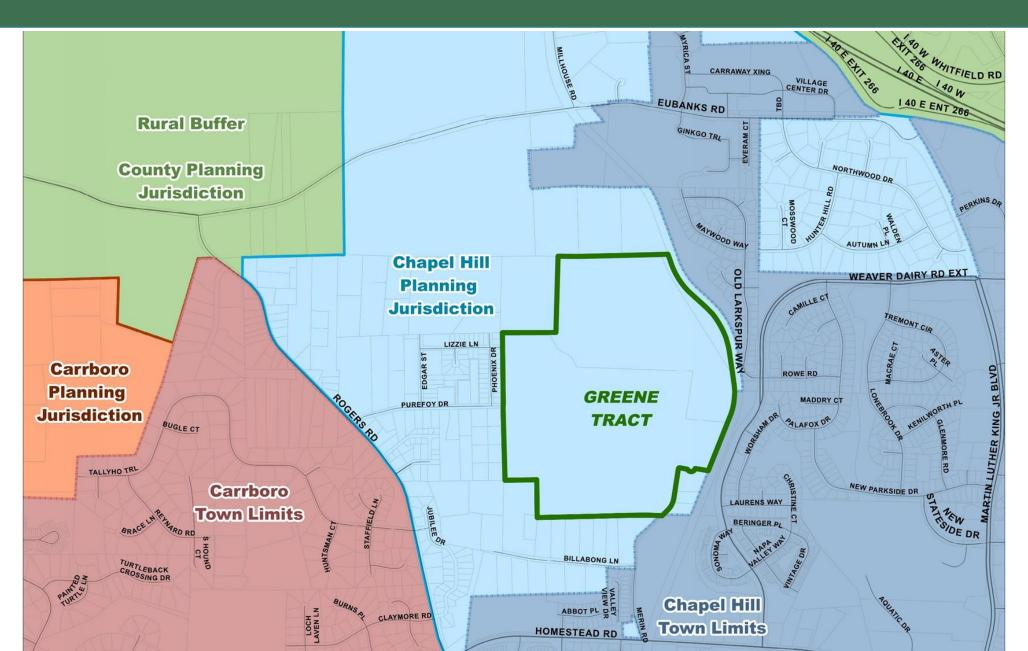


Greene Tract

Environmental Assessment and Memorandum of Understanding

Location



U D T

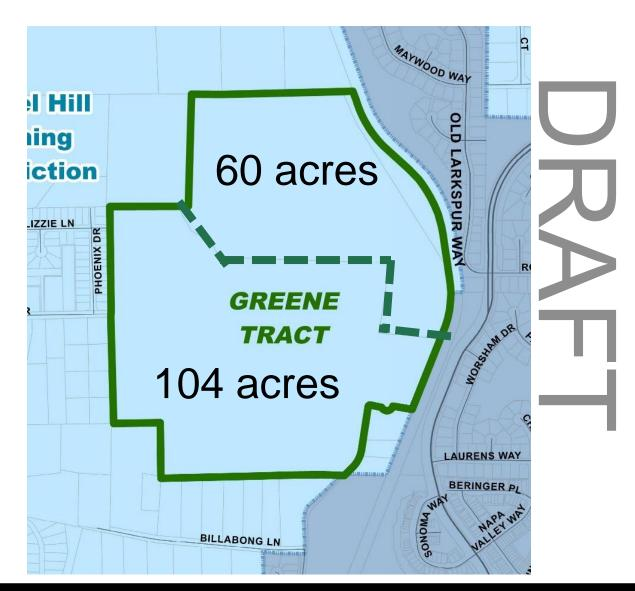
History

| 1972 | Landfill opens on Eubanks Road | |
|---------|--|---|
| 1984 | Greene Tract purchased | |
| 2000 | Water lines installed | |
| 2002 | Greene Tract Resolution adopted | |
| 2008 | Chapel Hill Transit extended route to Rogers Road | |
| 2012-13 | Historic Rogers Road Neighborhood Task Force created | |
| 2013 | Landfill officially closes | - |
| 2014 | Community Center opens | |
| 2016 | Mapping our Community's Future report published | |
| 2017 | Rogers Road sewer work begins | |

Ownership

60 acres County-owned + 104 acres jointly-owned

= 164 acres total



Environmental Assessment

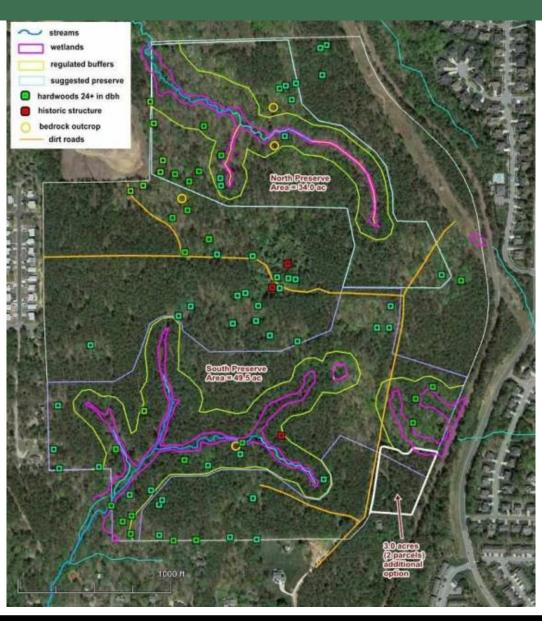
Elements

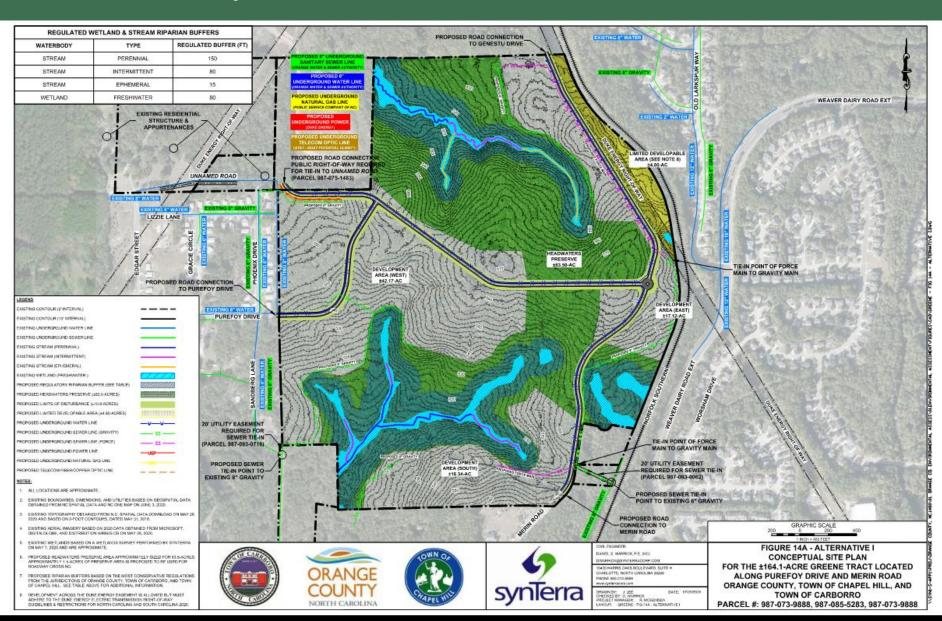
- 1. Analysis on Existing Environmental Conditions
 - Geology and Geography
 - Land Use
 - Soils
 - Streams, Wetlands, and Water Resources
 - Aquatic Wildlife Communities
 - Terrestrial Vegetation Communities
 - Wildlife and Protected Species
 - Public Lands and Open Space
 - Cultural and Historical Resources
- 2. Suitability Analysis for Development
 - Summarizes the four preservation and development alternatives
- 3. Land Use Alternatives



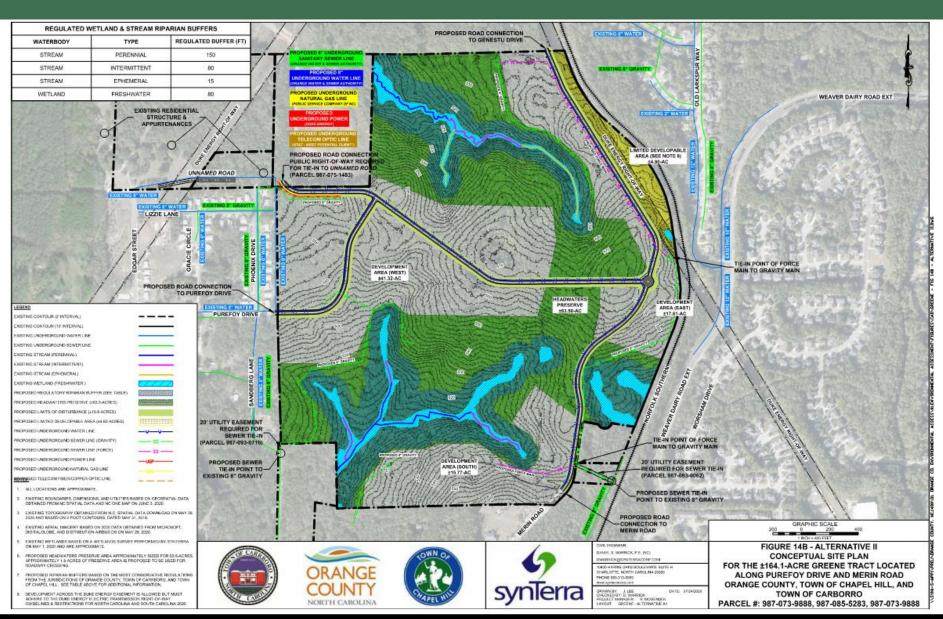
し ア 下

Environmental Assessment





フ 刀 ヿ ヿ



ロ 刀 円 円



ロ 刀 円 円



フ ア T H

Memorandum of Understanding

- 1. Term and Termination
- 2. Responsibilities of the Parties
- 3. Public Participation and Decision-Making
 - Public Engagement
 - Affordable and Mixed Income Housing and other uses
 - School Site with Public Recreation
 - Joint Preserve
 - Connectivity
 - Recombination
 - Development Agreement
- 4. Final Determination
- 5. Disputes
- 6. Division or Sale
- 7. Notice

Next Steps

- 1. Consideration of MOU April 7 meeting
- 2. Develop Public Engagement Plan
- 3. Recombination of Headwaters Preserve

