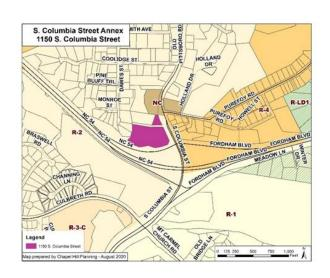


1150 S. Columbia Street – Columbia Street Annex Conditional Zoning



Town Council

March 24, 2021

1150 S. Columbia Street and Monroe Right of Way Closure

Consider:

- Adopting Resolution A, Resolution of Consistency
- Enacting Revised Ordinance A, approving the development
- Adopting the Resolution of Right of Way Closure, closing a portion of the Monroe Street right-of-way

1150 S. Columbia Street– Conditional Zoning Process

Town
Evaluation of
Application
According to
Standards



Report
Presented to
Advisory
Boards and
Commissions



Continue + Close
Public Hearing:
Report and
Recommendation
Presented to
Town Council





Stormwater/Resource Conservation District-

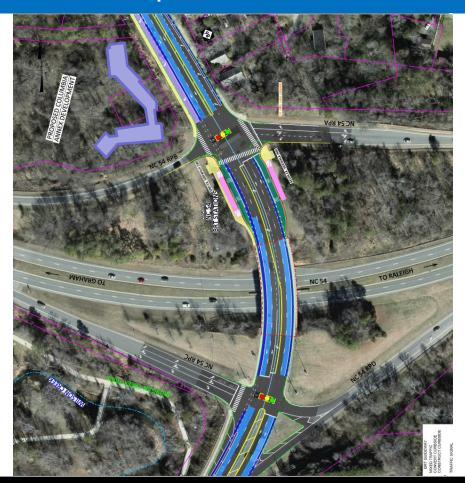
- <u>Condition</u>: A stream restoration engineer will analyze the current condition of the stream and enumerate enhancements and repairs needed to create a stable and healthy stream
- <u>Condition:</u> Developer shall hire a biologist to prepare a wildlife habitat enhancement recommendation and implement those recommendations
- <u>Condition:</u> Developer shall remove non-native invasive plant species within the stream buffer
- <u>Condition:</u> HOA will be responsible for the ongoing maintenance of the stream
- <u>Condition:</u> A preservation easement will be established for the wooded area west of the stream

Table Summarizing RCD Zone Disturbed and Impervious Areas

RCD Zone	Total Area	Proposed Disturbance	Maximum Disturbance by Code (LUMO)	Proposed Impervious	Maximum Impervious by Code (LUMO)
Streamside	35,935 sf	2,210 sf 6.15%	7,187 sf 20%	0	3,594 sf 10%
Managed	38,618 sf	23,100 sf 59.8%	15,447 sf 40%	5,380 sf 13.9%	7,724 sf 20%
Upland	34,668 sf	18,300 sf 52.8%	13,867 sf 40%	13,650 sf 39.4%	6,934 sf 20%

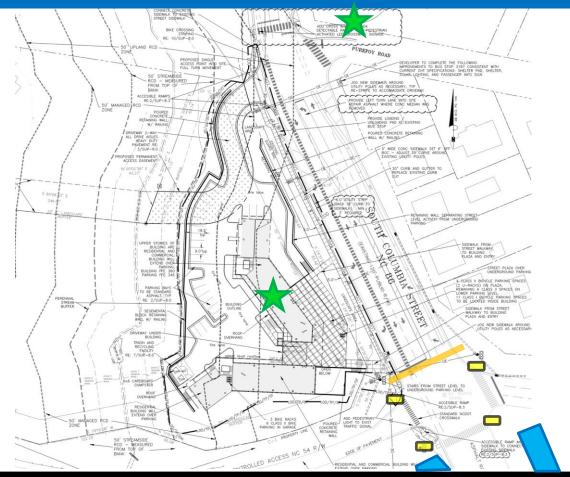
D R A F

1150 S. Columbia Street – Updates Since 11.18.2020



Traffic Updates -

- Updated Trip Generation has been calculated
 - Fewer Trips than the 2014 TIA
- Accident data provided -
 - Few left turn accidents from Purefoy Rd
- <u>Condition</u>: Street lighting improvements will be included along Columbia Street as approved by NCDOT
- <u>Condition:</u> Payment in lieu will be provided for addition of crosswalks and signal upgrades at S. Columbia and NC-54



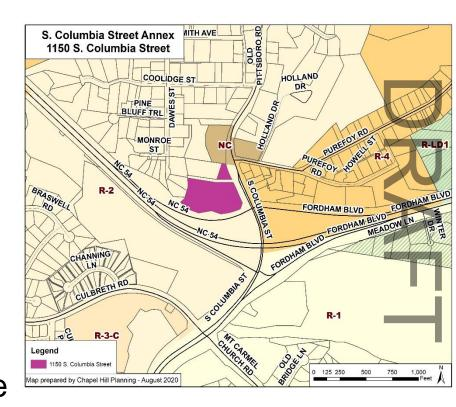
Trip Generation for Columbia
Street Annex project and
Merritt's store
Pedestrian Improvements
including crosswalk and signal

Preliminary BRT Stations subject to change

upgrades

1150 S. Columbia Street- Project Summary

- 4 acre site
- Conditional Zoning
 - Currently R-2
 - Proposing MU-V-CZD
- Construct
 - 57,000 sq ft of residential
 - 4,000 sq ft of commercial
 - Max of 52 Units (8 affordable)
 - 6 stories set into steep slope
 - Close Monroe Street ROW

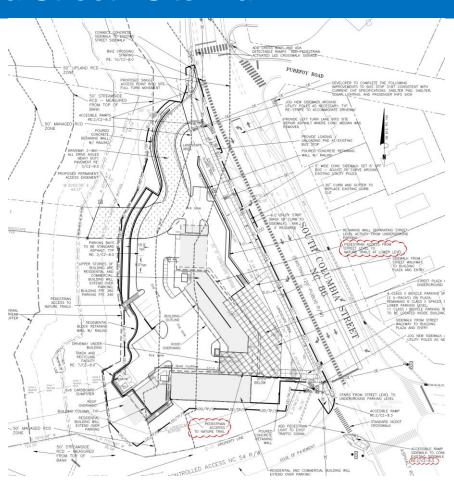


1150 S. Columbia Street – Existing Conditions



U R A F H

1150 S. Columbia Street-Site Plan



D R F H

1150 S. Columbia Street- Proposed Conditions and Modifications

The applicant is requesting the following modifications to regulations:

- Steep slope disturbance regulations
- Encroachment into the Resource Conservation District
- Reduced landscaping standards
- MU-V land use percentage standards



1150 S. Columbia Street– Recommendations

Boards/Commissions	Recommendation	Conditions/Comments	
Community Design Commission	Approval as presented	None	
Transportation and Connectivity Board	Denial with conditions	Suggested decreased parking, TNC spaces, crosswalk considerations, coordination with NSBRT, TIA, improved crosswalk lighting.	
Housing Advisory Board	Approval with conditions	Requested the applicant reach out to Community Home Trust (CHT response in packet)	
Environmental Stewardship	Approval with conditions	Considerations for rooftop solar, EV stations, traffic studies	
Planning Commission	Approval with conditions	Submitted revised letter of support. Suggested traffic considerations and increased bicycle parking	

1150 S. Columbia Street-Recommendation

Consider:

- Adopting Resolution A, Resolution of Consistency
- Enacting Revised Ordinance A, approving the development
- Adopting the Resolution of Right of Way Closure, closing a portion of the Monroe Street right-of-way



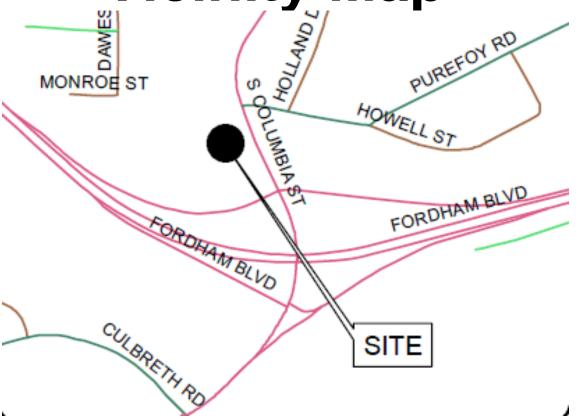
Right-Of-Way Closure -Unpaved and Unmaintained Portion of Monroe Street

DRAFT

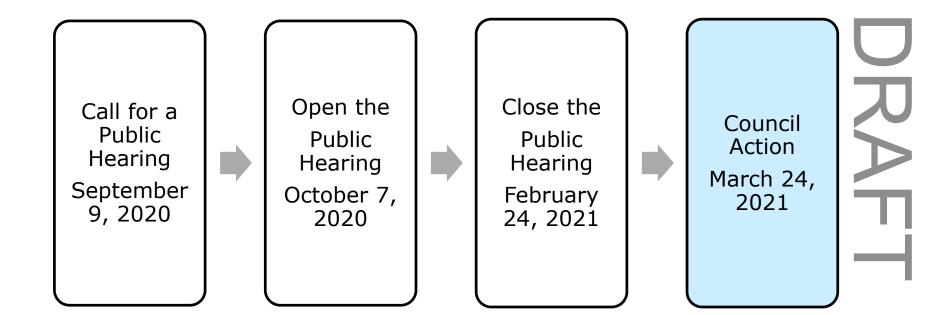
Chris Roberts, Manager of Engineering & Infrastructure

DRAFT

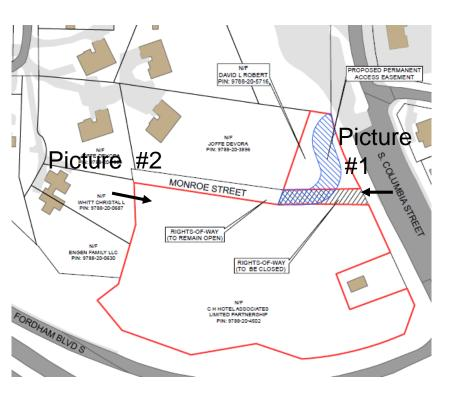
Vicinity Map



Where is this in the process?



Overview





View South on South Columbia Street

Note the driveway curb-cut and the start of the un-used Monroe Street ROW



Monroe Street ROW Opposite End

Note the white sign of surveyed end of Monroe Street ROW

U Z D T