

Mobility Plan 2020 Complete Streets Update

Town Council

October 28, 2020

Recommendation

That the Council approve:

 Resolution - Adopting Updates to the Mobility and Connectivity Plan

Mobility and Connectivity Plan

- Adopted on October 25, 2017
- Long-term plan
- Helps guide and leverage bike-ped facilities
- Increase alternative commute modshare

TOWN OF CHAPEL HILL MOBILITY AND CONNECTIVITY PLAN



NCDOT Complete Streets Policy Update

"Ensure pedestrian, bicycle, transit, and evolving transportation technology options"

In Plan	 NCDOT pays full cost 		
Not in Plan, but Need Identified	• Cost Share*		
Betterment	 Local pays full cost 		

*Exception - NCDOT pays full cost for on-road bicycle facility

Complete Streets

- Interdisciplinary approach
- design and support
- Safety, access, mobility
- All modes

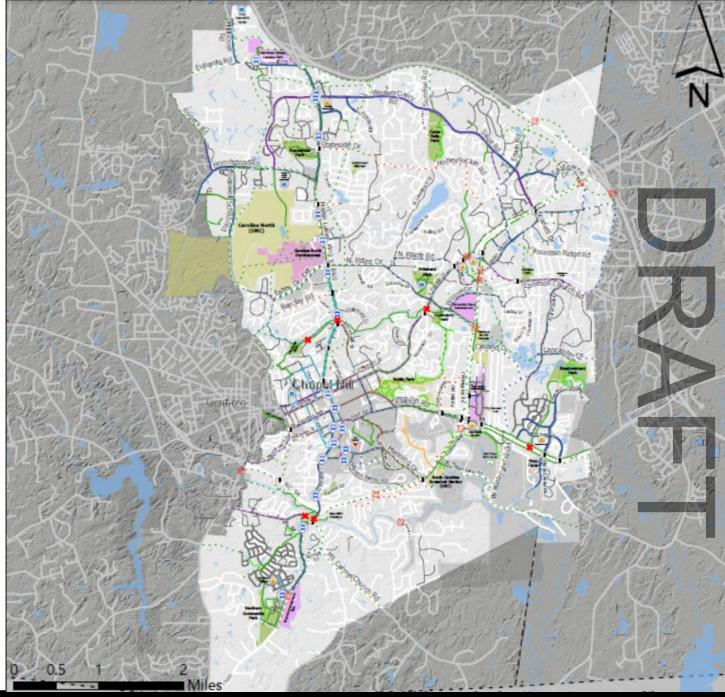


Proposed Enhancement Examples

NCDOT Streets	<u>From</u>	<u>To</u>	<u>Proposed Facilities from 2017</u> <u>Mobility Plan</u>	<u>Proposed</u> <u>Enhancements</u>
Culbreth Road	Rossburn Way/Covenant Place	US 15-501 South	Bicycle Lanes	Protected Bicycle Lanes
Ephesus Church Road	US 15-501	Pope Rd.	Bicycle Lanes	Protected Bicycle Lanes
	US 15-501	Dobbins Dr.	None	Bicycle Lanes, Sidewalks (both sides)
Erwin Road	Covington Dr.	I-40	Bicycle Lanes, Sidewalks (west side)	Multi-use Path (both sides)
S. Estes Drive	E. Franklin St.	Fordham Blvd.	Bicycle Lanes	Bicycle Lanes, Multi- use Path (north side)
Fubanka Dood	Chapel Hill Transit Park- and-Ride Entrance	Millhouse Rd	Bicycle Lanes	Bicycle Lanes, Sidewalks (both sides)
Eubanks Road	Millhouse Rd.	Chapel Hill Border	Bicycle Lanes	Multi-use Path (north side)

Proposed Facilities

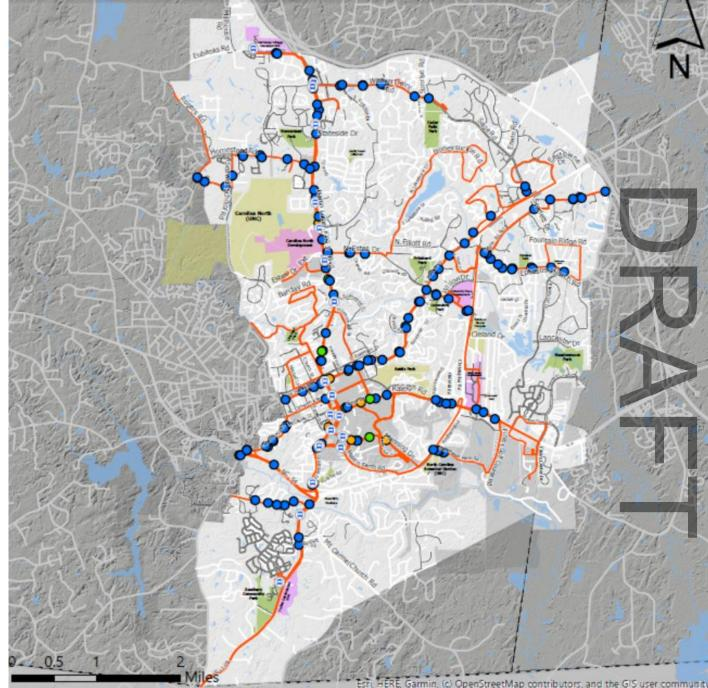
Town park	UNC car	mpus Major development	Other park
Future BRT	Crosswalk improvement	Existing underpass	Proposed underpass/overpass
	EXISTIN	NG PR	OPOSED
		Bike Lane	
BICYCLE	_	Buffered/Protected Bike Lane	
		Sharrows	
		Signed Bike Route	
		On-Street Greenway Connector	
		Cycle Track	
		Bike Climbing Lane	
		Multi-Use Path/Greenway	
MULTI-USE		Unpaved Greenway	
		ADA Trail	
PEDESTRIAN		Sidewalk	



Chapel Hill Transit Bus Stop Enhancements

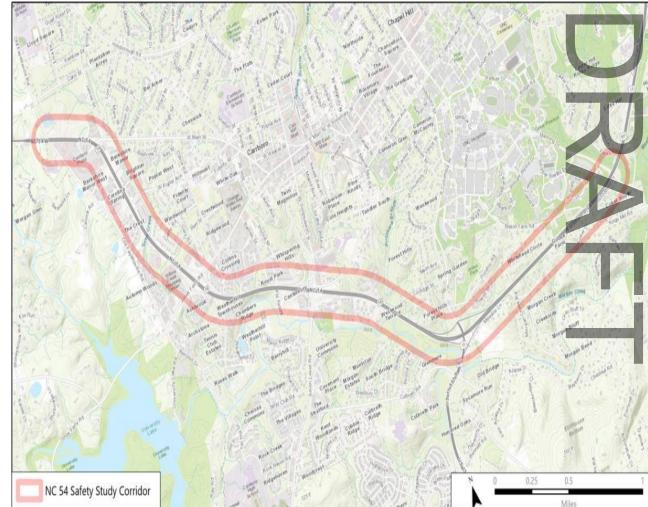
Bus Stop Enhancements

- 4'x6' Landing Pad
- 6'x10' Shelter Pad
- 8'x12' Shelter Pad
- NS BRT Stations
- Transit Routes
- Chapel Hill Jurisdictional Limits



NC 54 Bicycle and Pedestrian Safety Plan

- 2019 Corridor Study
- NCDOT, Chapel Hill, Carrboro, UNC
- Recommends intersection and crossing improvements
- Access to transit stops



Process



Public Meeting & Virtual Office Hours 9/29/2020 – 10/1/2020

Planning Commission October 6, 2020 Town Council October 28, 2020

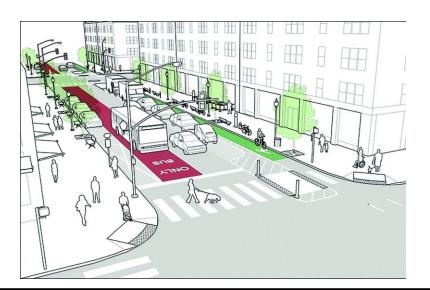
Recommendation

That the Council approve:

 Resolution - Adopting Updates to the Mobility and Connectivity Plan

Questions?





TOWN OF CHAPEL HILL MOBILITY AND CONNECTIVITY PLAN



