

Mobility Plan 2020 Complete Streets Update:

What's New?


Planning Commission

October 6, 2020

Mobility and Connectivity Plan

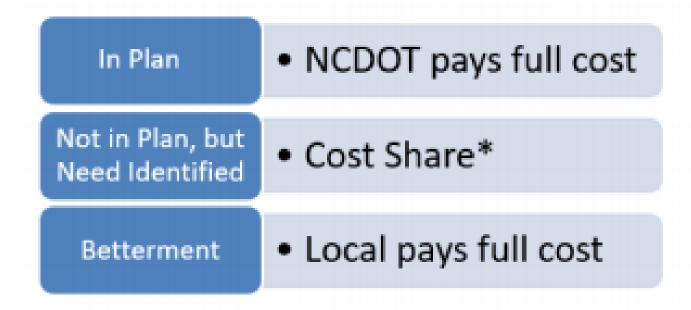
- Adopted on October 25, 2017
- Long-term plan
- Helps guide and leverage bike-ped facilities
- Increase alternative commute modshare





NCDOT Complete Streets Policy Update

"Ensure pedestrian, bicycle, transit, and evolving transportation technology options"



^{*}Exception - NCDOT pays full cost for on-road bicycle facility

Complete Streets

- Interdisciplinary approach
- design and support
- Safety, access, mobility
- All modes



Proposed Enhancement Examples

NCDOT Streets	<u>From</u>	<u>To</u>	Proposed Facilities from 2017	Proposed
			Mobility Plan	Enhancements
Culbreth Road	Rossburn	US 15-501	Bicycle Lanes	Protected Bicycle Lanes
	Way/Covenant	South		
	Place			
Ephesus Church	US 15-501	Pope Rd.	Bicycle Lanes	Protected Bicycle Lanes
Road				
Erwin Road	US 15-501	Dobbins Dr.	None	Bicycle Lanes,
				Sidewalks (both sides)
	Covington Dr.	I-40	Bicycle Lanes, Sidewalks (west	12' Multi-use Path (both
			side)	sides)
Eubanks Road	Chapel Hill	Millhouse Rd	Bicycle Lanes	Bicycle Lanes,
	Transit Park-			Sidewalks (both sides)
	and-Ride			
	Entrance			
	Millhouse Rd.	Chapel Hill	Bicycle Lanes	12' Multi-use Path
	**	Border		(north side)

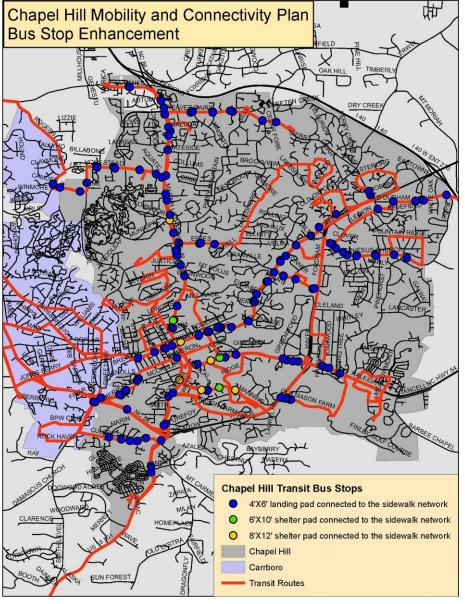
Story Map



Chapel Hill Transit Stop Enhancements

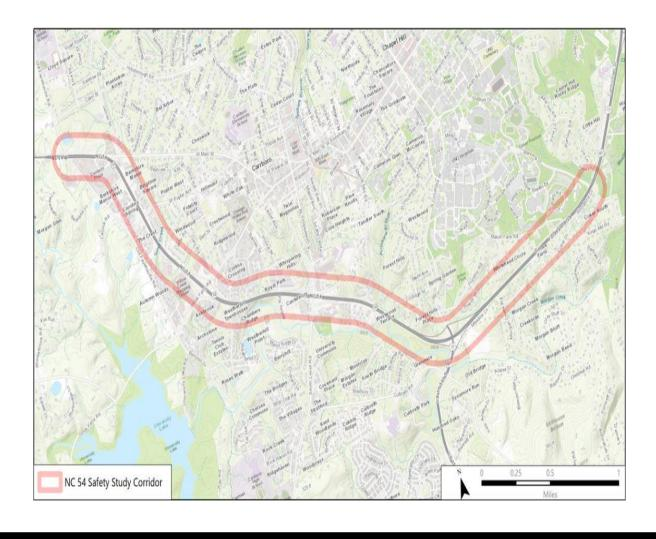
Chapel Hill Mobility and Connectivity Plan

Chapel Hill Mobility and Connectivity Plan



NC 54 Bicycle and Pedestrian Safety Plan

- Corridor study that analyzed motorized & non-motorized usage along NC 54
- Develop framework & vision
- Use systems-based approach



Process



Questions?







