
Town Council

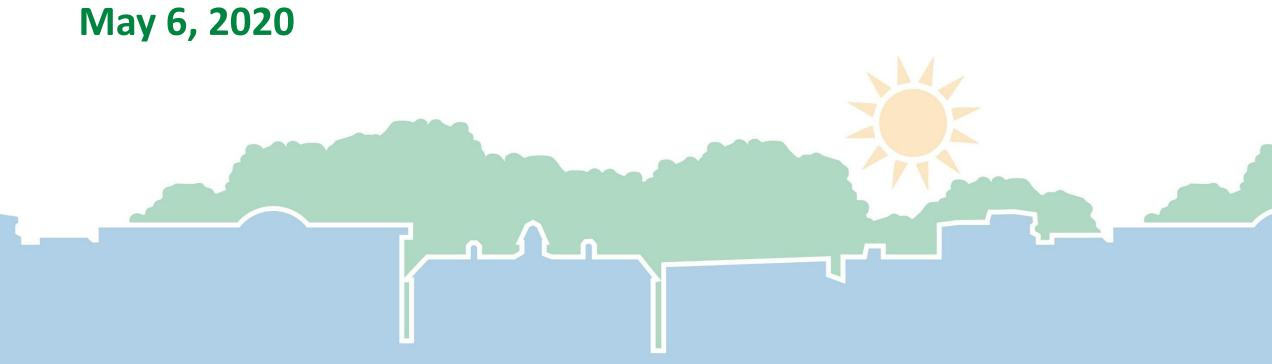
Update to Council on the Complete FLUM



CHAPEL HILL

ChartingOurFuture.info

A Land Use Initiative



Staff Recommendation:

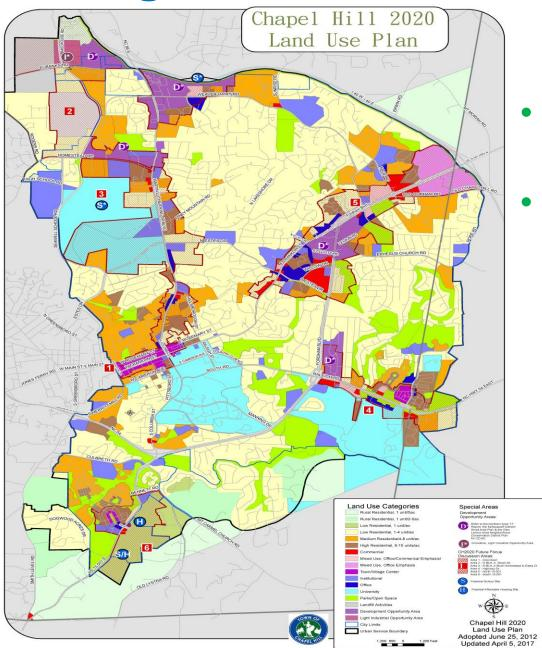
Informational Update to Council on the Complete FLUM & Revised Engagement Plans



Components of the Future Land Use Map

- Explanation of the Future Land Use Map & Its Components
- Guiding Statements
- Town-wide Future Land Use Map
- Map Book
 - Resiliency Assessment Maps (Flooding & Extreme Heat)
 - Long Term Network Facilities Map (Chapel Hill Mobility & Connectivity Plan)
- Individual Focus Area Maps with Focus Area Principles

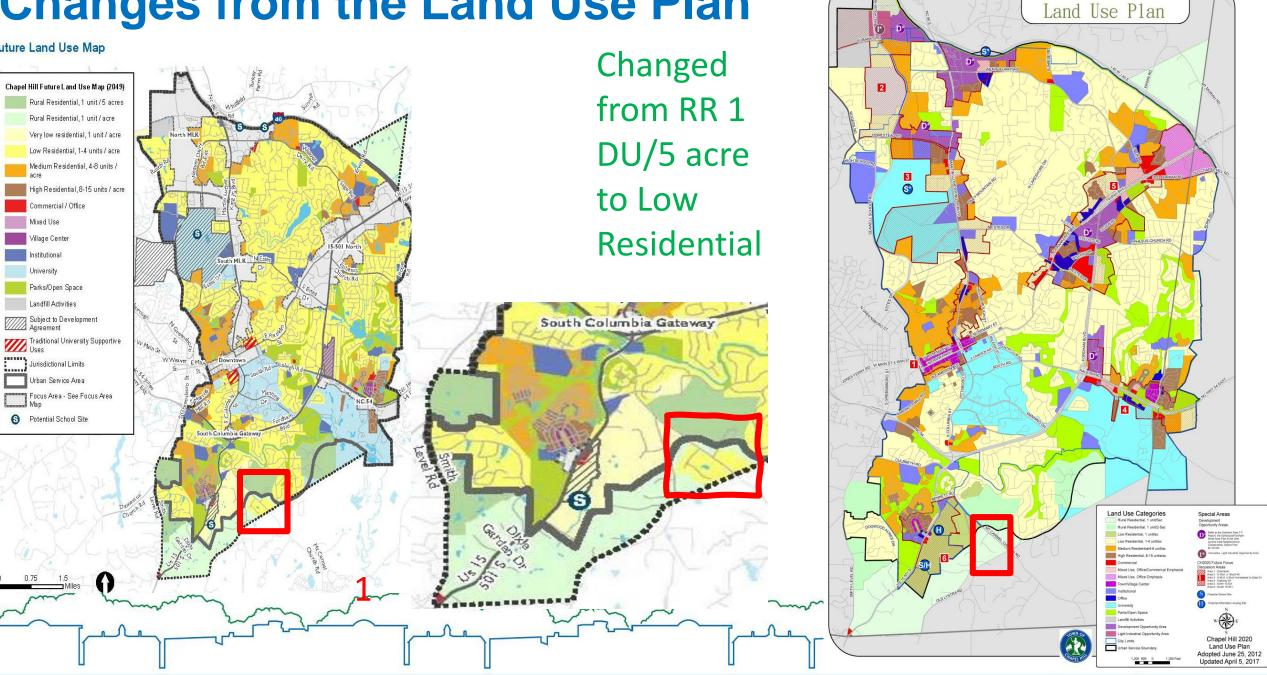






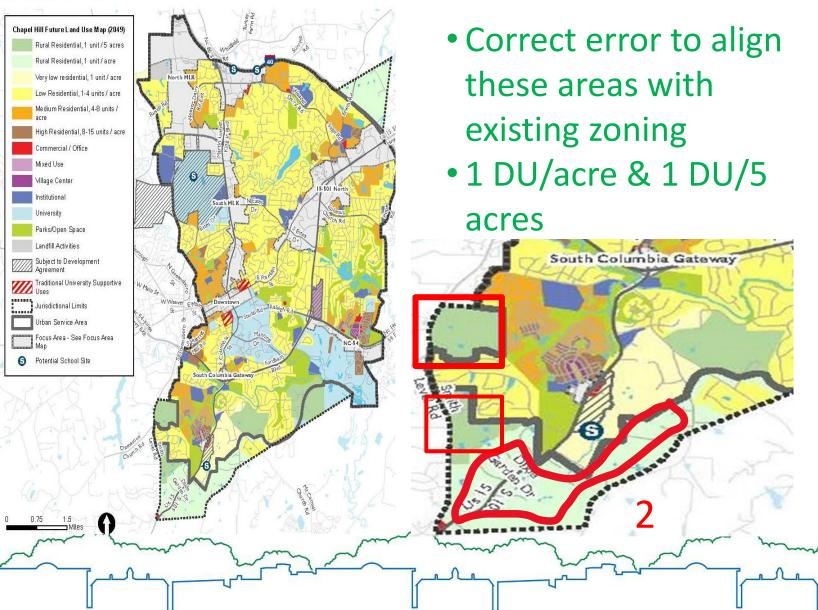
- Definitions for Land Use Categories with photos
- Changes to Land Use Plan from CH 2020
 - Eliminated & combined some Land Use Categories
 - Corrected inconsistencies with the Zoning Atlas
 - Replaced Rural Residential 1 unit/2-5 acres with Rural Residential 1 unit/acre
 - Corrected errors on the Land Use Plan

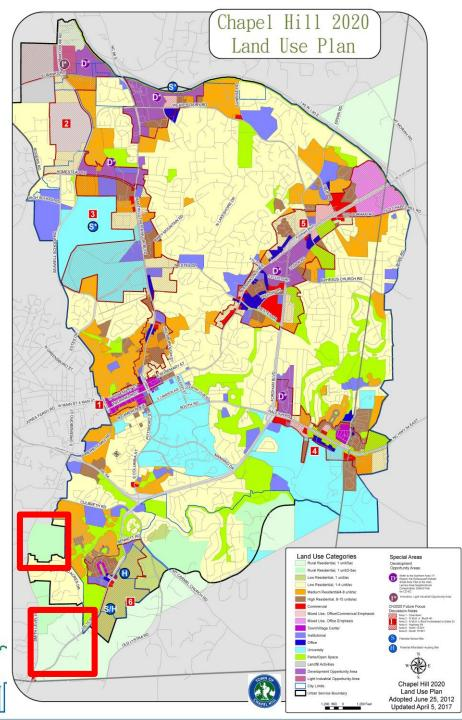
Future Land Use Map



Chapel Hill 2020

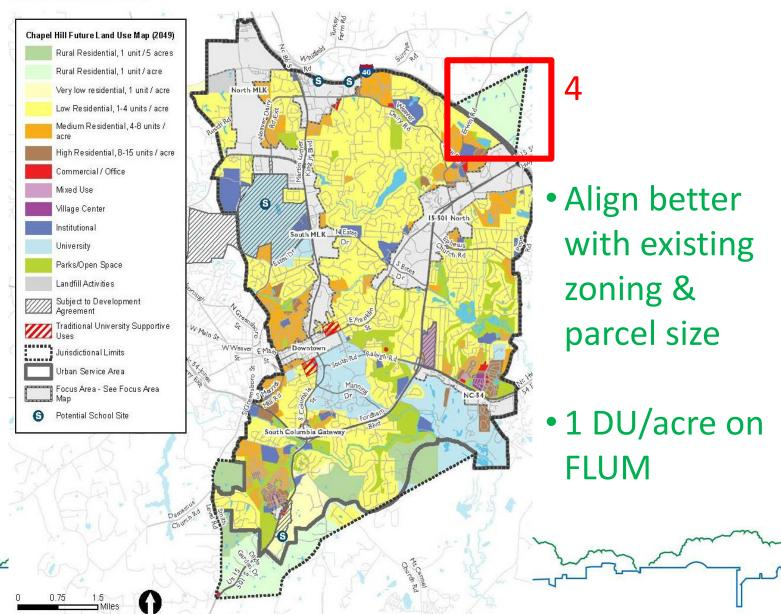
Future Land Use Map

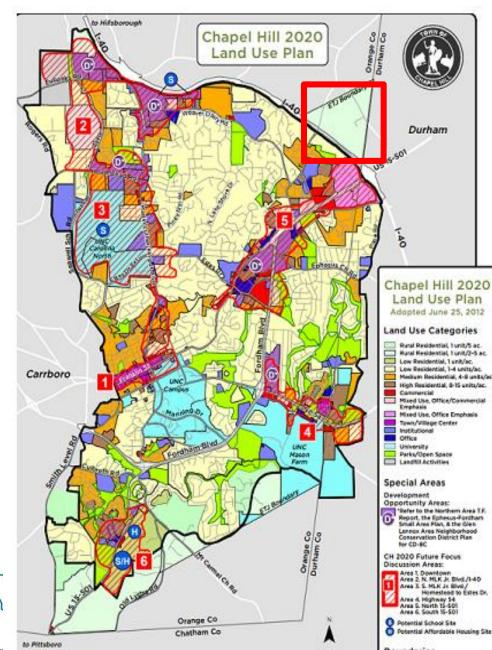




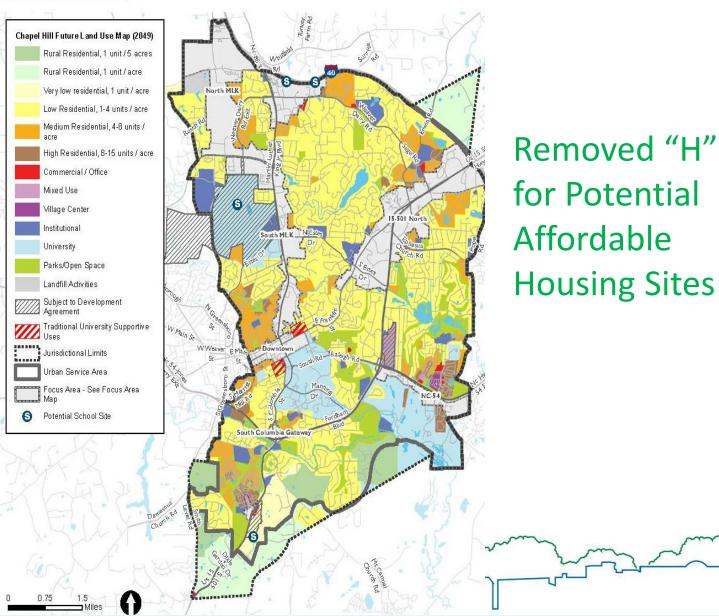


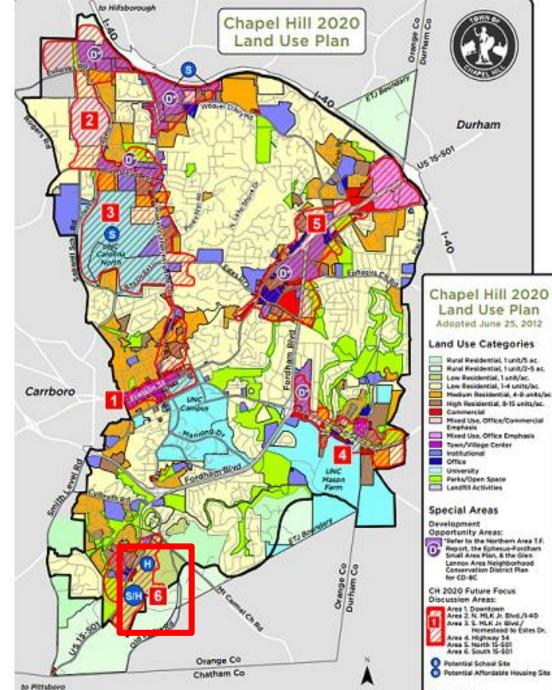






Future Land Use Map






Revised Engagement



Council Engagement

- Individual electronic review of Future Land Use Map
- Online presentations regarding the Precedent Images, urban design, & the proposed changes to the Land Use Plan
- Council's individual comments placed on Project website




Revised Engagement



Board & Commission Electronic Review of Future Land Use Map

Community Input via Online Platform (Konveio)





Adoption prior to Council's summer break in the schedule of meetings, if possible. If not, fall of 2020

CHAPEL HILL

ChartingOurFuture.info

Use Initiative

Issue RFP for LUMO Rewrite

Staff Recommendation:

Informational Update to Council on the Complete FLUM & Revised Engagement Plans

