
## Town Council

**Update to Council on the Complete FLUM CHAPEL HII** ChartingOurFuture.info A Land Use Initiative **April 29, 2020** 

### **Staff Recommendation:**

Informational Update to Council on the Complete FLUM & Revised Engagement Plans

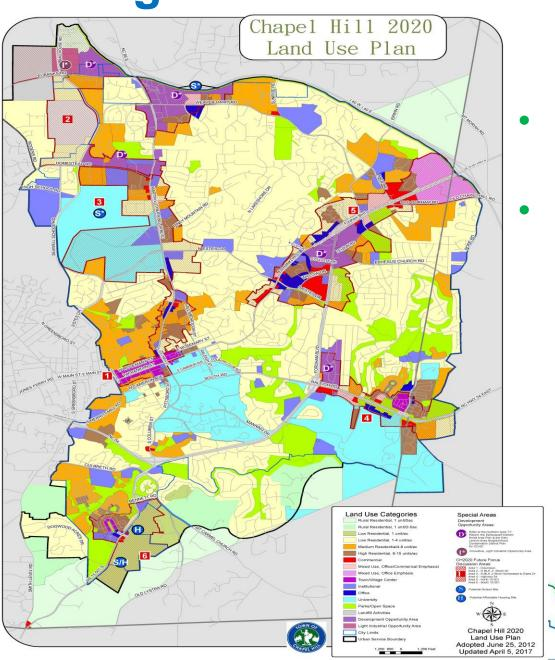




# Components of the Future Land Use Map

- Explanation of the Future Land Use Map & Its Components
- Guiding Statements
- Town-wide Future Land Use Map
- Map Book
  - Resiliency Assessment Maps (Flooding & Extreme Heat)
  - Long Term Network Facilities Map (Chapel Hill Mobility & Connectivity Plan)
- Individual Focus Area Maps with Focus Area Principles

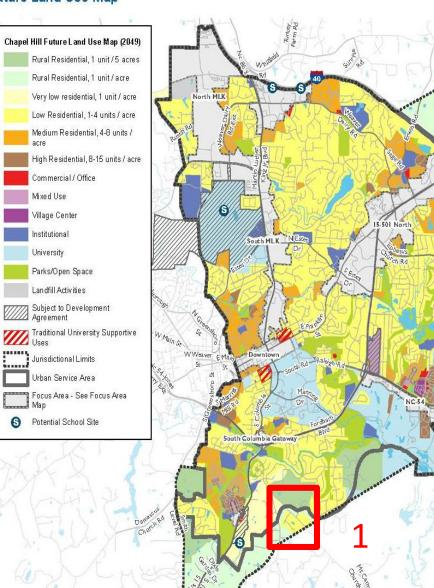




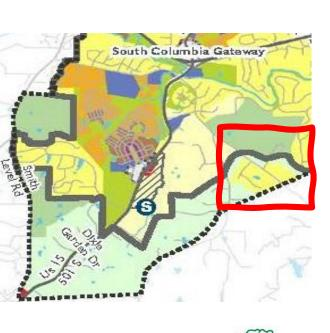
CHAPEL HILL
ChartingOurFuture.info
A Land Use Initiative

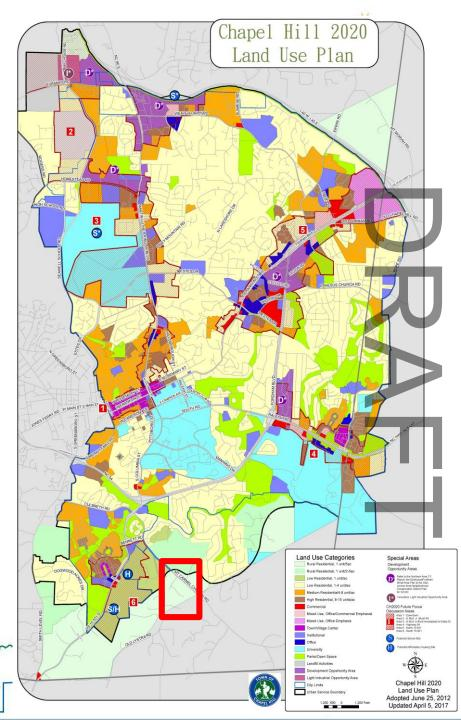
- Definitions for Land Use Categories with photos
- Changes to Land Use Plan from CH 2020
  - Eliminated & combined some Land Use
     Categories
  - Corrected inconsistencies with the Zoning Atlas
  - Replaced Rural Residential 1 unit/2-5 acres with Rural Residential 1 unit/acre
  - Corrected errors on the Land Use Plan



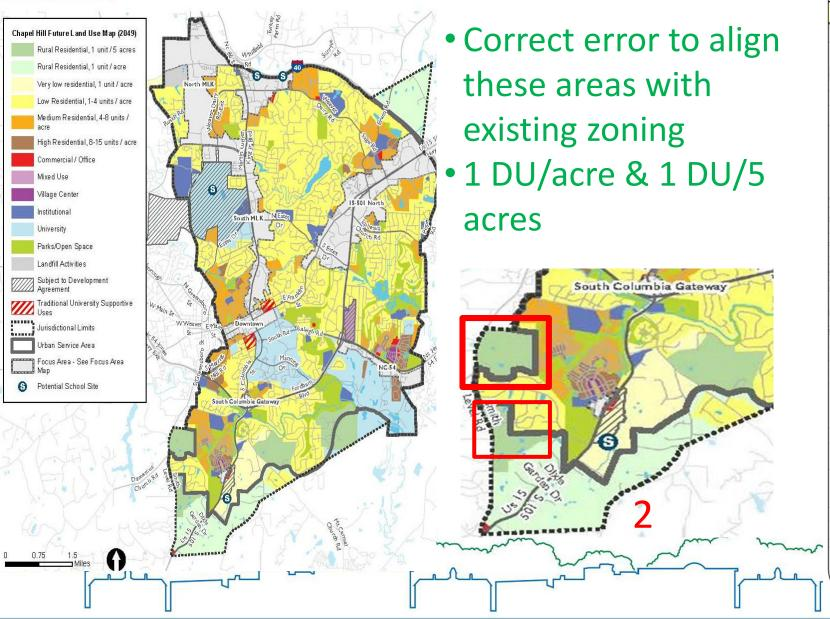


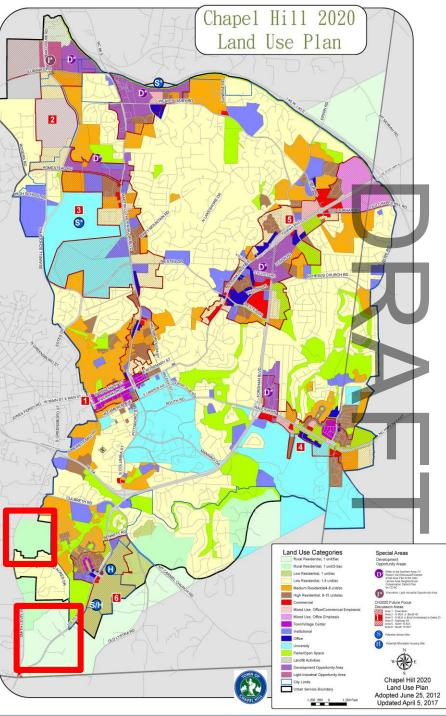
Changed from RR 1 DU/5 acre to Low Residential



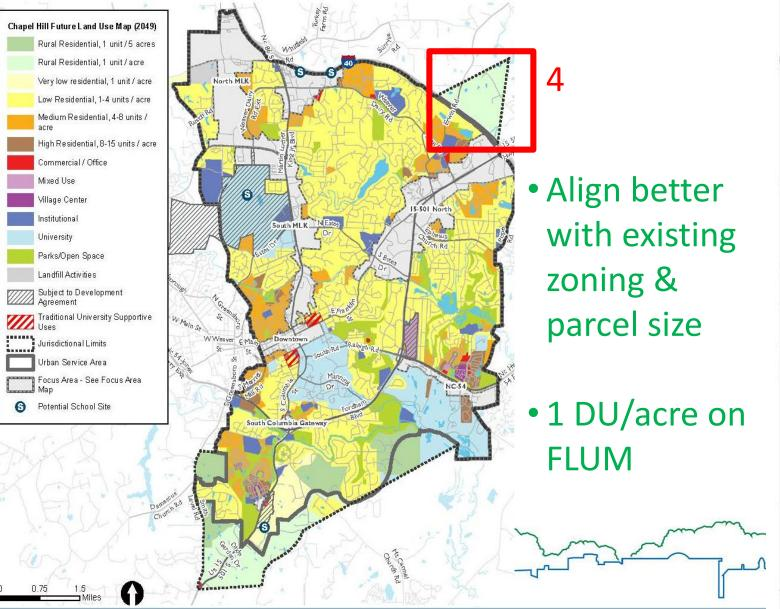


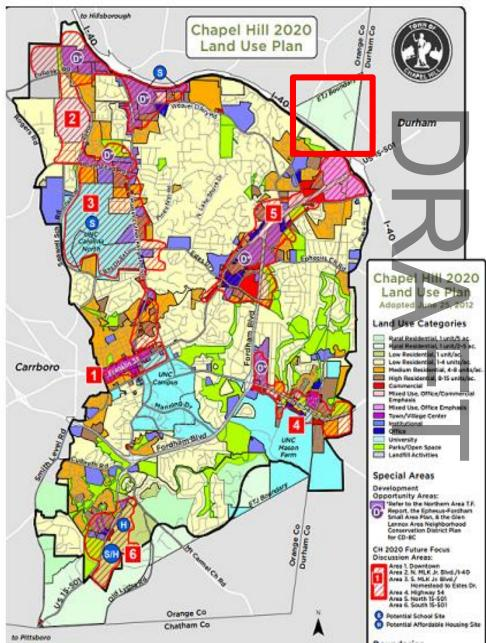
### Future Land Use Map



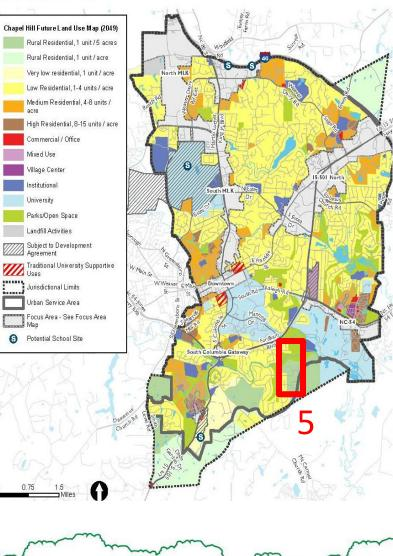


### **Future Land Use Map**

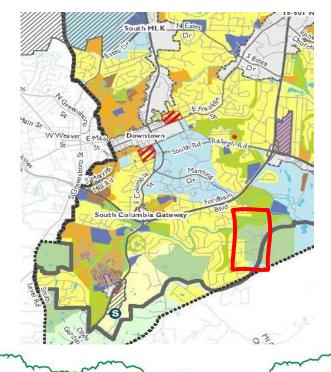




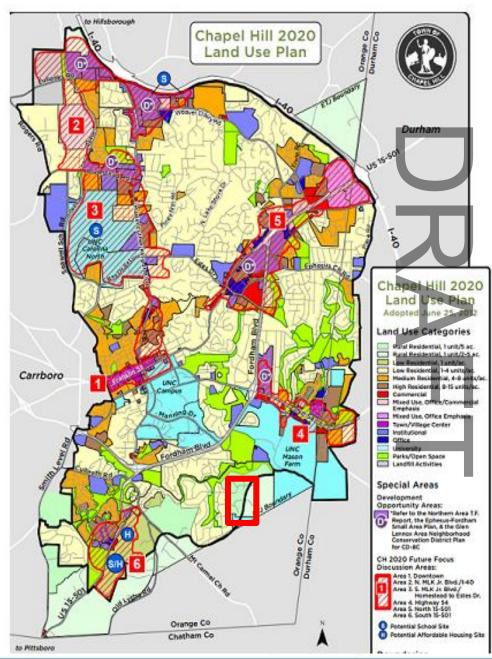




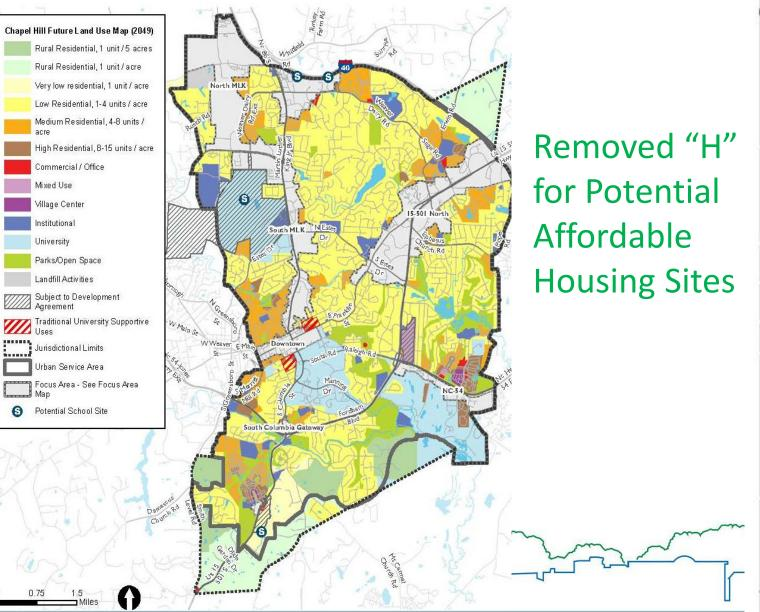
- Align with existing zoning
- 1 DU/5 acres on **FLUM**

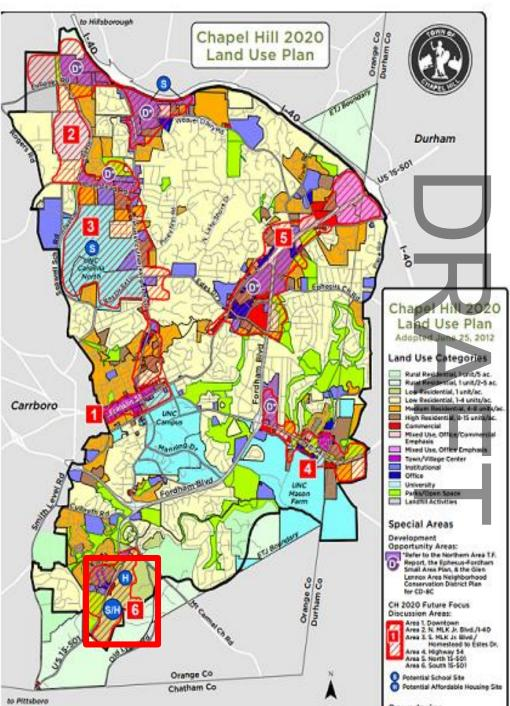






### Future Land Use Map





# Revised Engagement



- Council Electronic Review of Complete Future Land Use Map
- ❖ Board & Commission Electronic Review of Future Land Use Map
- Community Input via Online Platform (Konveio)







## **Next Steps for Charting Our Future**

❖ Adoption prior to Council's summer break in the schedule of meetings

**❖** Issue RFP for LUMO Rewrite



### **Staff Recommendation:**

Informational Update to Council on the Complete FLUM & Revised Engagement Plans

