Town Council Feedback on Draft Focus Area Maps

CHAPEL HIL

ChartingOurFuture.info

A Land Use Initiative

March 4, 2020

Staff Recommendation:

That the Council provide feedback on the Draft Focus Area Maps

CHAPEL HIL

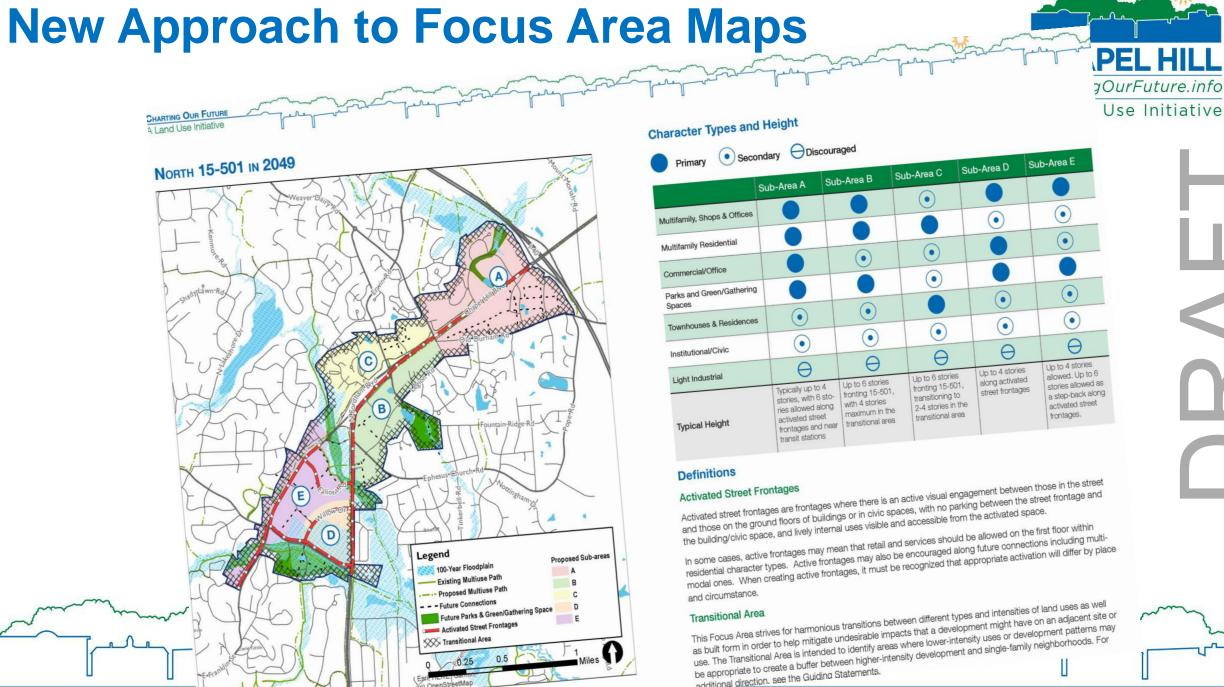
ChartingOurFuture.info

A Land Use Initiative

Components of the Future Land Use Map

- Explanation of the Future Land Use Map & Its Components
- Guiding Statements
- Map Book
 - Resiliency Assessment Maps (Flooding & Extreme Heat)
 - Long Term Network Facilities Map (Chapel Hill Mobility & Connectivity Plan)
 - Overall Future Land Use Map
- Individual Focus Area Maps with Focus Area Principles



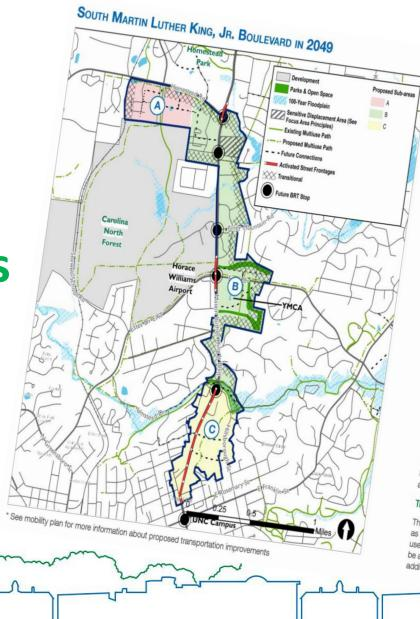


Features of Revised Focus Area Maps

Sub-Areas

• Character Types





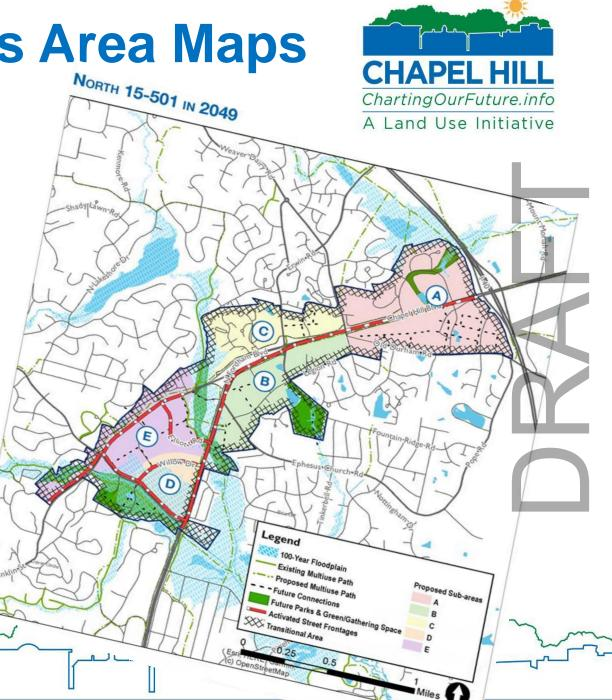


as our torm in order to nep magaze undesitable impacts that a development might have on an adjacent site of use. The Transitional Area is intended to identify areas where lower-intensity uses or development patterns may use. use, the national subset is interded to benuity areas where ower-interiory uses or beveryoned in patients inter be appropriate to create a buffer between higher-intensity development and single-family neighborhoods. For additional direction, see the Guiding Statements.

Features of Revised Focus Area Maps

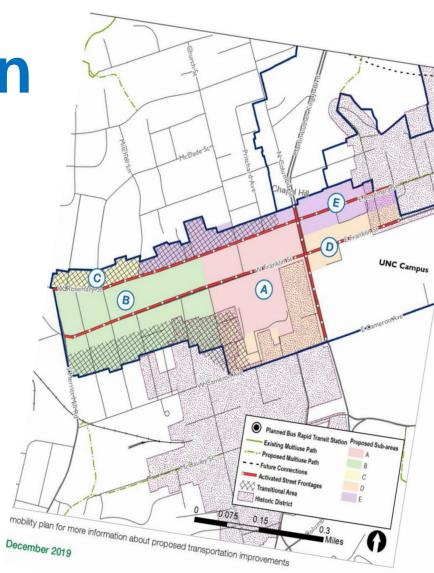
Transition Area

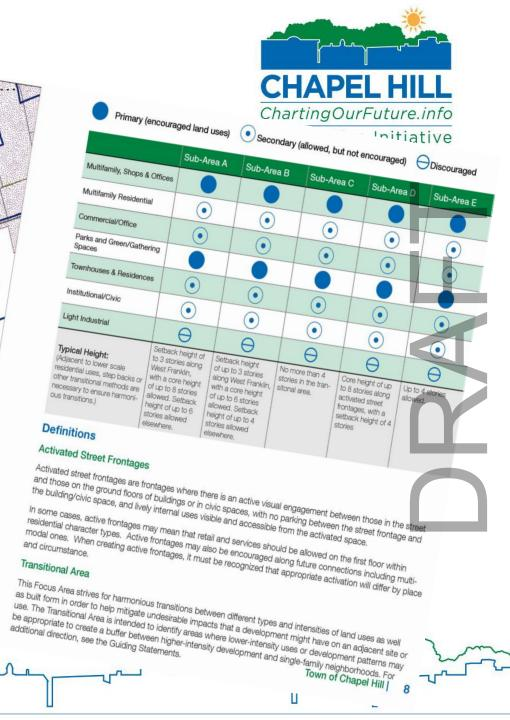
Activated Street Frontages



Downtown

- Sub-Areas
- Building Height
- Creation of the Public
 Realm





Next Steps



Council Consideration of Complete Future Land Use Map
Adoption Process

- Public Meeting
- Attendance at Boards & Commissions Meetings

Adoption at the end of June 2020



Staff Recommendation:

That the Council provide feedback on the Draft Focus Area Maps

