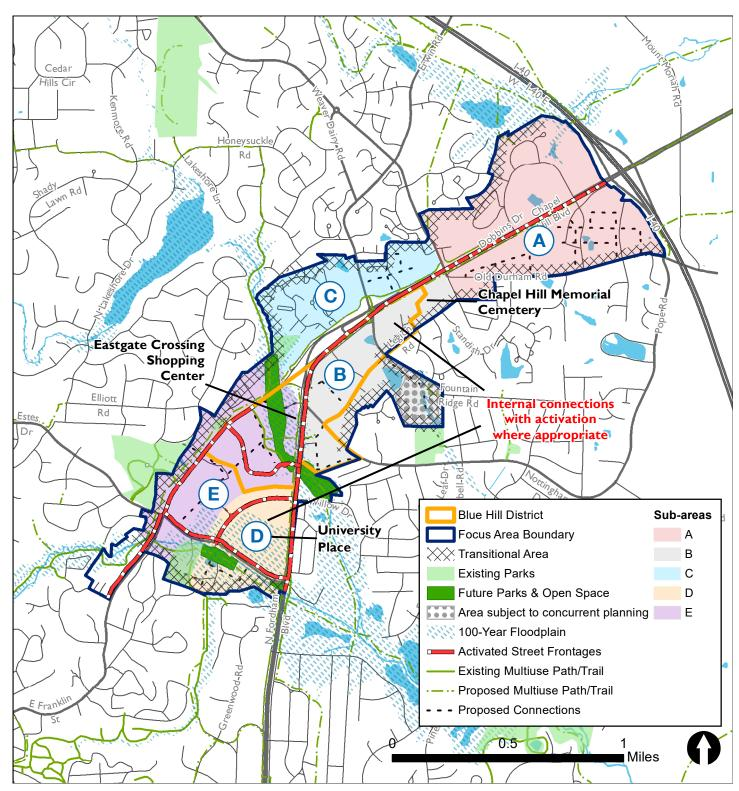
These draft maps contain some minor formatting errors that will be corrected prior to Council consideration at the end of March

North 15-501 in 2049



^{*} See Mobility Plan for more information about proposed multi-modal improvements

Character Types and Height

	Primary (predominate land uses)	Secondary (allowed, but not predominate)	Discouraged
--	---------------------------------	--	-------------

	Sub-Area A	Sub-Area B	Sub-Area C	Sub-Area D	Sub-Area E
Multifamily, Shops & Offices			•		
Multifamily Residential		•		•	•
Commercial/Office			•		•
Parks and Green/Gathering Spaces			•		
Townhouses & Residences	•	•		•	•
Institutional/Civic	•	•	•	•	•
Typical Height	4 stories	6 stories	4 stories	4 stories	4 stories
Transitional Area Height	Up to 4 stories				
Activated Street Frontage	6 stories				

Definitions

Activated Street Frontages

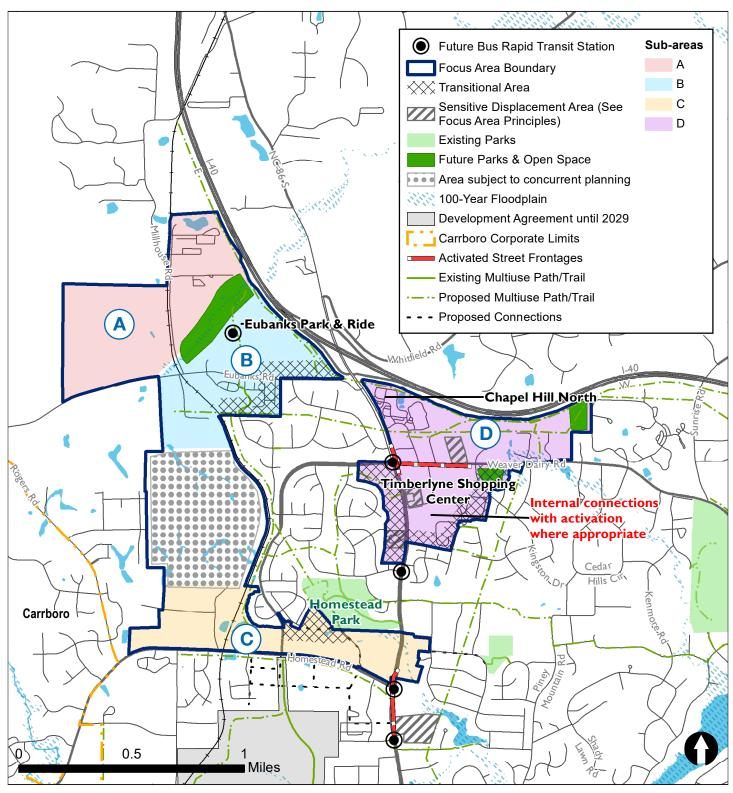
Activated street frontages are frontages where there is an active visual engagement between those in the street and those on the ground floors of buildings or in civic spaces, with no off-street parking between the street frontage and the building/civic space, and lively internal uses visible and accessible from the activated space. In some cases, active street frontages may mean that retail and services should be allowed on the first floor within residential character types.

Active frontages may also be encouraged along future connections including multi-modal ones. When creating active frontages, it must be recognized that appropriate activation will differ by place and circumstance.

Transitional Area

This Focus Area strives for harmonious transitions between different types and intensities of land uses as well as built form in order to help mitigate undesirable impacts that a development might have on an adjacent site or use. The Transitional Area is intended to identify areas where lower-intensity uses or development patterns may be appropriate between higher-intensity development and single-family neighborhoods. For additional direction, see the Guiding Statements.

North Martin Luther King, Jr. Boulevard in 2049



^{*} See Mobility Plan for more information about proposed multi-modal improvements

Character Types and Height

	Primary (predominate land uses)	Secondary (allowed, but not predominate)	Discouraged
--	---------------------------------	--	-------------

	Sub-Area A	Sub-Area B	Sub-Area C	Sub-Area D
Multifamily, Shops & Offices	Θ		•	
Multifamily Residential	Θ			
Commercial/Office	Θ	•	Θ	
Parks and Green/Gathering Spaces	Θ		•	
Townhouses & Residences	Θ	•		•
Institutional/Civic			•	•
Light Industrial		•	Θ	Θ
Typical Height	4 stories	6 stories	4 stories	4 stories
Transitional Area Height	N/A	Up to 4 stories	2-4 stories	Up to 4 stories
Activated Street Frontage	N/A	N/A	6 stories	6 stories

Definitions

Activated Street Frontages

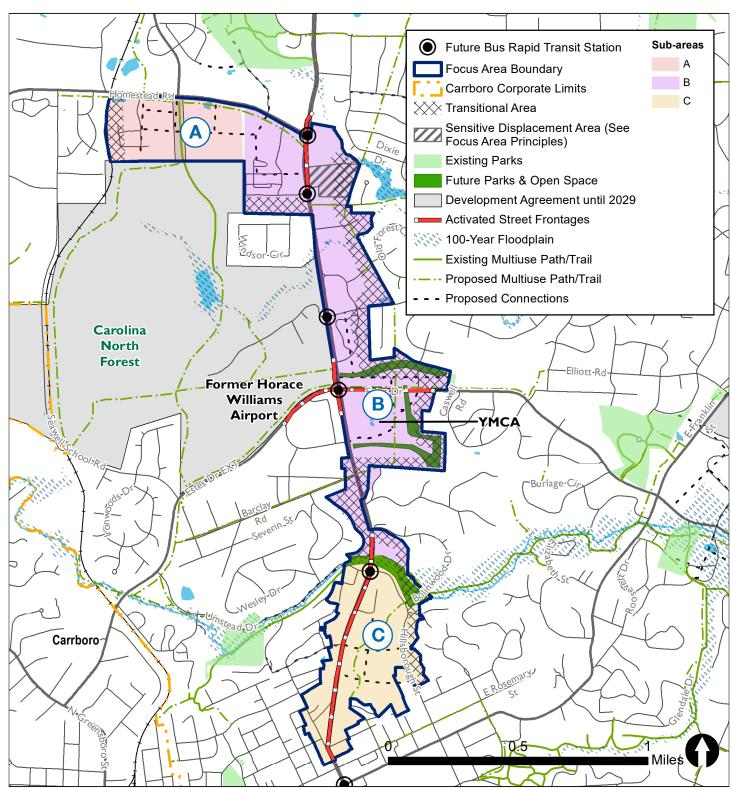
Activated street frontages are frontages where there is an active visual engagement between those in the street and those on the ground floors of buildings or in civic spaces, with no off-street parking between the street frontage and the building/civic space, and lively internal uses visible and accessible from the activated space. In some cases, active street frontages may mean that retail and services should be allowed on the first floor within residential character types.

Active frontages may also be encouraged along future connections including multi-modal ones. When creating active frontages, it must be recognized that appropriate activation will differ by place and circumstance.

Transitional Area

This Focus Area strives for harmonious transitions between different types and intensities of land uses as well as built form in order to help mitigate undesirable impacts that a development might have on an adjacent site or use. The Transitional Area is intended to identify areas where lower-intensity uses or development patterns may be appropriate between higher-intensity development and single-family neighborhoods. For additional direction, see the Guiding Statements.

South Martin Luther King, Jr. Boulevard in 2049



^{*} See Mobility Plan for more information about proposed multi-modal improvements

Character Types and Height

Primary (predominate land uses) Secondary (allowed, but not predominate) Discouraged

	Sub-Area A	Sub-Area B	Sub-Area C
Multifamily, Shops & Offices	•		
Multifamily Residential			
Commercial/Office	Θ		
Parks and Green/Gathering Spaces			•
Townhouses & Residences		•	•
Institutional/Civic		•	•
Typical Height	4 stories	4 stories	4 stories
Transitional Area Height	2-4 stories	2-4 stories	2-4 stories (Adjacent to lower scale residential uses, step backs or other transitional methods are necessary to ensure harmonious transitions)
Activated Street Frontage	N/A	6 stories	8 stories, 4 stories at the front setback line

Definitions

Activated Street Frontages

Activated street frontages are frontages where there is an active visual engagement between those in the street and those on the ground floors of buildings or in civic spaces, with no off-street parking between the street frontage and the building/civic space, and lively internal uses visible and accessible from the activated space. In some cases, active street frontages may mean that retail and services should be allowed on the first floor within residential character types.

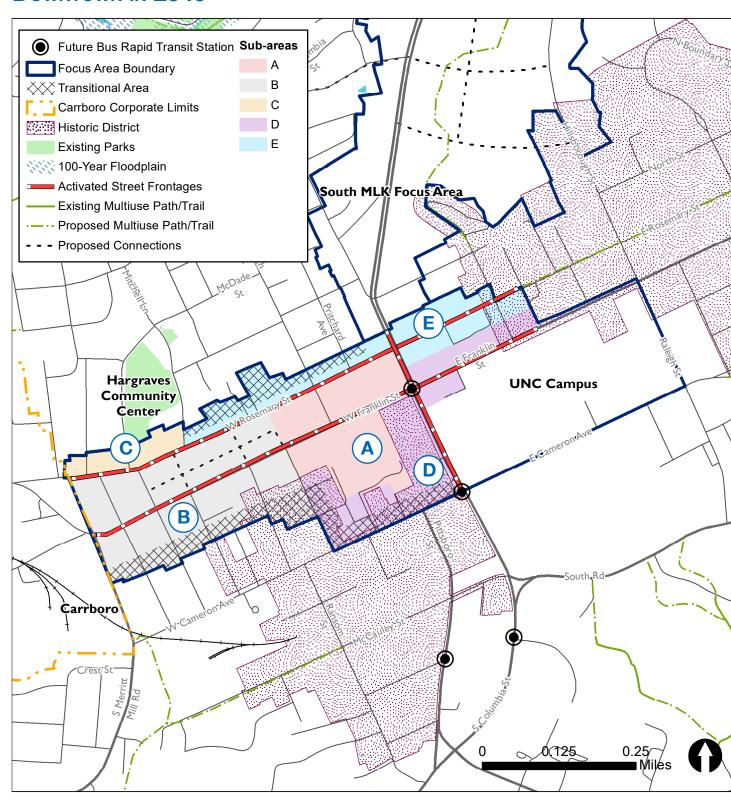
Active frontages may also be encouraged along future connections including multi-modal ones. When creating active frontages, it must be recognized that appropriate activation will differ by place and circumstance.

Transitional Area

This Focus Area strives for harmonious transitions between different types and intensities of land uses as well as built form in order to help mitigate undesirable impacts that a development might have on an adjacent site or use. The Transitional Area is intended to identify areas where lower-intensity uses or development patterns may be appropriate between higher-intensity development and single-family neighborhoods. For additional direction, see the Guiding Statements.

A Land Use Initiative

Downtown in 2049



^{*} See Mobility Plan for more information about proposed multi-modal improvements

Character Types and Height

	Primary (predominate land uses)	Secondary (allowed, but not predominate)	Discouraged
--	---------------------------------	--	-------------

	Sub-Area A	Sub-Area B	Sub-Area C	Sub-Area D	Sub-Area E
Multifamily, Shops & Offices					
Multifamily Residential	•	•		•	
Commercial/Office			•		
Parks and Green/Gathering Spaces					
Townhouses & Residences	Θ	Θ	Θ	Θ	Θ
Institutional/Civic	•	•	•	•	
Typical Height: (Adjacent to lower scale residential uses, step backs or other transitional methods are necessary to ensure harmonious transitions.)	Setback height of to 4 stories, with a core height of up to 8 stories	Setback height of up to 3 stories with a core height of up to 8 stories allowed. No more than 4 stories allowed in the transitional area	No more than 4 stories	Core height of up to 6 stories, with a setback height of 3 stories. No more than 4 stories allowed in the transitional area	Up to 4 stories at the front setback. Core height of 8 stories allowed on the south side of E Rosemary and 6 stories on the north side of E Rosemary and along West Rosemary. No more than 4 stories allowed in the transitional area.

Definitions

Activated Street Frontages

Activated street frontages are frontages where there is an active visual engagement between those in the street and those on the ground floors of buildings or in civic spaces, with no off-street parking between the street frontage and the building/civic space, and lively internal uses visible and accessible from the activated space. In some cases, active street frontages may mean that retail and services should be allowed on the first floor within residential character types.

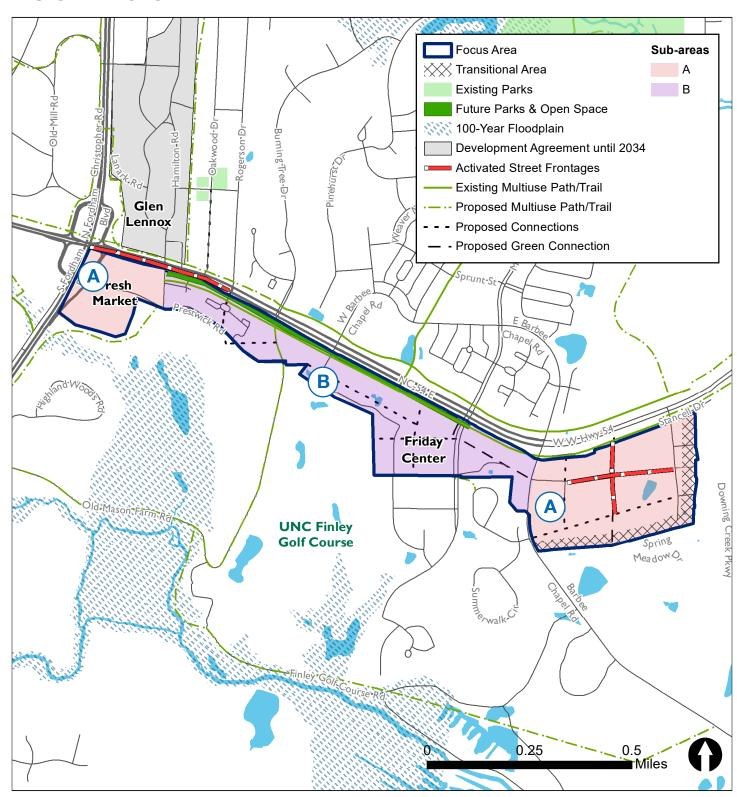
Active frontages may also be encouraged along future connections including multi-modal ones. When creating active frontages, it must be recognized that appropriate activation will differ by place and circumstance.

Transitional Area

This Focus Area strives for harmonious transitions between different types and intensities of land uses as well as built form in order to help mitigate undesirable impacts that a development might have on an adjacent site or use. The Transitional Area is intended to identify areas where lower-intensity uses or development patterns may be appropriate between higher-intensity development and single-family neighborhoods. For additional direction, see the Guiding Statements.

A Land Use Initiative

NC 54 in 2049



^{*} See Mobility Plan for more information about proposed multi-modal improvements

Character Types and Height

Primary (predominate land uses) Secondary (allowed, but not predominate) Discouraged

	Sub-Area A	Sub-Area B	
Multifamily, Shops & Offices			
Multifamily Residential		•	
Commercial/Office			
Parks and Green/Gathering Spaces	•		
Townhouses & Residences	•	•	
Institutional/Civic	•	•	
Typical Height	6 stories	6 stories	
Transitional Area Height	Up to 4 stories	N/A	
Activated Street Frontage	6 stories	N/A	

Definitions

Activated Street Frontages

Activated street frontages are frontages where there is an active visual engagement between those in the street and those on the ground floors of buildings or in civic spaces, with no off-street parking between the street frontage and the building/civic space, and lively internal uses visible and accessible from the activated space. In some cases, active street frontages may mean that retail and services should be allowed on the first floor within residential character types.

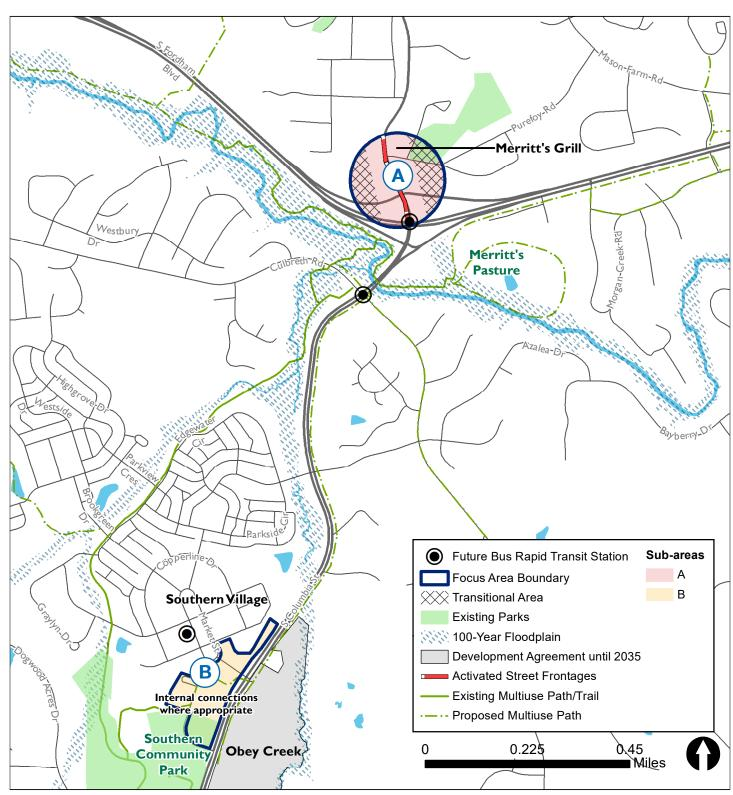
Active frontages may also be encouraged along future connections including multi-modal ones. When creating active frontages, it must be recognized that appropriate activation will differ by place and circumstance.

Transitional Area

This Focus Area strives for harmonious transitions between different types and intensities of land uses as well as built form in order to help mitigate undesirable impacts that a development might have on an adjacent site or use. The Transitional Area is intended to identify areas where lower-intensity uses or development patterns may be appropriate between higher-intensity development and single-family neighborhoods. For additional direction, see the Guiding Statements.

A Land Use Initiative

South Columbia Gateway in 2049



^{*} See Mobility Plan for more information about proposed multi-modal improvements

Character Types and Height

Primary (predominate land uses) Secondary (allowed, but not predominate) Obiscouraged

	Sub-Area A	Sub-Area B
Multifamily, Shops & Offices		•
Multifamily Residential		
Commercial/Office		
Parks and Green/Gathering Spaces		
Townhouses & Residences		•
Institutional/Civic		•
Typical Height	4 stories	6 stories fronting South Columbia Street; 4 stories elsewhere.
Transitional Area Height	Up to 3 stories	N/A
Activated Street Frontage	6 stories	N/A

Definitions

Activated Street Frontages

Activated street frontages are frontages where there is an active visual engagement between those in the street and those on the ground floors of buildings or in civic spaces, with no off-street parking between the street frontage and the building/civic space, and lively internal uses visible and accessible from the activated space. In some cases, active street frontages may mean that retail and services should be allowed on the first floor within residential character types.

Active frontages may also be encouraged along future connections including multi-modal ones. When creating active frontages, it must be recognized that appropriate activation will differ by place and circumstance

Transitional Area

This Focus Area strives for harmonious transitions between different types and intensities of land uses as well as built form in order to help mitigate undesirable impacts that a development might have on an adjacent site or use. The Transitional Area is intended to identify areas where lower-intensity uses or development patterns may be appropriate between higher-intensity development and single-family neighborhoods. For additional direction, see the Guiding Statements.