

# Prohibit Right Turns on a Red Signal at Several Intersections

10/02/2019

Presenters:
Donnie Rhoads, Captain
Kumar Neppalli, Traffic Engineer

### Recommendation

That the Council enact the ordinance that amends turn regulations, prohibiting right turns on a red signal at 16 intersections.

Transportation and Connectivity Advisory Board recommended Council approval.

### **History**

- Petition by a Council Member
- Purpose: to increase pedestrian safety and decrease crashes at intersections
- Reviewed by Town and NCDOT Staff
- Reviewed by Transportation and Connectivity Advisory Board

# Current Measures to Reduce Conflicts at Signalized Intersections


- Leading Pedestrian Interval (LPI, 3-7 seconds)
- Yield to Pedestrian Signs
- No Right Turn on Red

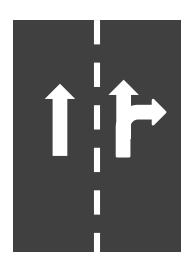
#### Criteria No Right Turn on Red Signal

Manual on Uniform Traffic Control Devices (MUTCD):

- An exclusive pedestrian phase
- High number of pedestrian conflicts with righton-red vehicles
- Geometric or operational characteristics of the intersection that might result in unexpected conflicts

#### **Turn Lane Usage**





#### **List of Intersections**

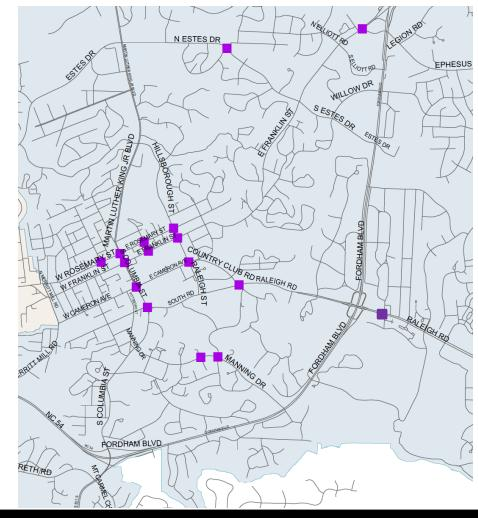
- 1. From Caswell Road (both approaches) to Estes Drive
- 2. Franklin Street and Eastgate Shopping Center Entrance
- 3. Franklin Street and Hillsborough Street
- 4. Franklin Street and Henderson Street
- 5. Raleigh Street and Cameron Avenue/Country Club Road
- 6. South Road and Country Club Road
- 7. From South Road (westbound approach only) to Columbia Street
- 8. Columbia Street and Rosemary Street

\*Unless otherwise noted, the above list indicates a "no right turn on red" regulation at all approaches to the intersection.

#### **List of Intersections**

- 9. Columbia Street and Franklin Street
- 10. Columbia Street and Cameron Avenue
- 11. Rosemary Street and Hillsborough Street
- 12. Rosemary Street and Henderson Street
- 13. Rosemary Street and Church Street
- 14. Manning Drive and Ridge Road
- 15. Manning Drive and Paul Hardin Drive
- 16. Raleigh Road (NC 54) and Hamilton Road
- \*Unless otherwise noted, the above list indicates a "no right turn on red" regulation at all approaches to the intersection.

# Location Map



#### 10 Year- Pedestrian and Bicycles Townwide Accident Data (8/2009 to 8/2019)

Total Bike/Ped Accidents	191
Bike/Ped Accidents with vehicles	12 (5-Bike
turning right on red signal	and 7-Ped)

Source: NCDOT Traffic Engineering Accident Analysis System (TEAAS)

# Impact Analysis Level of Service with No Right Turns on Red

- Changed from B to C (at two intersections)
- Changed from C to D (at three intersections)

LOS	Delay
А	≤10 sec
В	10–20 sec
С	20–35 sec
D	35–55 sec
Е	55–80 sec
F	>80 sec

### **Next Steps**

### If Ordinance approved:

- Install Signs
- Periodic Enforcement

### Recommendation

That the Council enact an ordinance that amends turn regulations, prohibiting right turns on a red signal at 16 intersections.

Transportation and Connectivity Advisory Board recommended Council approval.



# Prohibit Right Turns on a Red Signal at Several Intersections

**Questions**