

Greene Tract Considerations

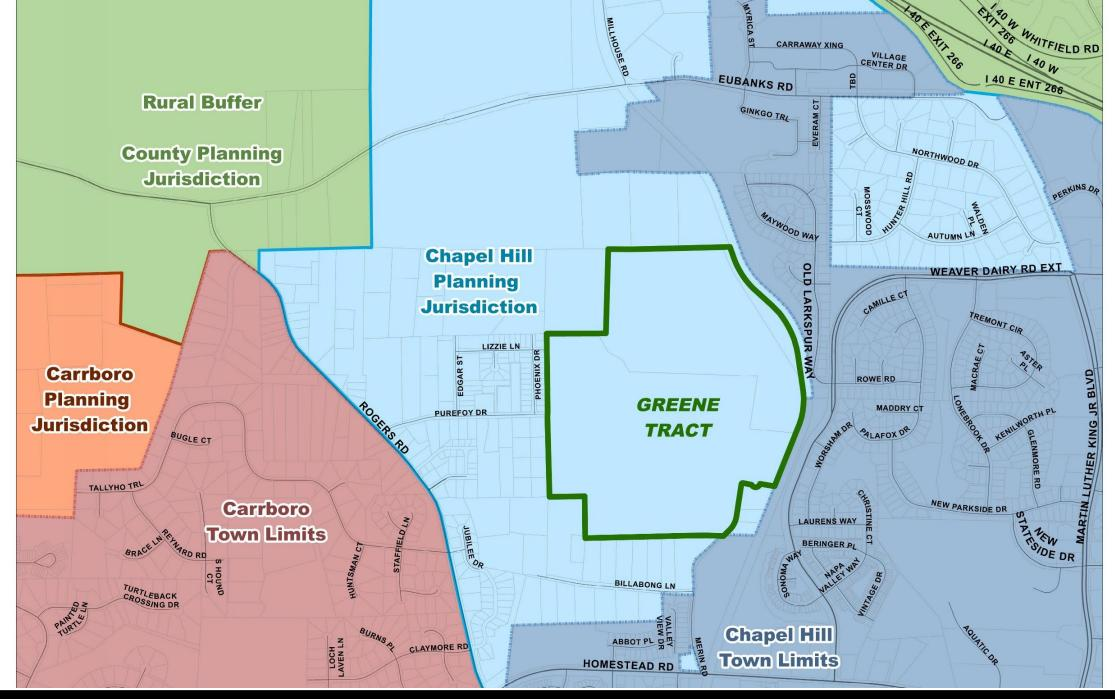


Consider adoption of a Resolution

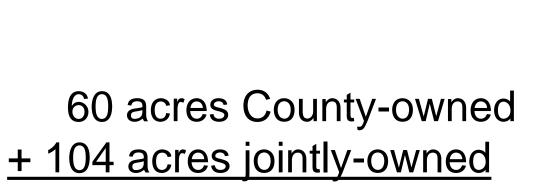
Looking for direction from Council on next steps



- 1. Background
- 2. History
- 3. Earlier Efforts
- 4. Recent Changes
- 5. Next Steps

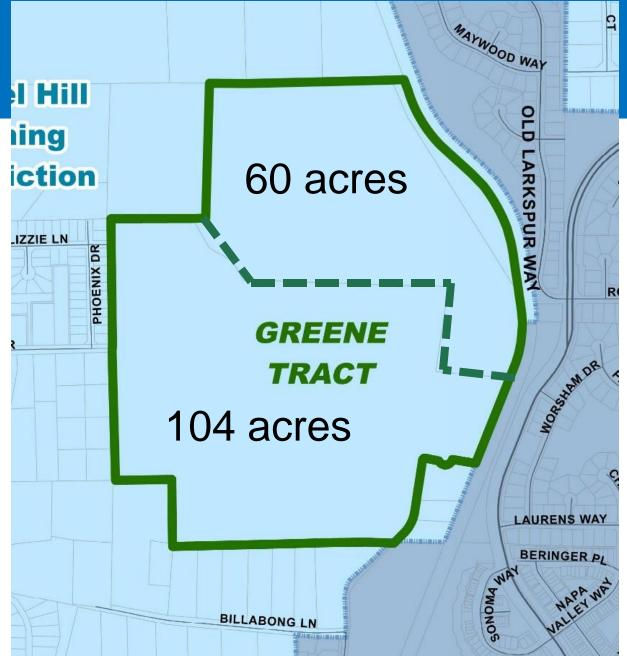


Town of Chapel Hill | 405 Martin Luther King Jr. Blvd. | www.townofchapelhill.org



Ownership

= 164 acres total



Neville Tract



Neville Tract

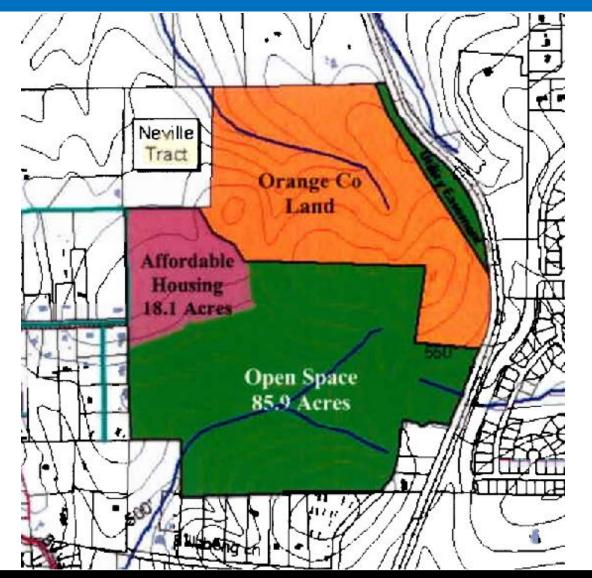




History

1972	Landfill opens on Eubanks Road	
1984	Greene Tract purchased	
2000	Installation of water lines	
2002	Greene Tract Resolution adopted	
2008	Chapel Hill Transit extended route to Rogers Road	
2012 - 13	Creation of Historic Rogers Road Neighborhood Task Force	
2013	Landfill officially closes	
2014	Community Center opens	
2016	Mapping our Community's Future report published	
2017	Rogers Road sewer work begins	
2019	Rogers Road Zoning Initiative	





Historic Rogers Road Neighborhood Task Force

Attriet B • 1	
Prepared by the Historic Rogers Road Neighborhood Task Force	

Recommendations

- Construct Community Center
- Purchase Greene Tract
- Sewer Installation
- Sewer Connections

Community Center



Mapping our Community's Future



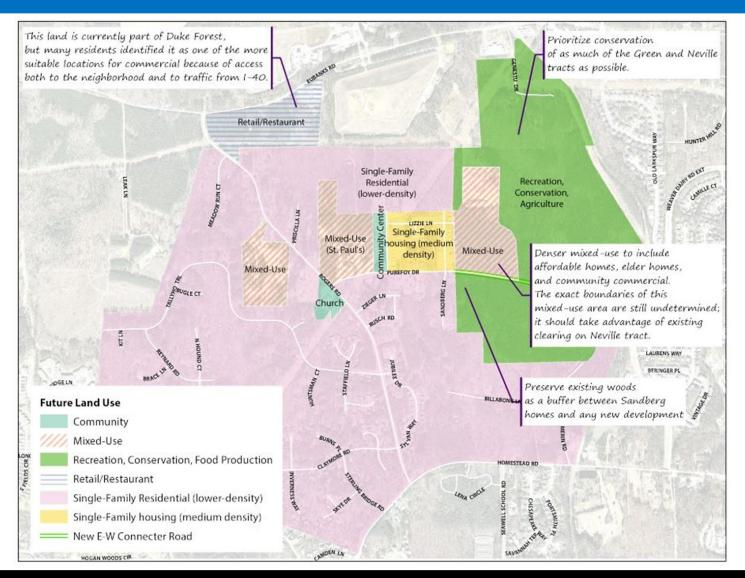


Rogers Road: Mapping our Community's Future

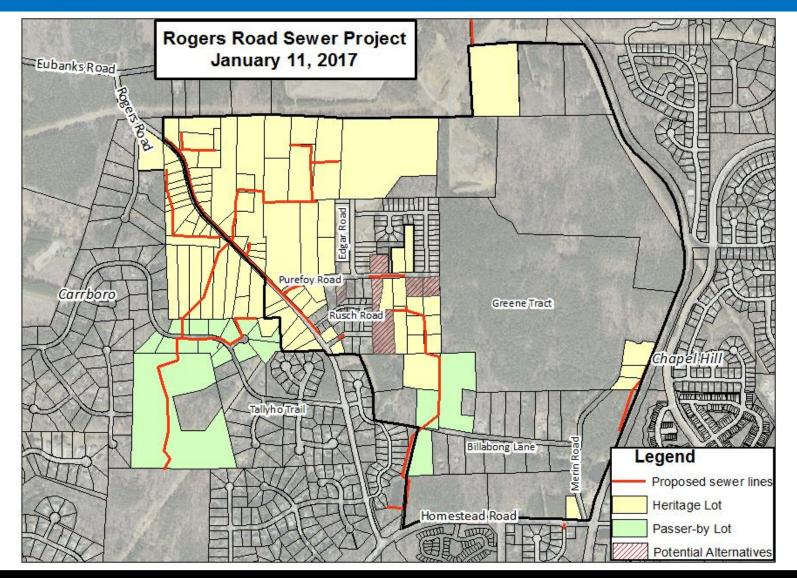
MAY 2016

The compilation of an intensive 9 month planning effort with community stakeholders to create a shared vision for Rogers Road development for the next 10 years & beyond

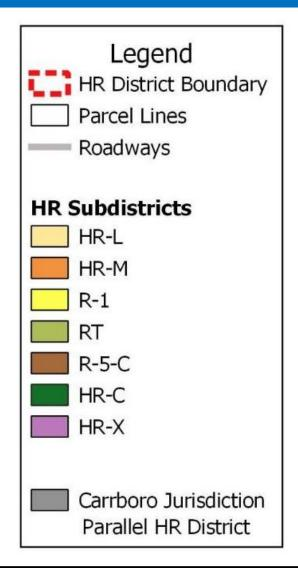
Mapping our Community's Future

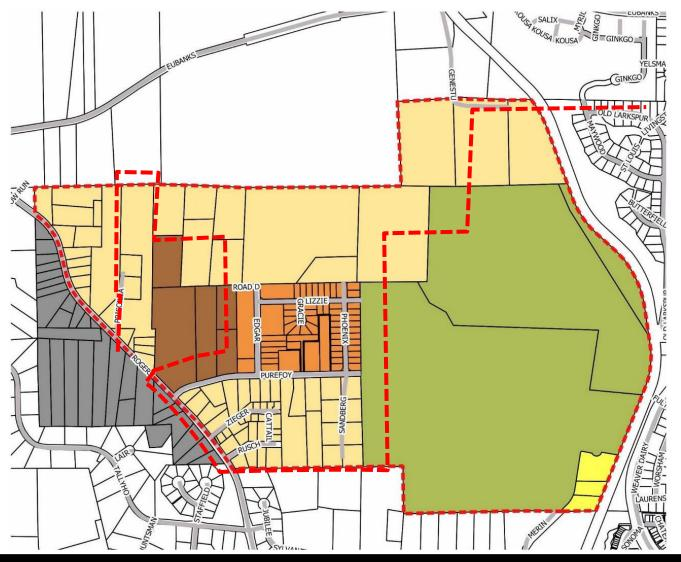


Sewer Installation



Zoning Initiative





Rogers Road Business Analysis



Rogers Road Business Analysis

Prepared for the Town of Chapel Hill and the Town of Carrboro

December 12, 2018



Findings

- Limited retail opportunities
- Greater mixed use potential for sites close to Rogers Road
- Opportunities:
 - Coffee, Snacks, and Convenience Items
 - Personal Services
 - Housing Construction and Maintenance
 - Catering and Artisanal Food Production

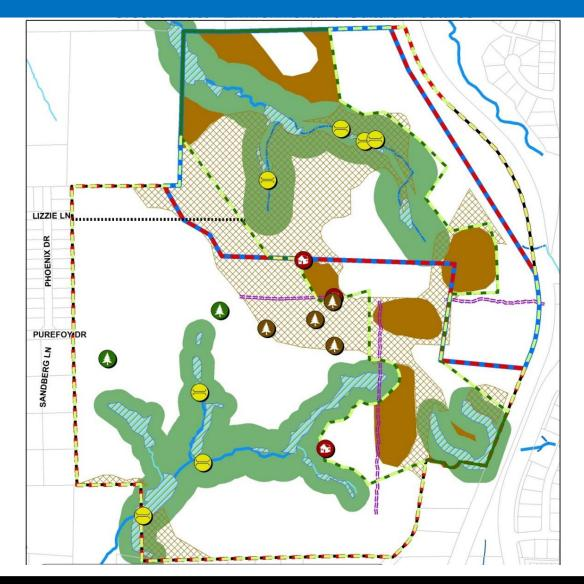
Greene Tract







Environmental Scan



Historical/Cultural Context







February 12, 2019 - Carrboro Aldermen

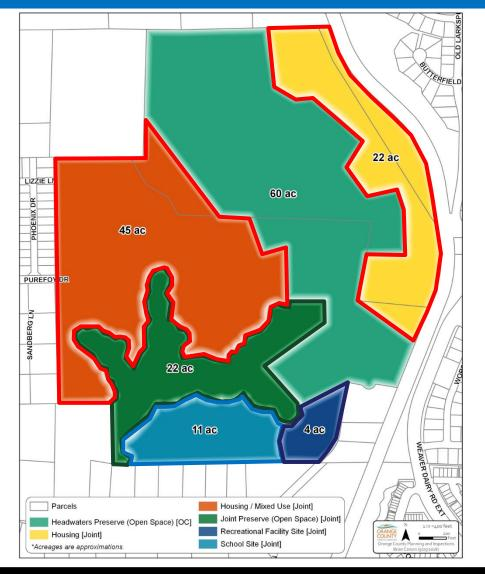
February 19, 2019 – Board of County Commissioners

February 20, 2019 – Chapel Hill Council

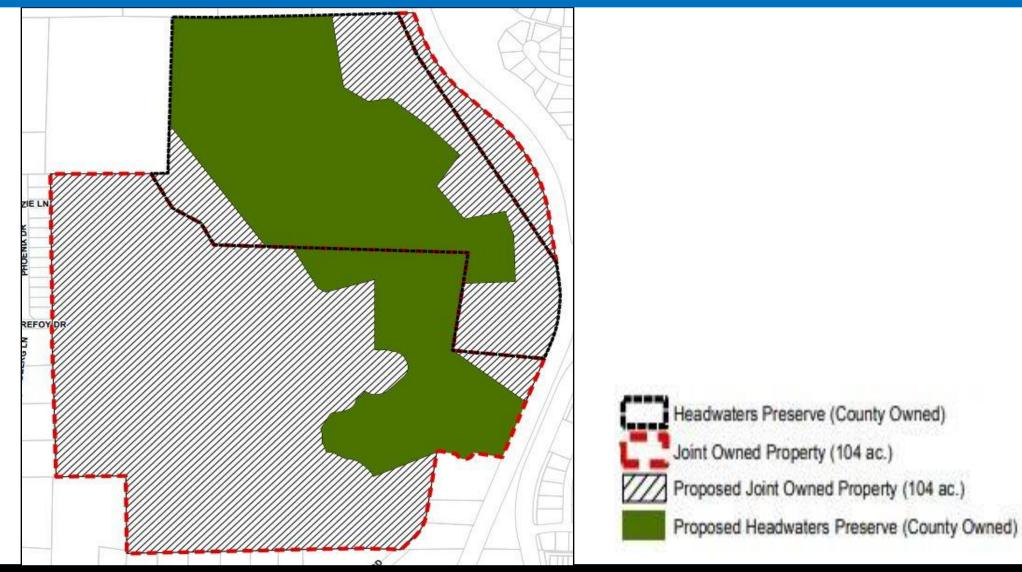
Original Resolution

Proposed Future Land Use Map

- 22 acres for joint preserve
- 11 acres for school site
- 4 acres for recreational facility
- 67 acres for housing/mixed use



Recombination



Community Input

- April 2 Open House
- April 2 Planning Commission Meeting
- April 16 Planning Commission Meeting
- April 28 Community Meeting
- June 14 Affordable Housing Coalition

Key Issues:

Location of affordable housing Percent of land uses Development/school site/open space

Alternate Resolution

- Approve the following land uses:
 - Affordable and Mixed-income housing
 - Public school site and associated recreation facilities
 - Mixed Use
 - Open Space
- Joint Conservation Preserve and Headwaters Preserve in perpetuity
- Community information meetings beginning fall 2019
- Input from public regarding land uses and density standards during the overall site planning process
- Initiate an environmental and multimodal connectivity analysis

Community First Process

Expanding on Mapping our Community's Future process by:

- Confirming community's priorities
- Identifying community's key stakeholders
- Using creative communication strategies
- Understanding needs, assets, and interests
- Creating map of future development vision
- Creating action plan including benefits and challenges

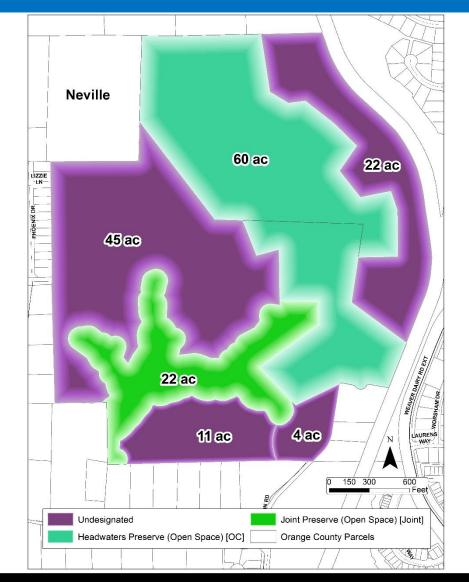




Consider adoption of a Resolution

Looking for direction from Council on next steps

Greene Tract Proposed Future Land Use Map



What's Next

Fall 2019

<u>August</u>

- Check in with partners engage with staff and Managers, Mayors, and Chair (MMC) group
- Draft scope and proposals (environmental, multi-modal, and land use analysis)

September

- Sept 11 Council meeting Check in and confirm public process
- Sept 23 Tentative date for Initial Community Meeting
- Initiate property preservation in perpetuity

October-November

• Environmental and multi-modal studies underway

What's Next

Fall 2019-2020, cont.

November-December

- 2nd Community Meeting
- Update and discussions with:
 - Council
 - Mayors, Managers, & Chair (MMC) group
 - Intergovernmental Workgroup

January-February

- 3rd Community Meeting/Community workshop
- Assembly of Government meeting

All 3 jurisdictions update resolution following AOG meeting