

REVISED DRAFT

May 23, 2019

Town of Chapel Hill 405 Martin Luther King Jr Blvd. Chapel Hill NC 27514

Attention: Mr. John Richardson

Subject: Interim Remedial Measures Cost Evaluation 828 Martin Luther King Jr Blvd. Property Chapel Hill, North Carolina <u>H&H Job No. TCH-002</u>

Dear John:

1.0 Introduction

In accordance with your request, Hart & Hickman, PC (H&H) has prepared a cost evaluation for possible interim remedial measures related to the presence of exposed coal combustion products (CCPs) present at the property located at 828 Martin Luther King, Jr. Blvd. in Chapel Hill. Based upon our discussions, meetings with Town Council, and recent risk assessment activities, the possible interim remedial action consists of the following two components:

- Component 1 Removal of erosional CCP along Bolin Creek Greenway Trail to mitigate potential direct contact with CCP along the trail. The approximate erosional CCP areas are represented as Areas G, H, and I on the attached Figure 1.
- Component 2 Cover and migration control of exposed CCP on the embankment between the upper and lower portions of the property to minimize the potential for CCP redeposition along the trail after the CCP removal in Component 1. This component would include removal and disposal of accumulated CCP behind the existing silt fence (to be disposed along with the material excavated as part of Component 1), repair and maintenance of the two layers of existing silt fencing and installation of super silt fencing

at the flank and downgradient boundaries of the exposed CCPs. In addition, the exposed CCP areas would be hydroseeded to promote vegetative growth. The embankment areas where exposed CCP is present are represented as Area D (small area) and Area F (primary area) in the attached Figure 1.

A brief description of the two components of the interim remedial measures is provided below.

2.0 Interim Remedial Measures Descriptions

2.1 Component 1 – Removal of Erosional CCP Along Bolin Creek Trail

Component 1 consists of removal of the visually observed erosional CCP areas along and near the Bolin Creek Trail. The major components and assumptions for this Component are provided below:

- Sampling of material to be excavated prior to excavation for waste profiling purposes and disposal facility acceptance.
- Excavation, transportation, and disposal of approximately 900 tons of non-hazardous erosional CCP along Bolin Creek Greenway Trail. In the cost evaluation in Table 1, we have assumed that the removed CCP will be disposed at a Subtitle D landfill. However, it is possible that CCP could be used in North Carolina Department of Transportation (NC DOT) road projects at a lower cost. The CCP would have to be tested and approved for use in NC DOT projects in accordance with NC DOT's March 26, 2015 *New Coal Combustion Material Placement Detail* (see Attachment A), and there would have to an eligible roadway project to accept the CCP at the time of its removal. The potential for CCP use in NC DOT road projects would need to be vetted once there is a firm timeframe for removal of the material.
- Implementation of erosion and sediment control measures prior to start of excavation.
- Site restoration in the form of backfilling the shallow excavations along the trail and seeding with grass seed and straw cover.

• Collection of post-excavation soil samples from the base of the excavation areas to determine post-excavation concentrations of metals for use in future risk evaluations.

2.2 Component 2 - Cover and Migration Control of Exposed CCP Along Embankment

The second component of the interim remedial measure consists of migration control of exposed CCP along the embankment to minimize the potential for future re-deposition of CCP along the trail after removal. The interim remedial measure may also minimize the potential for direct contact of CCP along the embankment if someone were to traverse the slope. For Component 2, two procedural steps were evaluated as discussed below.

Step 1 - Silt Fencing

Step 1 would consist of: a) repairing existing silt fencing located primarily below the embankment where exposed CCP is present, and b) placing additional super silt fence along the flanks and the downgradient (southern) areas where these is exposed CCP to further minimize the potential for CCP to migrate to the area of Bolin Creek Trail. Key assumptions are noted below.

- Removal of CCP that has accumulated behind existing silt fencing in the vicinity of embankment Area F. The CCP will be disposed during erosional CCP removal activities conducted during Component 1.
- Installation of super silt fencing along the flanks and downgradient of Areas D and F where exposed CCP is present. For cost estimation purposes, we estimated that approximately 375 linear feet (lf) of super silt fencing (GEOTEX® 200ST or similar product) would be installed along the flanks of the embankment areas and along the respective downgradient boundaries. Super silt fencing has a chain link banking and is installed with metal poles for stronger support and longer term use as compared to standard silt fencing. The proposed super silt fencing location is shown on the attached Figure 1. Product specification sheets and photographs are included in Appendix B. Product photographs are included in Appendix C.
- Repair of existing standard silt fencing in the vicinity of embankment Area F. For cost estimation purposes and based upon our recent observations, we estimate that

approximately 100 lf of standard silt fencing (WINFAB® 77SF or similar product) will be needed for the repair activities.

• Prior to silt fence placement, some brush removal and limited removal of fallen trees that cross the path of the silt fence will likely need to occur.

Please note that silt fencing (standard and super) will need to be inspected and maintained. According to the *Erosion and Sediment Control Planning and Design Manual* by the North Carolina Sedimentation Control Commission, North Carolina Department of Environmental Quality and the North Carolina Agricultural Extension Service (May 2013), the recommended inspection frequency for silt fencing is once per week and after each significant rainfall event. Possible maintenance activities include: reinstallation of geotextile fabric, chain-link backing (super silt fence only), and/or support posts. Other maintenance activities could include removal and disposal of accumulated CCP behind the silt fence. Please note that this evaluation does not include silt fencing inspection or maintenance costs beyond the aforementioned repair of approximately 100 lf.

Step 2 – Hydroseeding

In Step 2, a hydroseed mixture will be applied to the areas of exposed CCP which total approximately 10,000 sq ft. This would minimize the potential for stormwater contact and migration of CCPs to the Bolin Creek Trail. In addition, this would have the added benefit of minimizing the potential for exposure to the CCP (once vegetation is fully established) by covering the CCP should someone traverse the embankment slope.

The hydroseed mixture will include both warm-season grass seed (Bermuda or similar grass), coolseason grass seed (fescue or similar grass), and an organic matter amendment (ProGanicsTM Biotic Soil MediaTM or similar product) to promote sustainable vegetation. In addition, the mixture would also include a biodegradable growth medium (Flexterra® HP-FGMTM or similar product) to provide erosion resistance to the embankment slope. This mixture has been used to stabilize coal ash stockpiles at electric utilities. Note that following initial application of the hydroseed mixture, maintenance consisting of annual fertilization to promote continued vegetation growth will likely

be warranted an on-going basis (estimated \$1,500 to \$2,000 per year). The costs for annual fertilization are not included in our estimate.

3.0 Estimated Costs

Estimated costs for the interim remedial measures are included in Table 1 and are summarized below. Note that costs were obtained from two contractors to provide a range of likely costs.

Erosional CCP Removal and Disposal, Silt Fencing Installation and Repair, and Hydroseeding (numbers rounded)

Со	ntractor 1	Contractor 2
Embankment Silt Fencing Installation & Repair	\$39,000	\$50,000
Erosional CCP Removal and Disposal	\$98,000	\$146,000
Hydroseeding	\$9,000	\$8,000
Engineering/Oversight/Sampling/Reporting	<u>\$42,000</u>	\$42,000
Estimated Total	\$188,000	\$246,000

If you have any questions or comments concerning our evaluation, please let me know.

Sincerely,

Hart & Hickman, PC

ten C. 1

Steve Hart, PG Principal

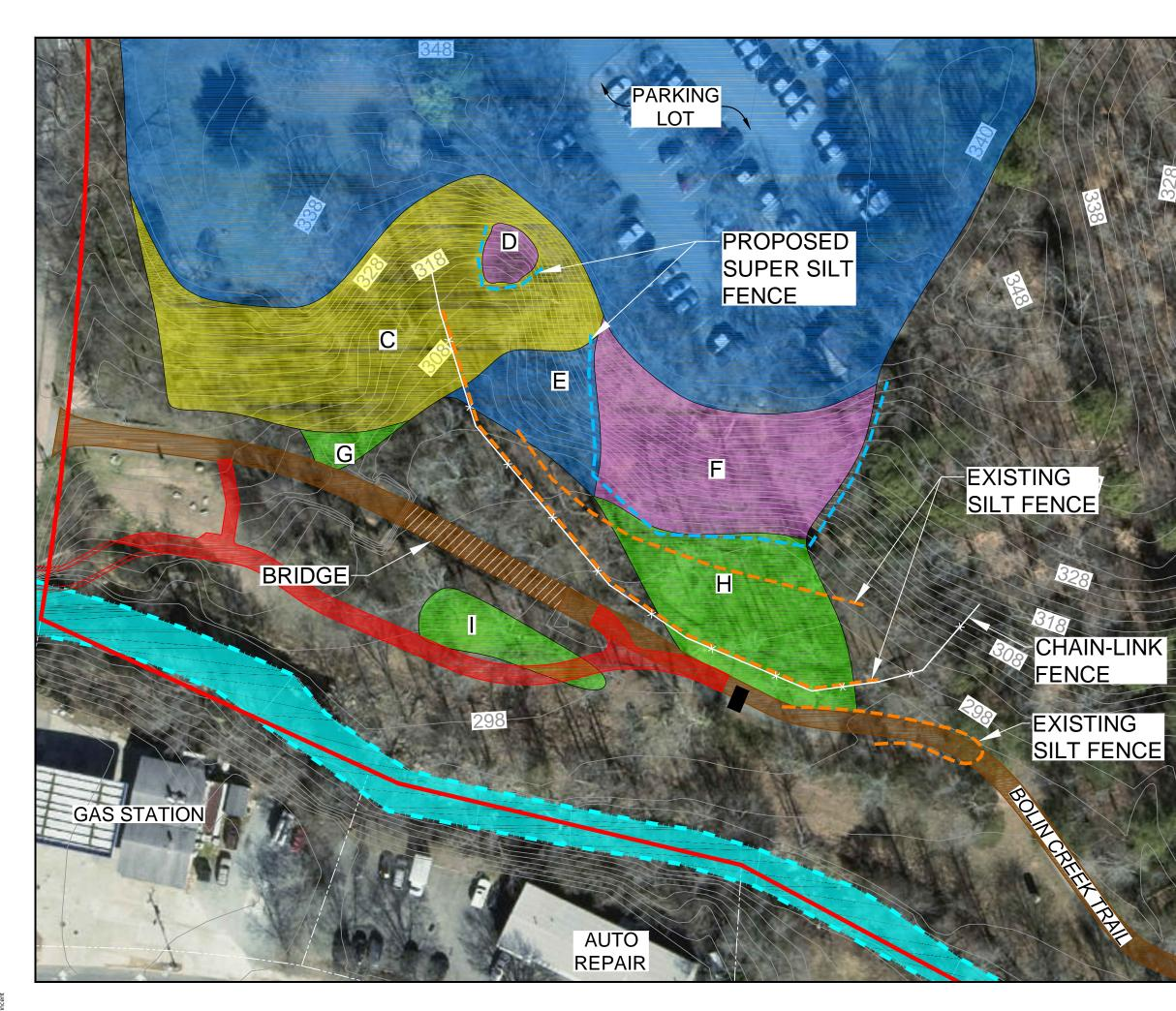
Attachments

Table 1Interim Remedial Measures Installation Cost Estimate828 Martin Luther King, Jr. BlvdChapel Hill, North CarolinaH&H Job No. TCH-002

Task Description		Remedial Contractor #1		Remedial Contractor #2	
		Total	Unit Cost	Total	
Remedial Subcontractor Costs					
Component 1					
CCP Removal and Disposal					
Non-Haz CCP Excavation, Transportation, & Disposal at Landfill (700 cy / 900 tons)	\$61.50/ton	\$55,350	\$85/ton	\$76,500	
CCP Disposal Sampling by H&H (700 cy)	\$140/250 cy	\$420	\$140/250 cy	\$420	
Import & Place Backfill in Erosional CCP Areas (700 cy / 900 tons)	\$33/ton	\$29,700	\$56/ton	\$50,400	
CCP Removal and Disposal Subtotal	\$85	,470	\$12	7,320	
15% Contingency	\$12	,821	\$19,098		
CCP Removal and Disposal with Contingency (Rounded)) \$98,000		\$14	6,000	
Component 2					
Silt Fencing Installation and Repairs (Step 1) and Hydroseedir	ng (Step 2)				
Planning, Mobilization, & Demobilization	LS	\$6,500	LS	\$4,500	
Access Road	LS	\$10,000	LS	\$25,000	
Limited Tree Removal and Clearing Along Path of Silt Fence	LS	\$5,000	LS	\$5,000	
Repair of Existing Standard Silt Fencing* (100 lf)	\$12.00/lf	\$1,200	\$6.25/lf	\$625	
Installation of Super Silt Fencing* (375 lf)	\$19.80/lf	\$7,425	\$12.00/lf	\$4,500	
Installation of Check Dams (2)	LS	\$1,500	LS	\$1,000	
Site Restoration	LS	\$2,500	LS	\$2,500	
Hydroseeding*	LS	\$8,000	LS	\$7,500	
Silt Fencing Installation Subtotal	\$42	,125	\$50),625	
15% Contingency	\$6,319		\$7,594		
Silt Fencing Installation and Repairs and Hydroseeding with Contingency (Rounded)	\$48	,000	\$58,000		
Engineering/Oversight/Maintenance Cost	ts		-		
CCP Removal Along Trail with Silt Fencing and Hydrose	eding				
Planning		\$10,000			
Oversight & Project Management (3 weeks / 15 days)	\$1,500/day	\$22,500	1		
Laboratory Analytical for Post-Excavation Samples	\$200/sample	\$4,000	1		
Final Reporting		\$5,000	1		
Engineering/Oversight Subtotal (Rounded)	\$42	,000	1		

Notes:

ft = feet; sq ft = square foot; If = linear feet; LS = lump sum; -- = not applicable and/or line item included elsewhere; * = see Appendix B



LEGEND

	SITE PROPERTY BOUNDARY
	BOLIN CREEK
101	TOPOGRAPHIC CONTOUR ELEVATION (FT MSL)
* *	- FENCE LINE (APPROXIMATE LOCATION)
	EXISTING SILT FENCE (APPROXIMATE LOCATION)
	PROPOSED SUPER SILT FENCE (APPROXIMATE LOCATION)
	CCP UNDER > 2 FT COVER
	CCP UNDER < 2 FT COVER
	CCP EXPOSED AT GROUND SURFACE
	CCP DEPOSITIONAL LAYER
4	STORMWATER CULVERT
\searrow	PROPOSED TRAIL



100

SCALE IN FEET

SITE MAP - PROPOSED INTERIM REMEDIAL MEASURES

TOWN OF CHAPEL HILL 828 MARTIN LUTHER KING JR. BOULEVARD CHAPEL HILL, NORTH CAROLINA

hart hickman	2923 South Tryon Street-Suite 100 Charlotte, North Carolina 28203 704-586-0007(p) 704-586-0373(f) License # C-1269 / #C-245 Geology
DATE: 5-22-19	REVISION NO. 0
JOB NO. TCH-002	FIGURE NO. 1

Appendix A

NCDOT CCP Re-Use Letter





STATE OF NORTH CAROLINA DEPARTMENT OF TRANSPORTATION

PAT MCCRORY GOVERNOR ANTHONY J. TATA Secretary

MEMO TO: Roadway Design Project Engineers Roadway Design Project Design Engineers

FROM: Glenn W. Mumford, PE State Roadway Design Engineer U. Mumful ED85AE67BF41489...

DATE: March 26, 2015

SUBJECT: New Coal Combustion Material Placement Detail

In order to be in compliance with Senate Bill 729 and NCGS 130A-309.215, beginning with the May 19, 2015 letting the Department is allowing the use of coal combustion products in embankments as a substitution for conventional borrow material.

Through close coordination with the Construction Unit and the contracting industry it has been decided to allow this substitution on any TIP project which has a bid item for "Borrow Excavation" included in the contract. This would not include contract resurfacing projects with a borrow pay item.

For all Raleigh central let projects, the Contract Standards and Development Unit will be responsible for inclusion of the Project Special Provision to cover this allowed substitution, when appropriate. For all Division let projects, Division personnel are responsible for inclusion of the project special provision, when appropriate. The Roadway Design Project Design Engineer is responsible for requesting the required detail from the Special Details squad in the Contract Standards and Development Unit and including it in the "2 Series" sheets in the Roadway Plans.

If you have any questions regarding this new requirement, please contact Joel Howerton, PE, at 919-707-6950.

GWM/rag Attachments

cc: Rodger Rochelle, PE Ricky Greene, PE Division Engineers Debbie Barbour, PE John Pilipchuk, LG, PE Randy Garris, PE Ron Hancock, PE

TELEPHONE: 919-707-6200 FAX: 919-250-4036 LOCATION: CENTURY CENTER COMPLEX BUILDING A 1000 BIRCH RIDGE DRIVE RALEIGH NC

WEBSITE: WWW.NCDOT.GOV

Contractor that all the necessary requirements have been met before the placement of structural fill using coal combustion products is allowed.

Construction Methods

In accordance with the detail in the plans, place CCPs in the core of the embankment section with at least 4 feet of earth cover to the outside limits of the embankments or subgrade and at least 5 feet above the seasonal high ground-water table. CCPs used in embankments shall not be placed as follows:

- (A) Within 50 feet of any property boundary.
- (B) Within 300 horizontal feet of a private dwelling or well.
- (C) Within 50 horizontal feet of the top of the bank of a perennial stream or other surface water body.
- (D) Within a 100-year floodplain except as authorized under NCGS § 143-215.54A(b). A site located in a floodplain shall not restrict the flow of the 100-year floodplain or result in washout of solid waste so as to pose a hazard to human life, wildlife or land and water resources.
- (E) Within 50 horizontal feet of a wetland, unless, after consideration of the chemical and physical impact on the wetland, the United States Army Corps of Engineers issues a permit or waiver for the fill.

Construct embankments by placing CCPs in level uniform lifts with no more than a lift of 10 inches and compacted to at least a density of 95 percent as determined by test methods in AASHTO T-99, Determination of Maximum Dry Density and Optimum Moisture Content, Method A or C depending upon particle size of the product. Provide a moisture content at the time of compaction of within 4 percent of optimum but not greater than one percent above optimum as determined by AASHTO T-99, Method A or C.

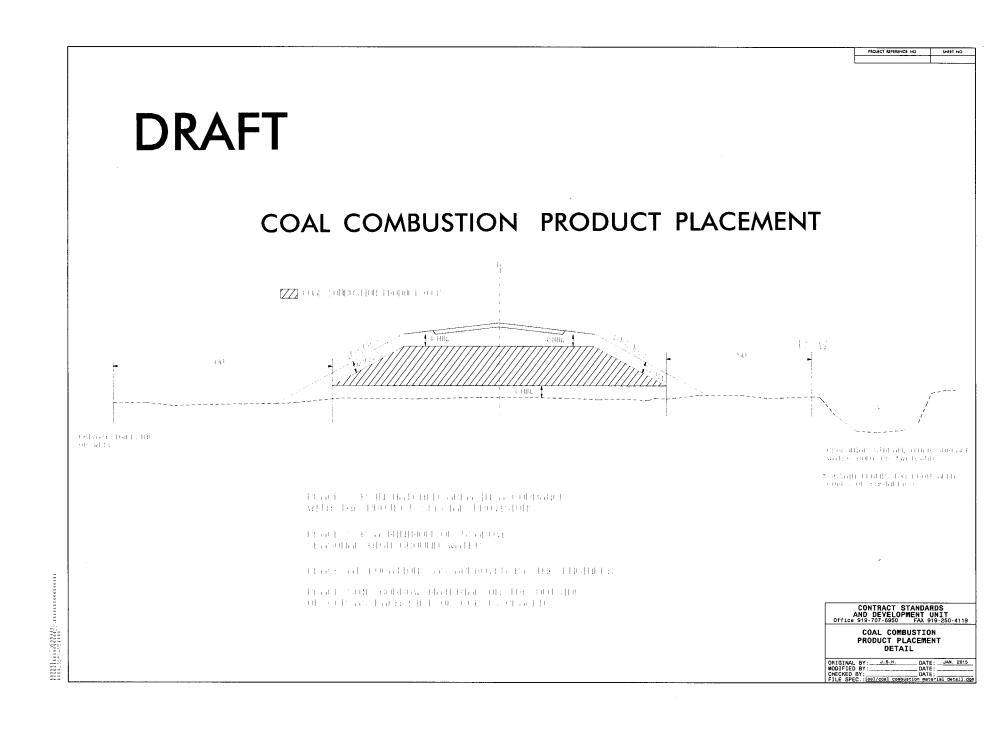
Divert surface waters resulting from precipitation from the CCPs placement area during filling and construction activities. Construct embankments such that rainfall will not run directly off of the CCPs. Provide dust control to minimize airborne emissions. Construct fill in a manner that prevents water from accumulating and ponding and do not pump nor discharge waters from CCP's filling and construction areas.

Measurement and Payment

Borrow Excavation will be measured by truck volume and paid in cubic yards in accordance with Article 230-5 of the 2012 Standard Specifications.

Process for utilizing Coal Combustion Products

- 1. Contractor requests from the Engineer at least 90 days in advance for written approval to utilize Coal Combustion Products (CCPs) as a substitute for earth borrow material.
- 2. The request is to include the following details using the NCDOT Form CCP-2015-V1:
 - a. Description, purpose, and location of project.
 - b. Estimated start and completion dates of project.
 - c. Estimated volume of CCPs to be used on project with specific locations and construction details of the placement.
 - d. Toxicity Characteristic Leaching Procedure (TCLP) analysis from a representative sample of each different CCP source to be used in the project for, at minimum, all of the following constituents: arsenic, barium, cadmium, lead, chromium, mercury, selenium and silver.
 - e. The names, address and contact information for the generator of the CCPs.
 - f. Physical location of the project at which the CCPs were generated.
- 3. Submit the completed form to the Engineer and the State Value Management Engineer at <u>valuemanagementunit@ncdot.gov</u> for review.
- 4. The Engineer will notify the Materials and Tests Unit and the Central Construction Unit of the request. Materials and Tests will conduct site specific sampling and testing for approval of the material proposed to be used.
- 5. Upon approval of the material, Materials and Tests will notify the Engineer and copy Construction Unit and Value Management.
- 6. The Engineer and the State Value Management Engineer will coordinate a response to the Contractor notifying of approval to use CCPs as a substitute for earth borrow material.
- 7. Upon completion of embankment containing CCPs the Engineer files Documentation with County Registar of Deeds to be Recorded in accordance with "Coal Combustion Products in Embankments" process found in the NCDOT Construction Manual.
- 8. Value Management will update website that details CCP projects.



COAL COMBUSTION PRODUCTS IN EMBANKMENTS:

(4-16-02) (Rev. 5-19-15)

235

SP02 R70

Description

This specification allows the Contractor an option, with the approval of the Engineer, to use coal combustion products (CCPs) in embankments as a substitute for conventional borrow material. The amount of CCPs allowed to be used for this project will be less than 80,000 tons total and less than 8,000 tons per acre.

Materials

Supply coal combustion products from the Department list of potential suppliers maintained by the Value Management Unit. Site specific approval of CCP material will be required prior to beginning construction.

The following CCPs are unacceptable:

- (A) Frozen material,
- (B) Ash from boilers fired with both coal and petroleum coke, and
- (C) Material with a maximum dry unit weight of less than 65 pounds per cubic foot when tested in accordance with AASHTO T-99 Method A or C.

Collect and transport CCPs in a manner that will prevent nuisances and hazards to public health and safety. Moisture condition the CCPs as needed and transport in covered trucks to prevent dusting.

Preconstruction Requirements

When CCPs are to be used as a substitute for earth borrow material, request written approval from the Engineer at least ninety (90) days in advance of the intent to use CCPs and include the following details using the <u>NCDOT Form #CCP-2015-V1</u> in accordance with NCGS § 130A-309.215(b)(1):

- (A) Description, purpose and location of project.
- (B) Estimated start and completion dates of project.
- (C) Estimated volume of CCPs to be used on project with specific locations and construction details of the placement.
- (D) Toxicity Characteristic Leaching Procedure analysis from a representative sample of each different CCP source to be used in the project for, at minimum, all of the following constituents: arsenic, barium, cadmium, lead, chromium, mercury, selenium, and silver.
- (E) The names, address, and contact information for the generator of the CCPs.
- (F) Physical location of the project at which the CCPs were generated.

Submit the form to the Engineer and the State Value Management Engineer at <u>valuemanagement@ncdot.gov</u> for review. The Engineer and the State Value Management Engineer will coordinate the requirements of NCGS § 130A-309.215(a)(1) and notify the

Appendix B

Product Specifications



Standard Silt Fencing

KEINFORCING SUCCESS

WINFAB 77SF is manufactured using high tenacity polypropylene yarns that are woven to form a dimensionally stable network, which allows the yarns to maintain their relative position.

WINFAB 77SF resists ultraviolet deterioration, rotting, and biological degradation and is inert to commonly encountered soil chemicals. It meets or exceeds the requirements of AASHTO M288 for supported silt fence and ASTM D6461 table 1.

PRODUCT DATA SHEET WINFAB 77SF



PROPERTY	TEST METHOD	MARV ENGLISH	MARV METRIC
Tensile Strength (Grab)	ASTM D4632	100 x 100 lbs	445 x 445 N
Elongation (Grab)	ASTM D4632	15% x 15%	15% x 15%
Trapezoidal Tear Strength	ASTM D4533	50 x 50 lbs	322.4 x 322.4 N
CBR Puncture	ASTM D6241	250 lbs	1,112.5 N
UV Resistance (500 hrs)	ASTM D4355	80%	80%
Apparent Opening Size*	ASTM D4751	30 US Std. Sieve	0.60 mm
Permittivity	ASTM D4491	.1 sec ⁻¹	.1 sec ⁻¹
Water Flow Rate	ASTM D4491	8 gpm/ft ²	326 lpm/m ²

*Maximum Average Roll Valve

PROPERTY	TEST METHOD	TYPICAL ENGLISH	TYPICAL METRIC
Roll Dimensions	Measured	36 in x 3300 yds 36 in x Custom 42 in x 3300 yds 42 in x Custom 48 in x 3300 yds 48 in x Custom	.91 m x 3018 m .91 m x Custom 1.07 m x 3018 m 1.07 m x Custom 1.22 m x 3018 m 1.22 m x Custom

Disclaimer: WINFAB assumes no liability for the completeness or accuracy of this information or the ultimate use of this information. WINFAB disclaims any and all implied, expressed, or statutory standards, guarantees, or warranties. This includes without limitation any implied warranty as to merchantability or fitness for a particular purpose or arising from a course of dealing or usage of trade as to equipment, materials, or information furnished herewith. This document should not be construed as engineering advice. Always consult the project engineer for project specific requirements. The end user assumes sole responsibility for the use of this information and product. The property values listed above are subject to change without notice.

© 2018 WINFAB







GEOTEX® 200ST is a woven polypropylene geotextile containing heavy woven flat tape yarns and will meet the following Minimum Average Roll Values (MARV) when tested in accordance with the methods listed below. These characteristics make GEOTEX® 200ST ideal for the construction of embankments over soft soils, steepened slopes, and modular block and/or wrapped-face retaining walls. The geotextile is resistant to ultraviolet degradation and to biological and chemical environments normally found in soils.

GEOTEX® 200ST conforms to the property values listed below¹. Propex performs internal Manufacturing Quality Control (MQC) tests that have been accredited by the Geosynthetic Accreditation Institute – Laboratory Accreditation Program (GAI-LAP). This product is NTPEP tested for AASHTO standards.

		MARV ²		
PROPERTY	TEST METHOD	ENGLISH	METRIC	
MECHANICAL	·			
Grab Tensile Strength	ASTM D-4632	200 lbs	890 N	
Grab Elongation	ASTM D-4632	15%	15%	
CBR Puncture	ASTM D-6241	700 lbs	3114 N	
Trapezoidal Tear	ASTM D-4533	75 lbs	334 N	
ENDURANCE				
UV Resistance at 500 hrs	ASTM D-4355	70%	70%	
HYDRAULIC				
Apparent Opening Size (AOS) ³	ASTM D-4751	40 US Std. Sieve	0.425 mm	
Permittivity	ASTM D-4491	0.05 sec ⁻¹	0.05 sec ⁻¹	
Water Flow Rate	ASTM D-4491	4 gpm/ft ²	163 l/min/m ²	
		12.5 ft x 432 ft	3.81 m x 131.7 m	
ROLL SIZES ⁴		15.0 ft x 360 ft	4.57 m x 109.7 m	
		17.5 ft x 309 ft	5.33 m x 94.2 m	

NOTES:

1. The property values listed above are effective 12/17/2018 and are subject to change without notice.

2. Values shown are in weaker principal direction. Minimum average roll values (MARV) are calculated as the typical minus two standard deviations. Statistically, it yields a 97.7% degree of confidence that any samples taken from quality assurance testing will exceed the value reported. Values represent testing at time of manufacture.

3. Maximum average roll value.

4. Contact your local Territory Business Manager (TBM) for custom widths and colors. Lead times may vary depending on customer requirements and volume requested.



ENGINEERED EARTH SOLUTIONS[™]

www.propexglobal.com

Propex Operating Company, LLC · 4019 Industry Drive Chattanooga, TN 37416 · ph 800 621 1273 · ph 423 855 1466

ARMORMAX[®], PYRAMAT[®], LANDLOK[®], X3[®], PYRAWALL[®], SCOURLOK[®], GEOTEX[®], PETROMAT[®], PETROTAC[®], REFLECTEX[®], and GRIDPROTM are registered trademarks of Propex Operating Company, LLC.

This publication should not be construed as engineering advice. While information contained in this publication is accurate to the best of our knowledge, Propex does not warrant its accuracy or completeness. The ultimate customer and user of the products should assume sole responsibility for the final determination of the suitability of the information and the products for the contemplated and actual use. The only warranty made by Propex for its products is set forth in our product data sheets for the product, or such other written warranty as may be agreed by Propex and individual customers. Propex specifically disclaims all other warranties, express or implied, including without limitation, warranties of merchantability or fitness for a particular purpose, or arising from provision of samples, a course of dealing or usage of trade.





Solutions for your Environment"

Description

Recommended Applications

Development of Soils with Low Organic Matter (< 5%)

- Rapid Establishment and Sustained Growth of Vegetation
- Replacement of Costly or Difficult to Obtain Topsoil
- · Replacement of Compost, Peat, Manure and Other Sources of Organic Material

potential weed seeds and pathogens - prior to the introduction of soil building components.

 Typically Installed Beneath Hydraulically-applied and Rolled Erosion Control Products (HECPs and RECPs) as Growing Media.

ProGanics[™] Biotic Soil Media[™] (BSM[™]) is designed as an alternative to topsoil to accelerate development of depleted soils/substrates with low organic matter, low nutrient levels and limited biological activity. This Engineered Soil Media[™] (ESM[™]) helps unleash soils to their fullest potential for vegetative establishment and more effective erosion control. ProGanics is non-toxic with bark and wood fibers that have been phytosanitized to eliminate

Soil Building and Revegetation

Mix seed and specified Prescriptive Agronomic Formulations at recommended rates in approved hydraulic seeding/ mulching equipment when water has reached approximately 1/3 of the working capacity. Add ProGanics™ Biotic Soil Media at a rate of 100 pounds per 100 gallons of water (45 kg / 379 L) on hydraulic equipment with gear or positive displacement pumps and 75 pounds per 100 gallons of water(34 kg / 379 L) on centrifugal pumps while agitating; add fertilizer when the tank is approximately 3/4 full. Apply over properly prepared surfaces that are deemed geotechnically stable. Confirm specific material loading rates with equipment manufacturer.

Erosion Control Solution

Technical Data

Apply ProGanics as directed above being sure to include all Prescriptive Agronomic Formulations, fertilizer and seed at their recommended rates. Apply Flexterra[®] HP-FGM[™], ProMatrix[™] EFM[™], or RECP over ProGanics as directed by manufacturer's recommendation. Follow all manufacturer's product selection guidelines or go to www.ProfilePS3.com for assistance.

Physical Properties*	Test Method	Units	Tested Value
Organic Material	ASTM D586	%	≥ 94
Mass/Unit Area	ASTM D6566 ¹	g/m² (oz/yd²)	≥ 392 (11.6)
Ground Cover	ASTM D6567 ¹	%	≥ 99
Water Holding Capacity	ASTM D7367	%	≥ 900
рН	ASTM D1293	n/a	6.0 ± 1.0
C:N Ratio	ASTM E1508 & EPA Method 1687	n/a	50:1 ± 10
Material Color	Observed	n/a	Brown
Performance Properties*	Test Method	Units	Tested Value
Cover Factor ²	Large Scale ^{4,5}	n/a	≤ 0.01
Percent Effectiveness ³	Large Scale ^{4,5}	%	≥ 99
Vegetation Establishment	ASTM D7322 ¹	%	≥ 850
Environmental Properties*	Test Method	Units	Tested Value
Ecotoxicity	EPA 2021.0	%	48-hr LC ₅₀ > 100%
Biodegradability	ASTM D5338	n/a	Yes
EPA 503 Metal Pass/Fail ⁶	EPA 503 Metal Limits	Pass/Fail	Pass
Pathogen Reduction	40 CFR 503 Class A Compost	Pass/Fail	Pass
Product Composition			Typical Value
Thermally Processed Bark and W (within a pressurized vessel)	ood Fibers ⁷		89%
Proprietary blend of Polysaccharic Extract, Humic Acid, Endomycorr			11%
Moisture Content			12%
Hydraulic Erosion Control Products, 2. Cover Factor is calculated conducted at Litab Water Research Laboratory. For specific testing	0 Hograms/hectare) under laboratory conditions. 1. ASTM test methods dev as sol loss raio of treade surface versus an unteredet contol surface, 3. % information please contact a Profile technical service representative at 800- ding per acre (3.300 klograms/hectare) over Proclamics at an application of d to a temperature greater than 380 degrees Fahrenheit (193 degrees Celsiu	Effectiveness = One minus Cover F 508-8681 or +1-847-215-1144 5 P	actor multiplied by 100%. 4 Large scale testing
Properties	Test Method	Units	Nominal Value
Bag Weight	Scale	kg (l b)	22.7 (50)
Bags per Pallet	Observed	#	40

Packaging Data

Profile Products

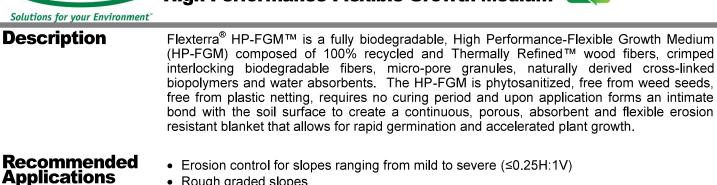
750 Lake Cook Road, Ste. 440 Buffalo Grove, IL 60089 800-508-8681 or +1-847-215-1144 www.profileproducts.com

To the best of our knowledge, the information contained herein is accurate. However, Profile Products cannot assume any liability whatsoever for the accuracy or completeness thereof. Final determination of the suitability of any information or material for the use contemplated, of its manner of use and whether the suggested use infringes any patents is the sole responsibility of the user. Profile Products 2019©

UV and weather-resistant plastic bags. Pallets are weather-proof stretch wrapped with UV resistant pallet cover



Profile)Flexterra[®] HP-FGM[™] GREEN DESIGN ENGINEERING" EARTH-FRIENDLY SOLUTIONS **High Performance Flexible Growth Medium** FOR SUSTAINABLE RESULT



- Rough graded slopes
- Superior performance over rolled erosion control blankets
- Enhancement of vegetation establishment
- Ideal infill material to create the GreenArmor™ System •

Technical Data

Physical Properties*	Test Method	Units	Tested Value
Mass/Unit Area	ASTM D6566 ¹	g/m² (oz/yd²)	≥ 390 (11.6)
Thickness	ASTM D6525 ¹	mm (in)	≥ 5.6 (0.22)
Ground Cover	ASTM D6567 ¹	%	≥ 99
Water Holding Capacity	ASTM D7367	%	≥ 1,700
Material Color	Observed	n/a	Green
Performance Properties*	Test Method	Units	Tested Value
Cover Factor ²	Large Scale⁴	n/a	≤ 0.01
Percent Effectiveness ³	Large Scale ⁴	%	≥ 99
Cure Time	Observed	hours	0 - 2
Vegetation Establishment	ASTM D7322 ¹	%	≥ 800
Functional Longevity ⁵	ASTM D5338	months	≤ 18
Environmental Properties*	Test Method	Units	Tested Value
Ecotoxicity	EPA 2021.0	%	48-hr LC ₅₀ > 100%
Effluent Turbidity	Large Scale ⁴	NTU	< 250
Biodegradability	ASTM D5338	n/a	Yes
Product Composition			Typical Value
Thermally Processed Wood Fi	· · ·	,	80 %
Wetting Agents-including high- rides, cross-linked biopolymers			10 %
Crimped, Biodegradable Inter	locking Fibers		5 %
Micro-Pore Granules			5 %
* When uniformly applied at a rate of 3500 pounds per products that have been modified to accommodate Hydrau surface. 3. % Effectiveness = One minus Cover Factor n please contact a Profile technical service representative a that a material can be anticipated to provide erosion cont temperature, moisture, light conditions, soils, biological at Fahrenheit (193 degrees Celsius) for 5 minutes at a pressu	Ilic Erosion Control Products. 2. Co Iultiplied by 100%. 4. Large scale t 866-325-6262 or +1-847-215-1144 rol and agronomic benefits as influe tivity, vegetative establishment and	over Factor is calculated as soil loss n testing conducted at Utah Water Res 4. 5. Functional Longevity is the estir enced by composition, as well as site 1 other environmental factors. 6. He	atio of treated surface versus an untreated control evench Laboratory. For specific testing information mated time period, based upon field observations, -specific conditions, including; but not limited to – eated to a temperature greater than 380 degrees

Packaging Data

Properties	Test Method	Units	Nominal Value
Bag Weight	Scale	kg (lb)	22.7 (50)
Bags per Pallet	Observed	#	40
IV and weather resistant plastic hage. Pallets are weather proof stratch wrapped with IV resistant pallet cover			

UV and weather-resistant plastic bags. Pallets are weather-proof stretch wrapped with UV resistant pallet cover

Profile Products

750 Lake Cook Road, Ste. 440 Buffalo Grove, IL 60089 800-508-8681 or +1-847-215-1144 www.profileproducts.com

To the best of our knowledge, the information contained herein is accurate. However, Profile Products cannot assume any liability whatsoever for the accuracy or completeness thereof. Final determination of the suitability of any information or material for the use contemplated, of its manner of use and whether the suggested use infringes any patents is the sole responsibility of the user. Profile Products 2017 $^{\odot}$

Appendix C

Product Photographs





Photograph 1: Standard silt fencing



Photograph 2: Super silt fencing

Photographs courtesy of Google Images



TCH-007

2923 S. Tryon Street, Suite 100 CHARLOTTE , NC 28203 704.586.0007(p) 704.586.0373(f)

828 MARTIN LUTHER KING JR. BLVD PROPERTY CHAPEL HILL, NORTH CAROLINA