

# Independent Senior Housing Special Use Permit Planned Development-Housing 2217 Homestead Road

April 10, 2019

# Recommendation

# That the Council

- Receive evidence, enter documents into the record; and close the Public Hearing;
- Consider adoption R-5: Revised Resolution A, approving the Special Use Permit.

#### **2217 Homestead Road**

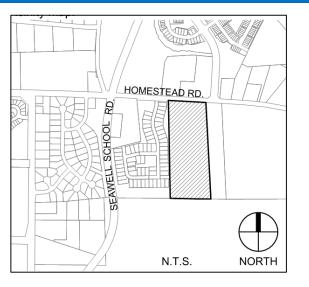
# **Special Use Permit Findings**

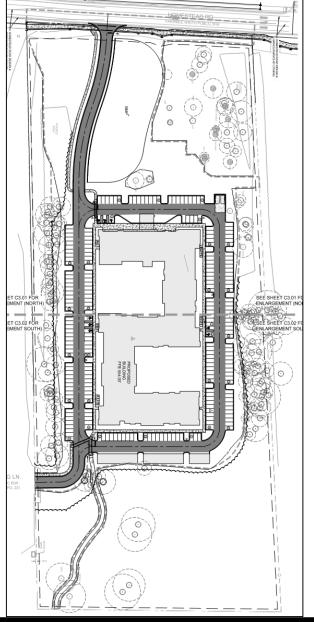
- Maintain or promote public health, safety, and welfare;
- 2) Comply with ordinance regulations;
- Maintain or enhances contiguous property or is a public necessity; and
- 4) Meets goals of Comprehensive Plan.

#### **2217 Homestead Road**



### 2217 Homestead Road





#### <u>Overview</u>

- Proposed Age-Restricted Multi-Family residential development;
- 198 units;
- 17.1 acres;
- 232 289 parking spaces;
- Modifications to bicycle parking standards (minimum of 38).

Modifications to Revised Resolution A:

- 3. Affordable Housing On-Site
- 5. Affordable Housing Plan/Performance Agreement
- 13. Kipling Lane Connection
- 14. Greenway Connection
- 15. Deferred Parking
- 16. Traffic Calming Devices
- 17. Development Update
- 21. Recreation Area
- 22. Building Permit Fees
- 23. Solar Conduit

### 3. Affordable Housing

- 10% affordable (20) units;
- 60% AMI:
  - Family of 1 = \$33,900;
  - Family of 2 = \$38,700;
- 30 year period of affordability.

	$\vdash$
	LL
$1_\odot$	$\triangleleft$
ШĽ	
	$\square$

### 5. Affordable Housing Plan/Performance Agreement

- The affordable units will be undesignated;
- No distinction between the affordable and market rate units;
- Households earning no more than 60% AMI.







RA





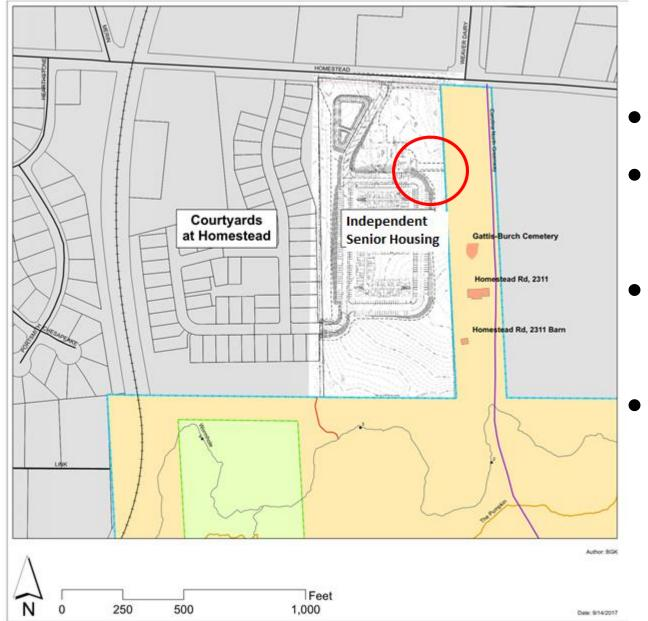


- Extension of Kipling Lane;
- One-way street;
- Appropriate signage as required shall be installed.





### **14. Greenway Connection**



- Construct a sidewalk;
- Near the proposed sewer easement;
- Design details to be approved;
  Subject to the UNC-CH's approval.

#### **15. Deferred Parking**



- Minimum of 232 parking spaces;
- Maximum of 289 parking spaces;
- Deferred parking spaces.

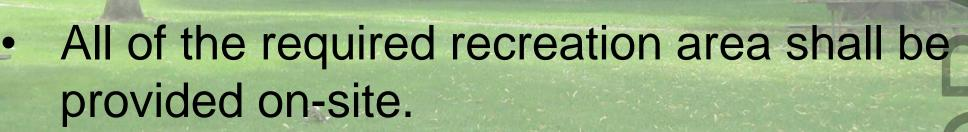
#### **16. Traffic Calming Devices**

- Crosswalks with a change of texture;
- Located on western driveway;
- Design details and plans to be approved.

### **17. Development Update**


- Report to the Town Council, one year following occupancy;
- Detailing impacts of the connection and identify any potential next steps;
- Information on bicycle and vehicle parking demands.

#### **21. Recreation Area**



• No recreation payment-in-lieu is required.

#### 22. Building Permit Fees



Building permit fees for the project capped at \$10,000.

#### 23. Solar Conduit

- No roof solar units required;
- Conduit to be installed for future solar units.



# Recommendation

# That the Council

- Receive evidence, enter documents into the record; and close the Public Hearing;
- Consider adoption R-5: Revised Resolution A, approving the Special Use Permit