

### Greene Tract Considerations

### Council Update February 20, 2019

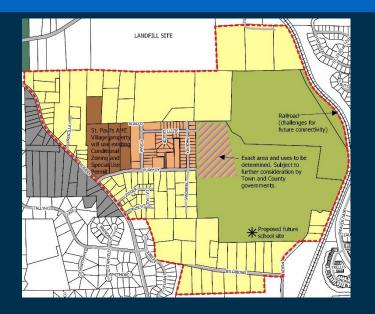






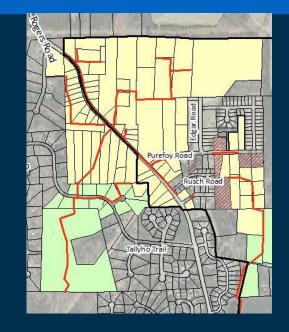


### **Ongoing Rogers Road Projects**



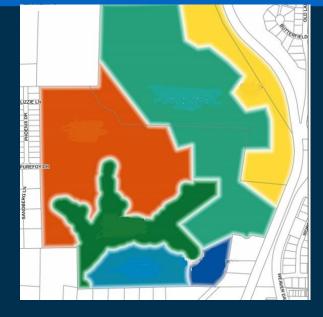
### Zoning Initiative

Key to implementation of *Mapping Our Community's Future* 



### **Sewer Construction**

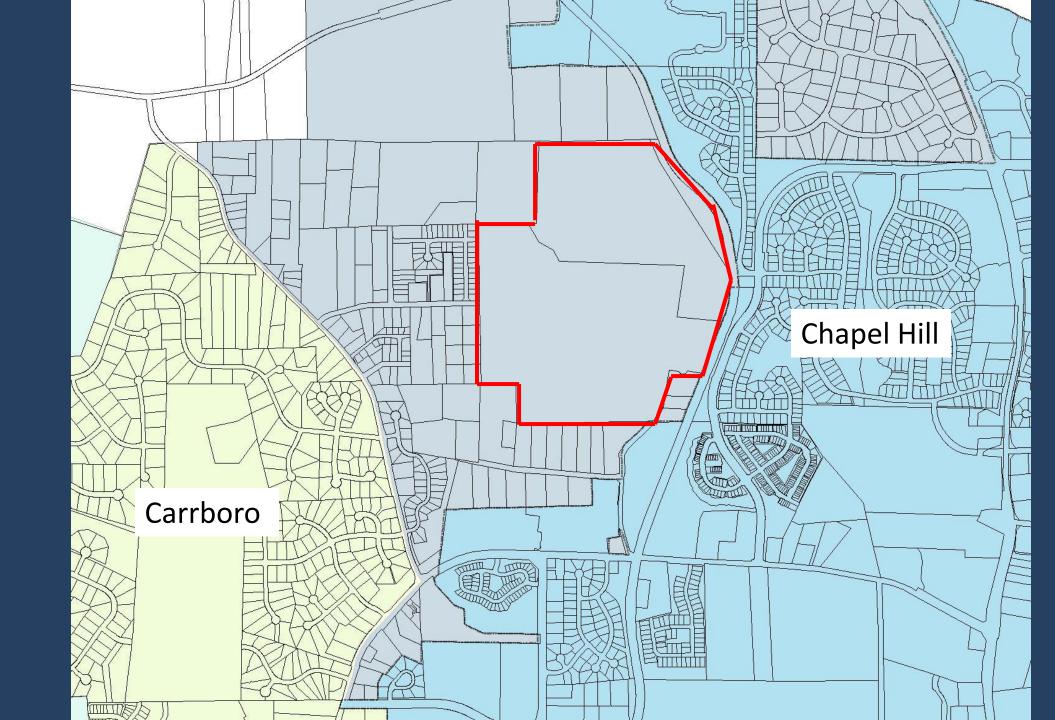
Expected to increase development interest



### **Greene Tract**

Future use of site owned by County and Towns

## Locator Map



### **CURRENT STATUS**

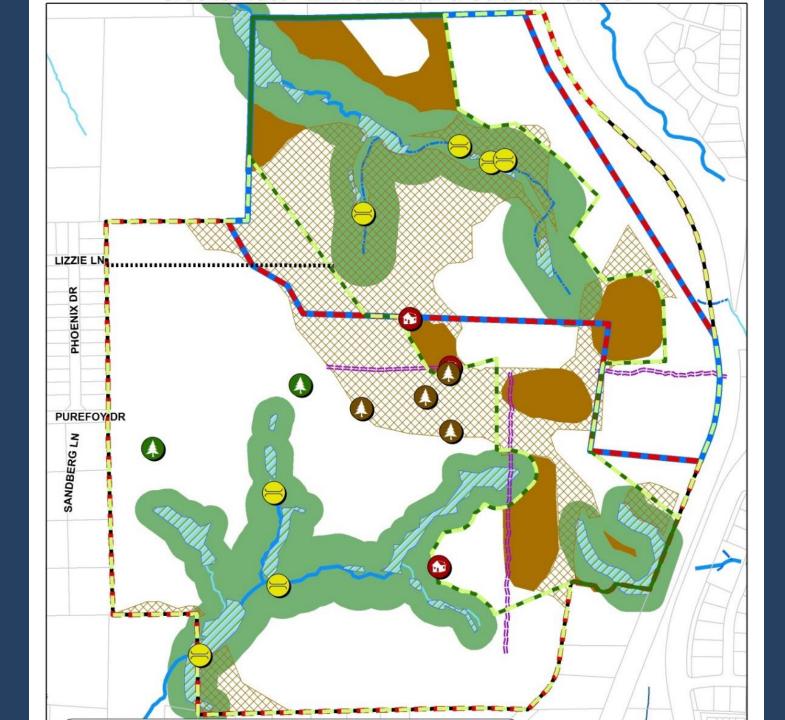
January 29, 2019 – Assembly of Governments February 12, 2019 – Carrboro Board of Aldermen February 19, 2019 – Orange County Commissioners February 20, 2019 – Chapel Hill Town Council

2019 – begin Greene Tract Master Planning

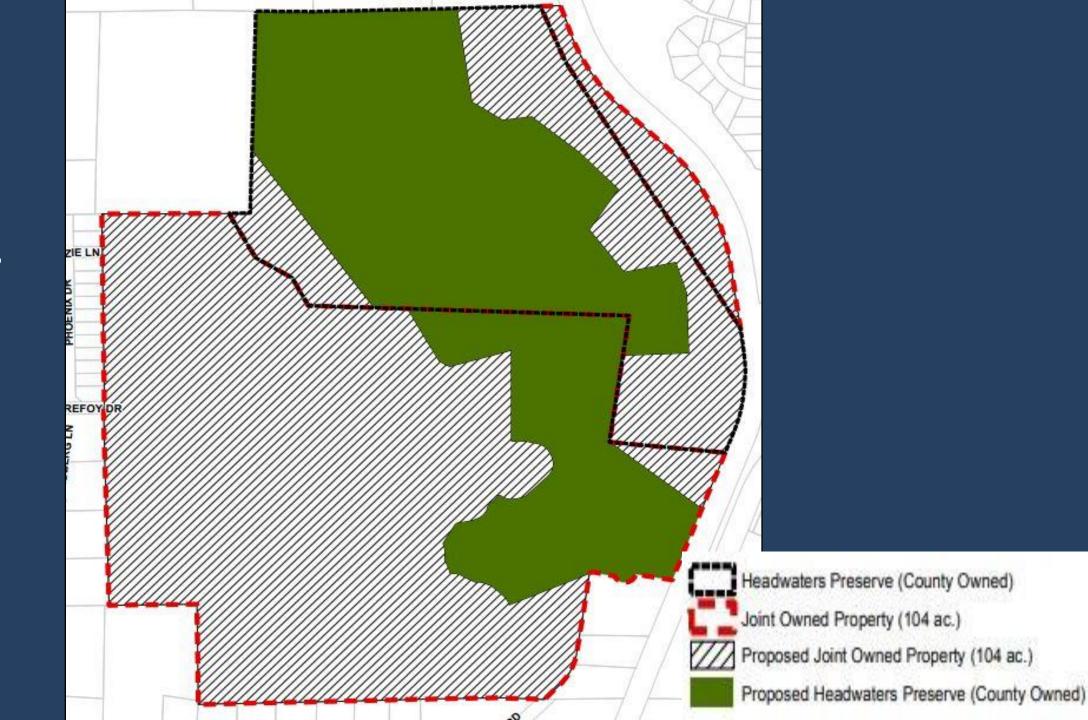
## Greene Tract



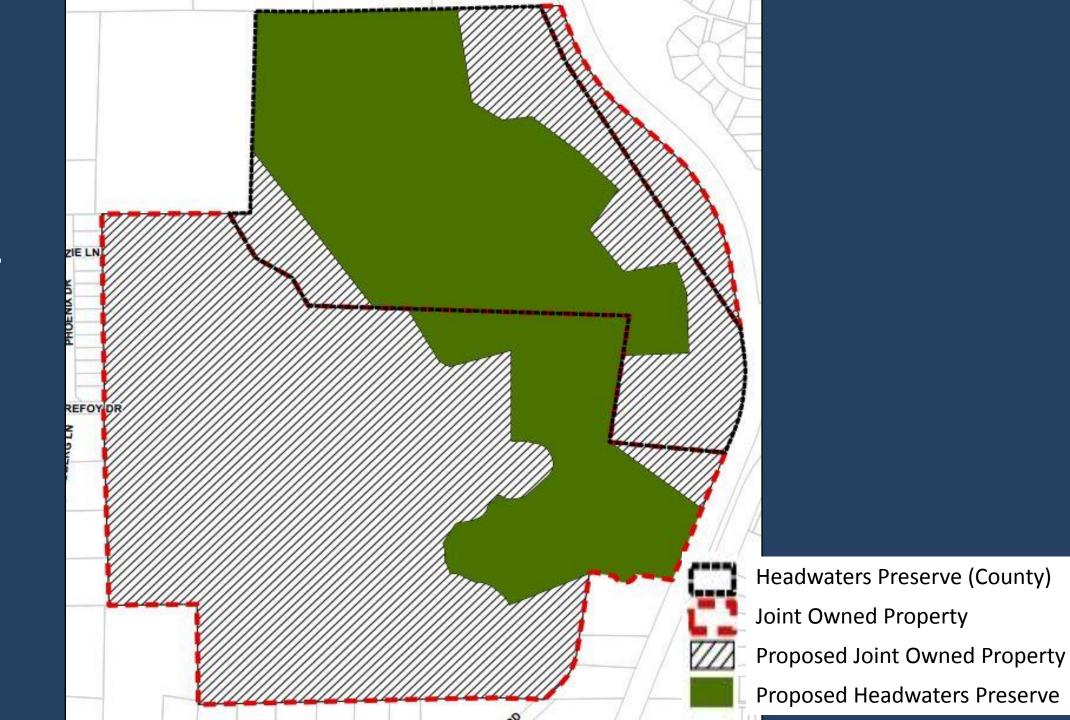
# Environmental Scan



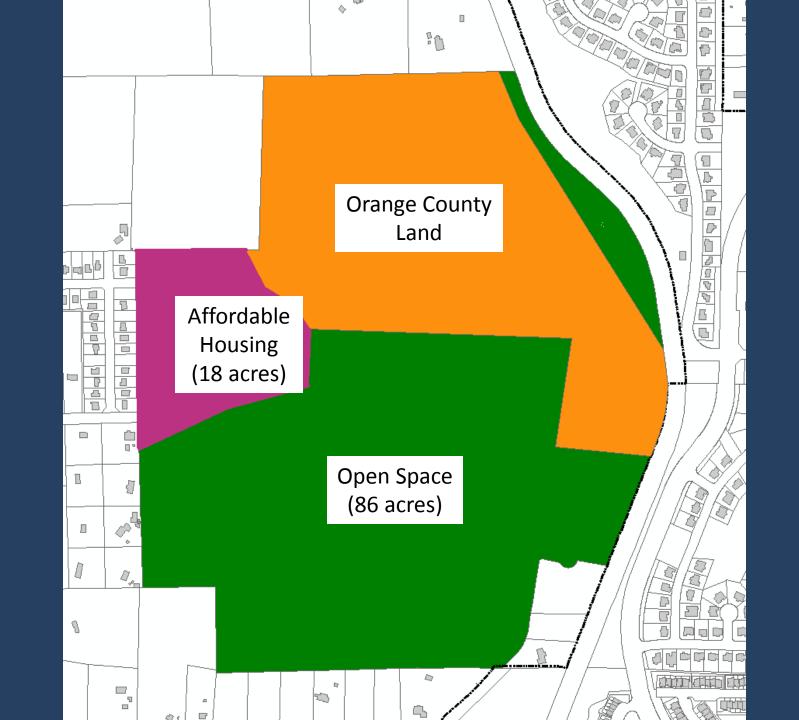
## Proposed revision to boundary

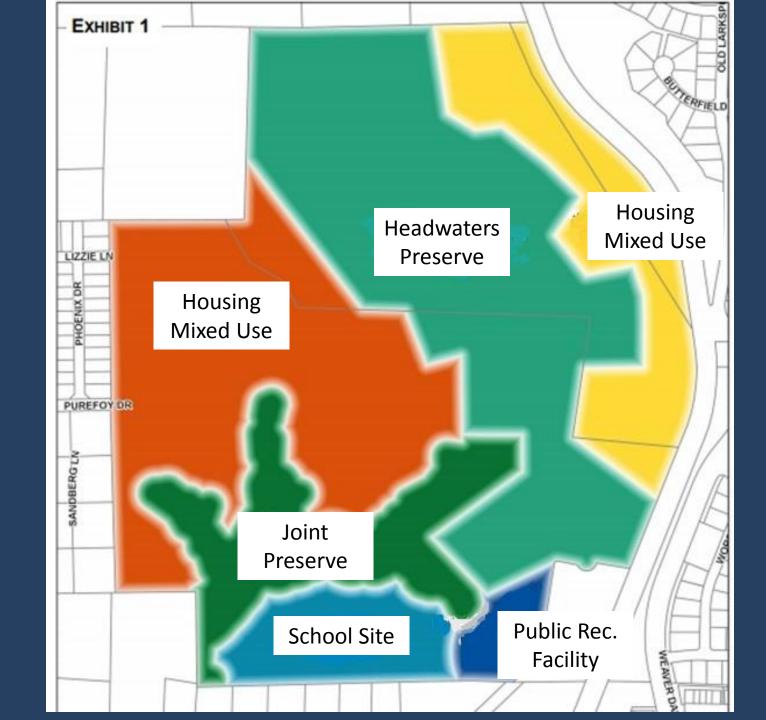


## Proposed revision to boundary



## 2002 Resolution





### **Greene Tract**

Potential Development

Total	164 acres
Headwaters Tract	60 acres
Stream buffers	21 acres
School	11 acres
Remaining	72 acres

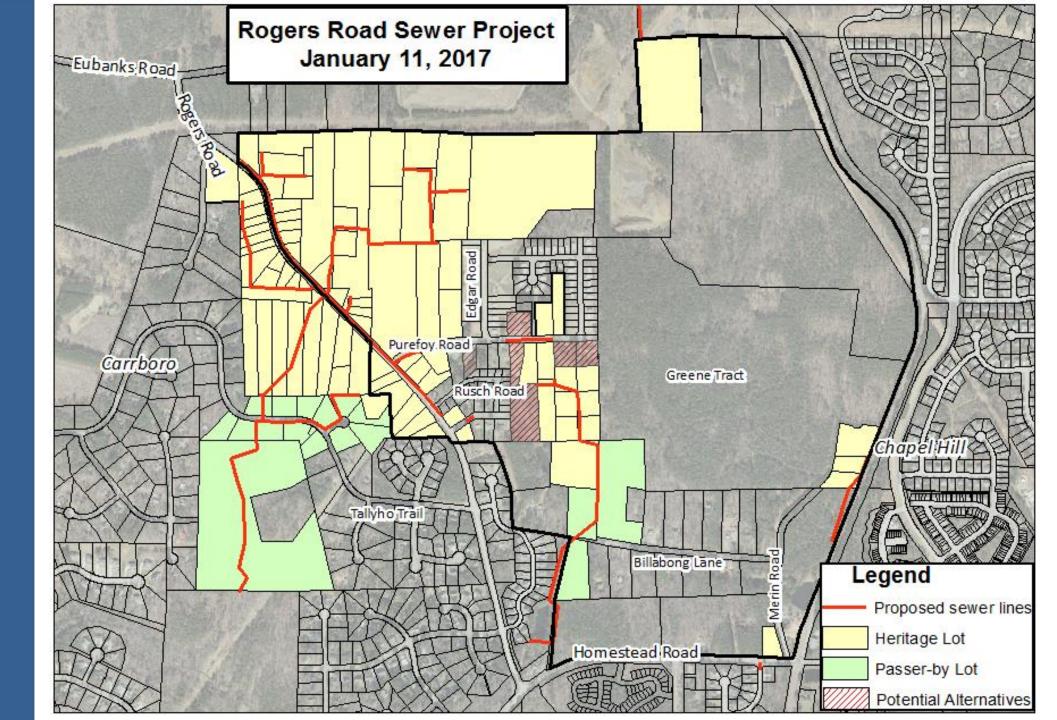
### WHAT'S NEXT

- Recombination survey for Greene Tract;
- Hold community input meetings;
- Draft land uses and development strategies;
- Begin Master Planning Process.

### HISTORY

1972 – Landfill opens on Eubanks Road 1984 – Greene Tract purchased 2002 – Greene Tract Resolution adopted <u>2013 – Landfill officially closes</u> 2014 – Community Center construction begins 2016 – Completion of Mapping our Community Report 2017 – Rogers Road sewer work begins 2019 – Rogers Road sewer completed 2019 – Rogers Road zoning proposal

### Lines Construction **Rogers Road Sewer** Under



### Mapping our Community's Future

Retain families who have lived here for decades/ generations

Connect us with each other and the larger community

Preserve socioeconomic and cultural diversity for the future

Respect the physical/natural character of the neighborhood