

# Rogers Road Zoning Initiative

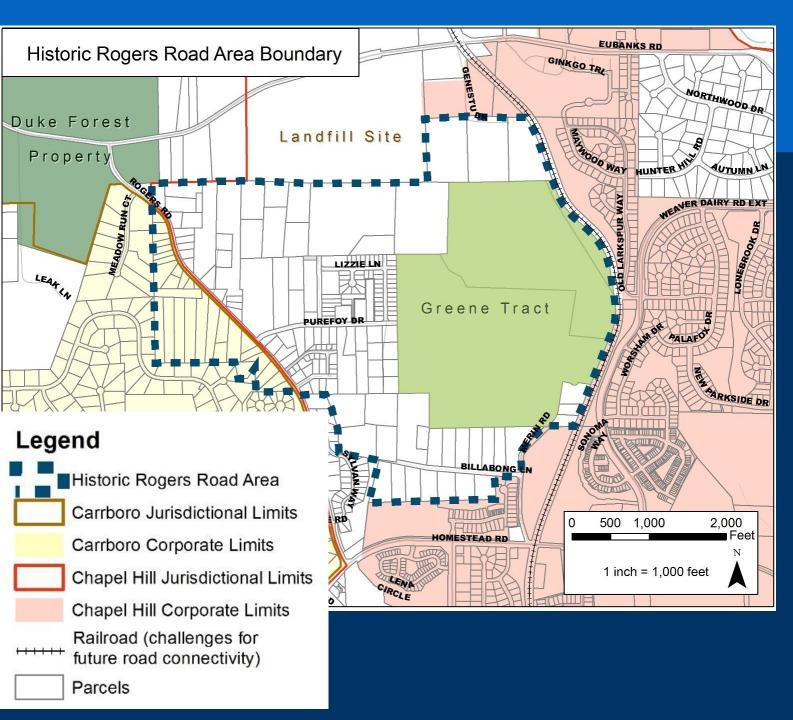
#### Council Update February 20, 2019











#### **Study Area**

- Northwest Chapel Hill / Northern Carrboro
- Settlement dates back to 1700's
- Adjacent to former landfill site

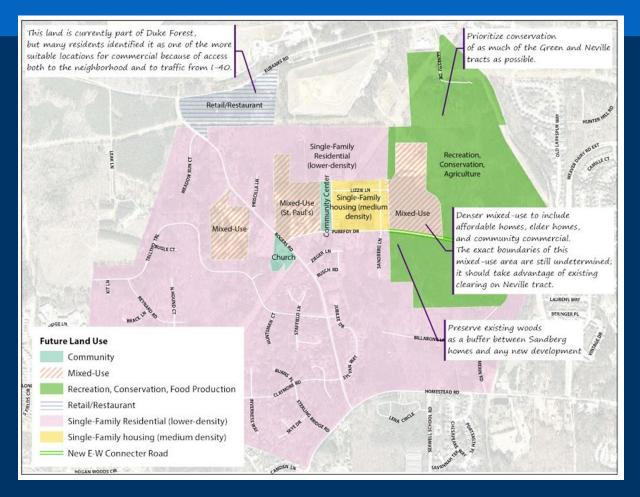
#### **Community Planning**



Rogers Road: Mapping our Community's Future

MAY 2016

The compilation of an intensive 9 month planning effort with community stakeholders to create a shared vision for Rogers Road development for the next 10 years & beyond



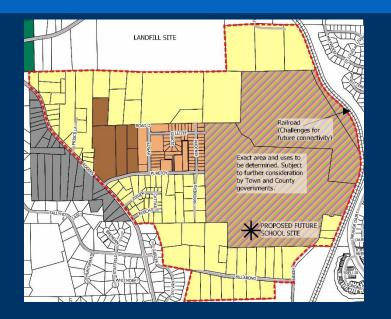
Mapping Our Community's Future, 2016 Land Use Map

#### **Special Planning Initiatives**

PROJECT			FY16			FY17				FY18			FY19			
	STATUS	CONTRACT	Ql	Q2	Q3	Q4	Q1	Q2	Q3	Q4	Q1	Q2	Q3	Q4	Q1	Q2
LUMO Sign Ordinance Update	Complete		•			1	2	•								
E/F Walkability Standards	Complete	\$36,630		<u>.</u>			Orig •	ginal	,							
West Rosemary Street Development Guide	Complete	\$84,160							+							
Mobility and Connectivity Plan	Adopted	\$132,000					•—									
E/F Transportation Impact Analysis	Complete	\$195,840					•				-					
Downtown 2020 Work Plan Implementation <sup>1</sup>	In process	\$14,650 to date					•							<b></b> ,		
Station Area Planning	In process	FTA grant							•					•		
Blue Hill Design Guidelines	Complete	\$129,155								+					_	
Downtown Circulation and Parking Study	In process	\$55.690 - Phs. 1. 2														
Greene Tract/Rogers Road	Underway	\$62,755											←			
Land Use Review and LUMO Re-write	Underway							- 		•						-
Downtown Design Guidelines	Planned														TBD -	
NOTE 1: Downtown 2020 Work Plan Implementation includes alleyways, on-street dining, lighting improvements, public realm experiments, parking mgt. experiments, etc.																



#### **Ongoing Rogers Road Projects**



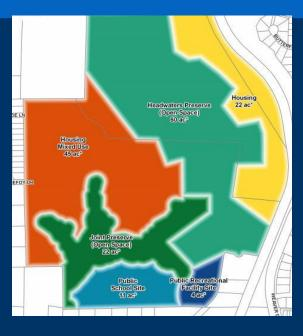
Zoning Initiative

Key to implementation of *Mapping Our Community's Future* 



#### **Sewer Construction**

Expected to increase development interest



#### **Greene Tract**

Future use of site owned by County and Towns (next Discussion item)

#### **Staff Recommendation**

- Receive update presentation on Zoning Initiative
- Questions and comments

Council Public Hearing tentatively scheduled for April 17, 2019

HISTORIC ROGERS ROAD NEIGHBORHOOD

## Chapel Hill Town Council Update

FEBRUARY 20, 2019





ZONING FOR A STRONG AND CONNECTED NEIGHBORHOOD



## AGENDA

- Project summary
- Goals
- Timeline
- Draft recommendations
- Public engagement
- Next steps



Rogers Road: Mapping our Community's Future

The compilation of an intensive 9 month planning effort with community stakeholders to create a shared vision for Rogers Road development for the next 10 years & beyond

#### PROJECT SUMMARY

**GOAL:** Develop appropriate zoning standards for the Rogers Road neighborhood – keep what you love, add what you need.

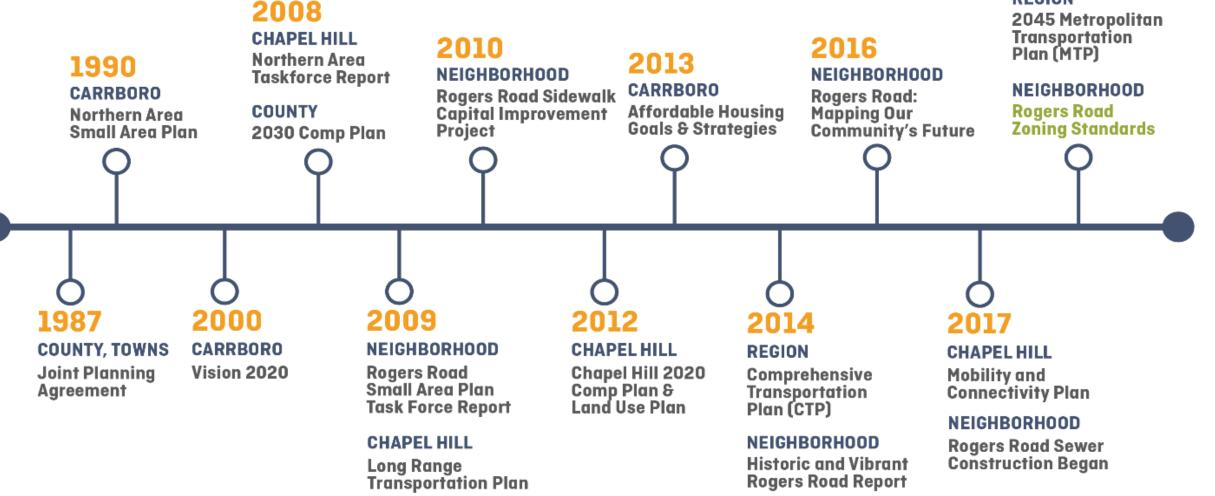
### PROJECT SUMMARY

HOW? By reviewing existing plans and policies that affect Rogers Road; conducting a market analysis; and identifying challenges and opportunities

### PROJECT SUMMARY

AND engaging the community and using the neighborhood's collective knowledge and interests to create appropriate standards.

#### NEIGHBORHOOD PLANNING HISTORY



2018

REGION

CHAPEL HILL Short Range

**Transportation Plan** 

#### CARRBORO

Comprehensive Bike Plan

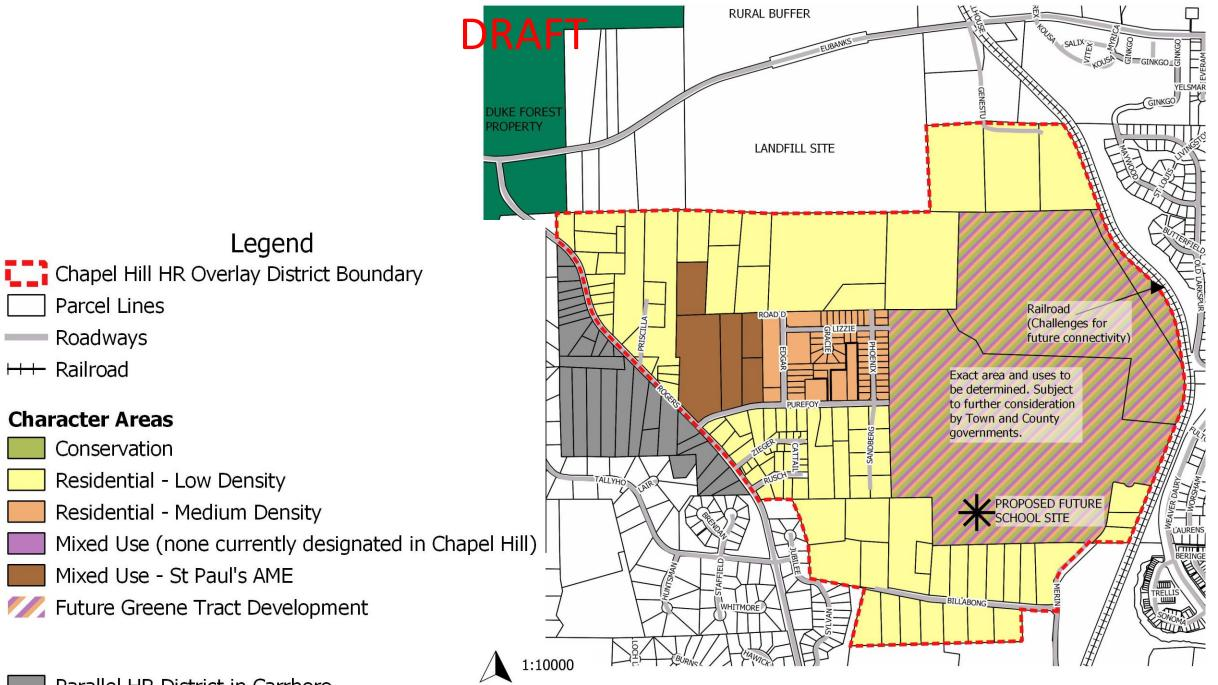
Page 140 of packet



## PROJECT TIMELINE

	SEP 2018	ОСТ	NOV	DEC	JAN 2019	FEB	MAR	APR	MAY	JUN
Project kick off										
Work products										
Community Meetings										
Board & council review										

Page 142 of packet



Parallel HR District in Carrboro

# DRAFT RECOMMENDATIONS

- Establish the Historic Rogers Road Neighborhood Zoning District
- Define neighborhood "character areas"
- Identify and define new mixed-use areas
- Preserve character of Rogers Road Corridor





## DRAFT RECOMMENDATIONS

- Expand housing choice
- Support a wider range of homebased businesses
- Improve neighborhood connectivity





# MIXED USE IN THE DISTRICT (Carrboro)

- Not intended to be high intensity commercial or retail areas
- No "destination retail"





# MIXED USE IN THE DISTRICT (Carrboro)

- GOAL: Support residents' desires for expanding economic opportunities
  - Home-based businesses
  - Neighborhood-based services
  - Neighborhood amenities





## SUMMARY: PUBLIC ENGAGEMENT

#### **MEETINGS**:


- October 30, 2018
- November 15, 2018 (business analysis)
- November 29, 2018
- January 24, 2019
- March 14, 2019 (UPCOMING)



## SUMMARY: PUBLIC ENGAGEMENT

#### **MATERIALS:**

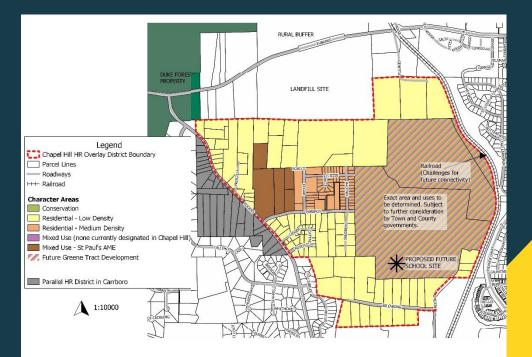
- Zoning 101 poster series
- Zoning Glossary
- Vision Book



TURNOUT: Between 15 and 35 residents/stakeholders at each session

## NEXT STEPS

 February
Develop Historic Rogers Road Neighborhood (HR) District <u>draft</u> ordinance and map



## NEXT STEPS

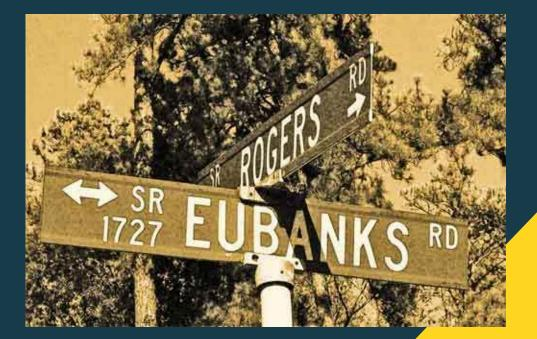
#### March 14:

- Community meeting #4
- Drop-in session for residents and stakeholders
- Project team available to review and "translate" draft ordinance



## NEXT STEPS

March – May: Zoning recommendations go to both Chapel Hill and Carrboro for consideration of adoption



#### **Staff Recommendation**

- Receive update presentation on Zoning Initiative
- Questions and comments

Council Public Hearing tentatively scheduled for April 17, 2019