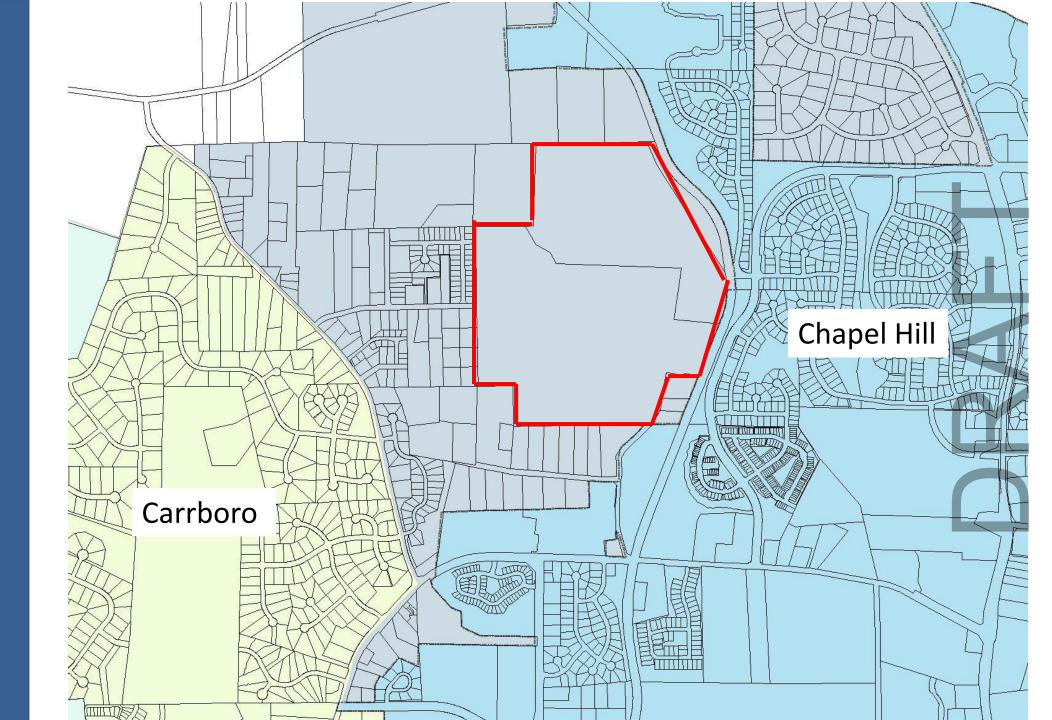




#### Greene Tract Considerations

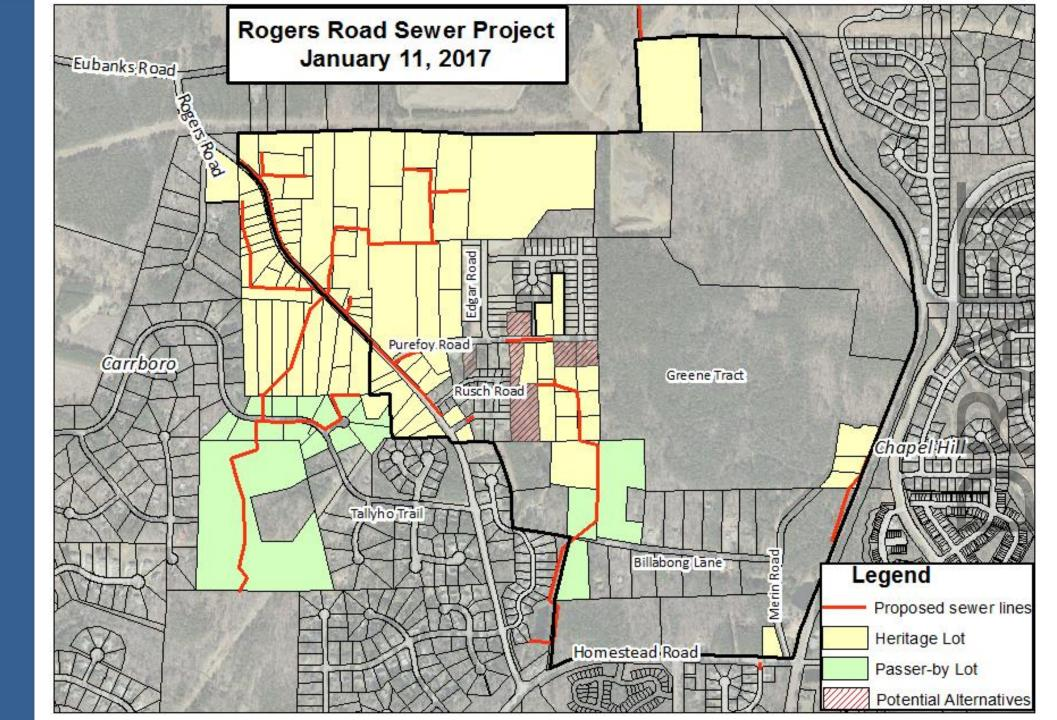
### Locator Map



#### HISTORY

- 1972 Landfill opens on Eubanks Road
- 1984 Greene Tract purchased
- 2002 Greene Tract Resolution adopted
- 2013 Landfill officially closes
- 2014 Community Center construction begins
- 2016 Completion of Mapping our Community Report
- 2017 Rogers Road sewer work begins
- 2019 Rogers Road sewer completed
- 2019 Rogers Road zoning proposal

### Lines Construction **Rogers Road Sewer** Under



#### Mapping our Community's Future

Retain families who have lived here for decades/ generations

Connect us with each other and the larger community

Preserve socioeconomic and cultural diversity for the future

Respect the physical/natural character of the neighborhood

#### WHERE WE'RE AT

February 19, 2019 – Board of County Commissioners February 19, 2019 – Carrboro Aldermen February 20, 2019 – Chapel Hill Council

Spring 2019 – Chapel Hill and Carrboro consider zoning proposal

Fall 2019 – Draft RFQ for development proposals

#### **ORANGE COUNTY COMMISSIONERS**

**Recommendations**:

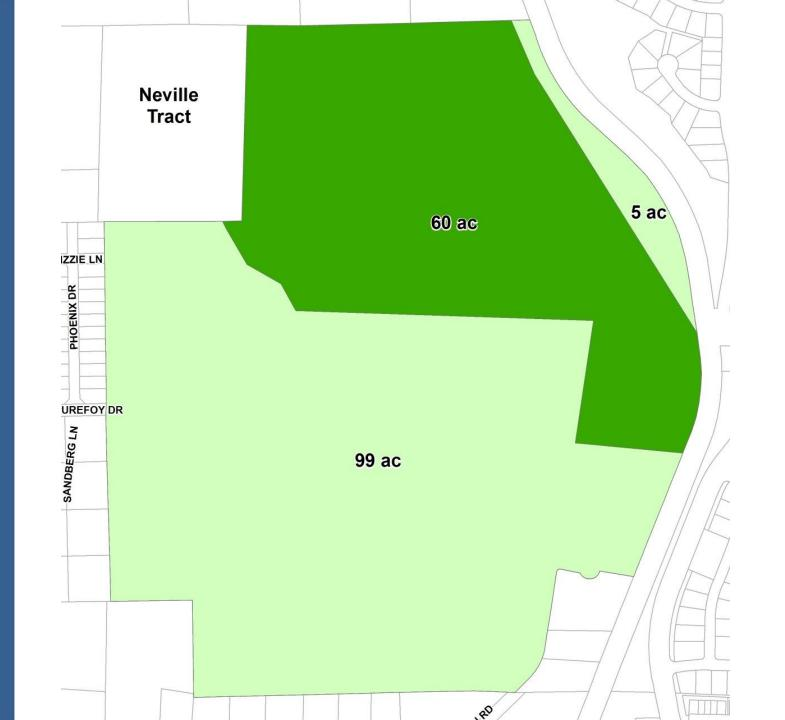
DRAFI

#### **CARRBORO ALDERMEN**

**Recommendations**:

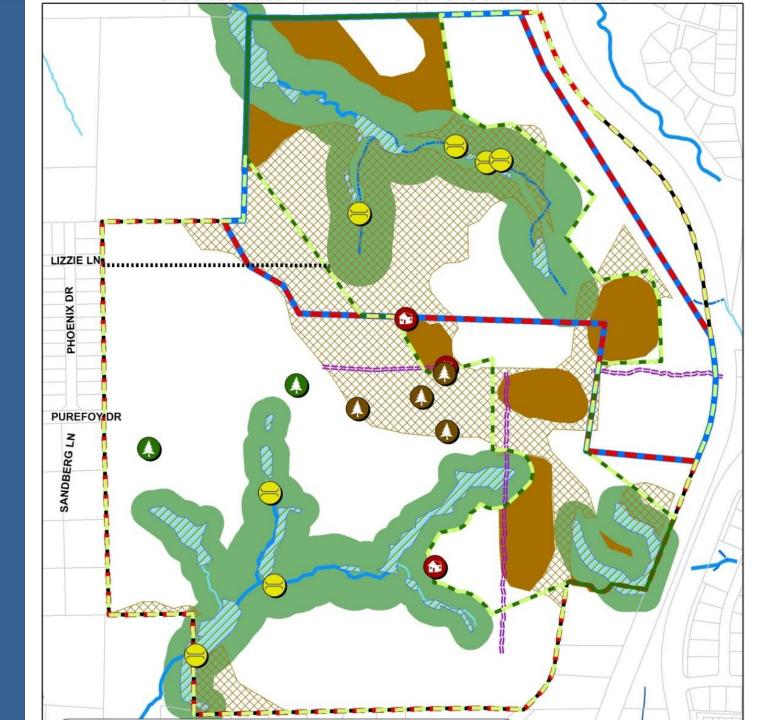
DRAFI

## Greene Tract



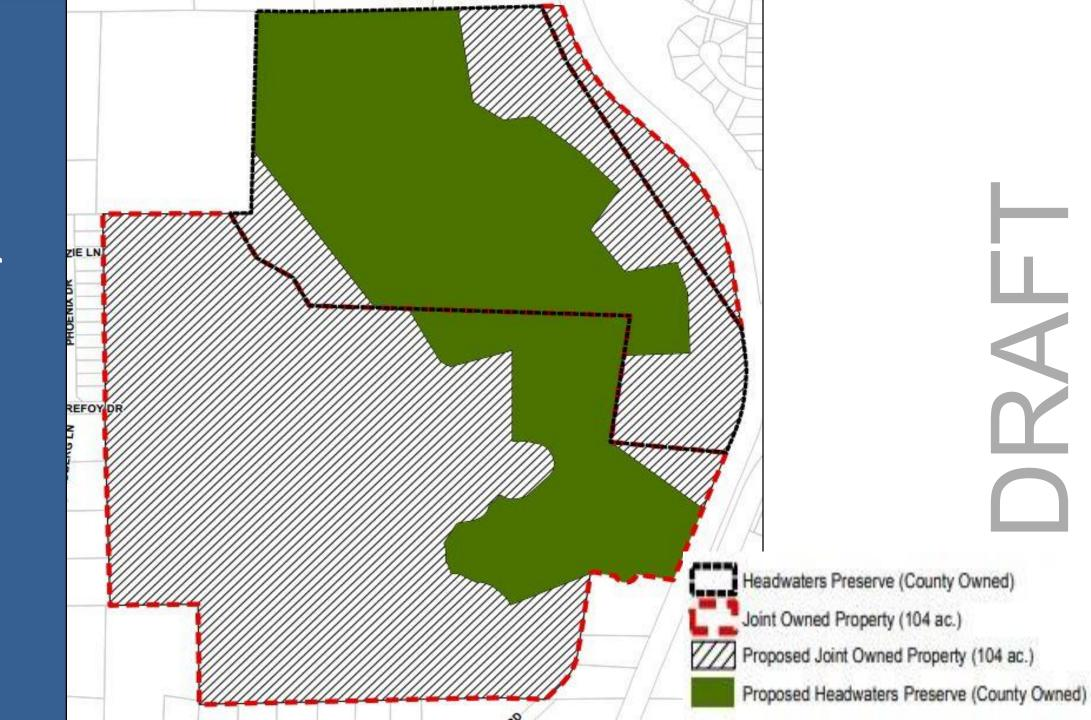
D R A F

# Environmental Scan

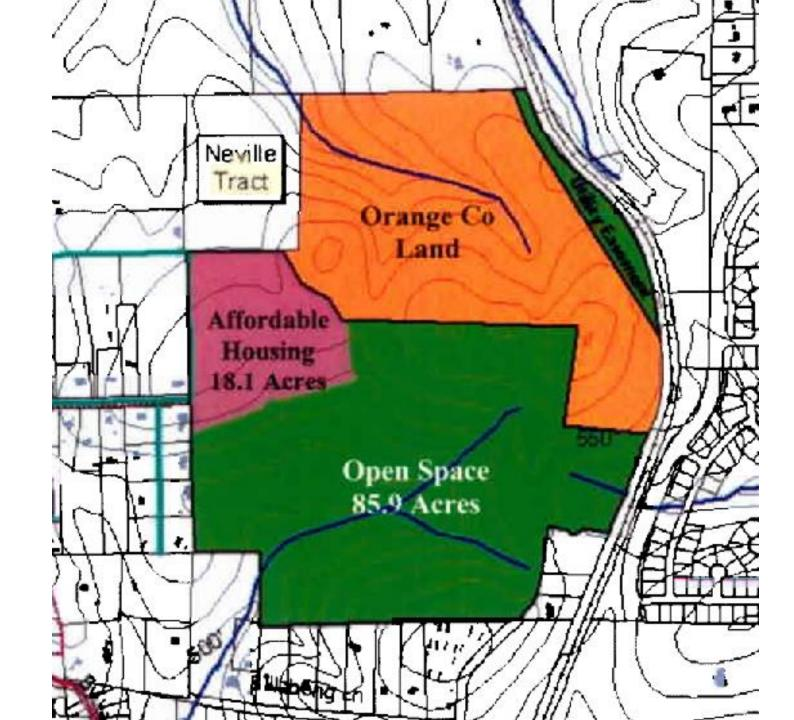


DRAF

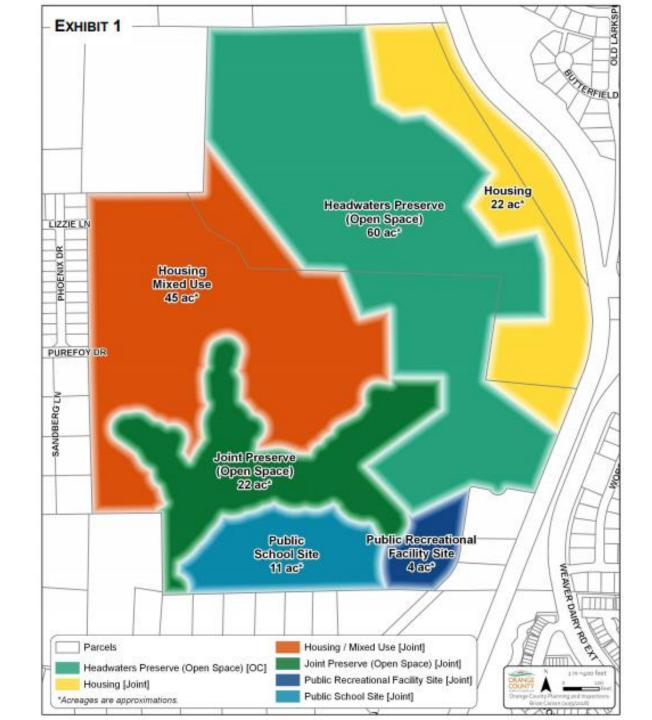
### Proposed revision to boundary



## 2002 Resolution



D R A F I Proposed 2019 Resolution





Total	164 acres
Headwaters Tract	60 acres
Stream buffers	21 acres
School	11 acres
Remaining	72 acres

DRAFT

#### WHAT'S NEXT

- Draft and process a recombination survey for Greene Tract;
- Hold community input meeting;
- Draft land uses and development strategies;
- Draft RFQ for potential development.