

## Independent Senior Housing

Town Of Chapel Hill Town Council

### **Re-Zoning Request**

- 1. Project Overview
- 2. Rezoning Comments
- 3. Inclusionary Zoning

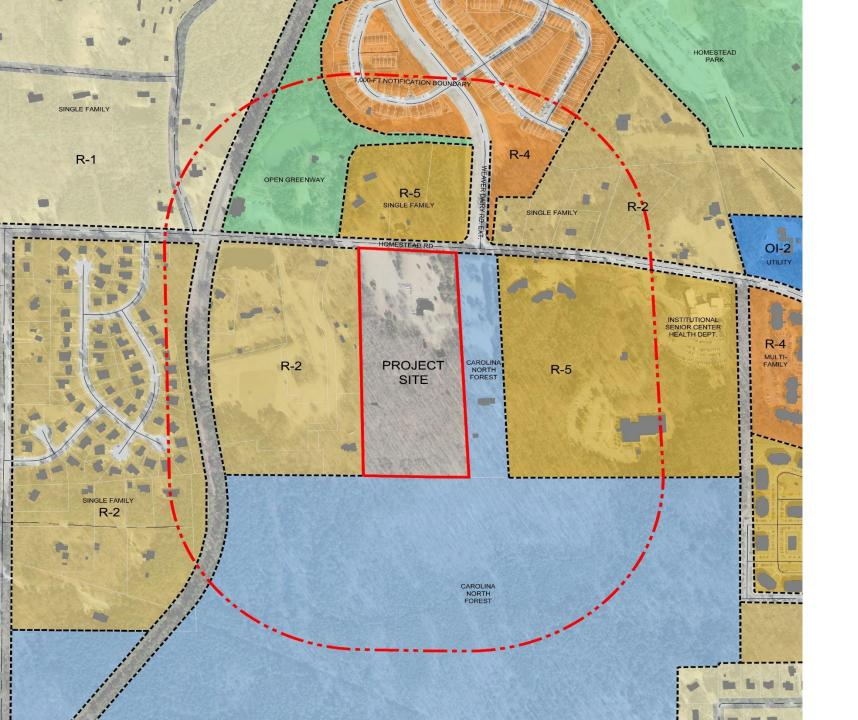
### **Special Use Permit**

- 4. Transportation
- 5. Site Layout and Buffering
- 6. Stormwater
- 7. Recreation



**Surrounding Uses** 

**Surrounding Densities** 



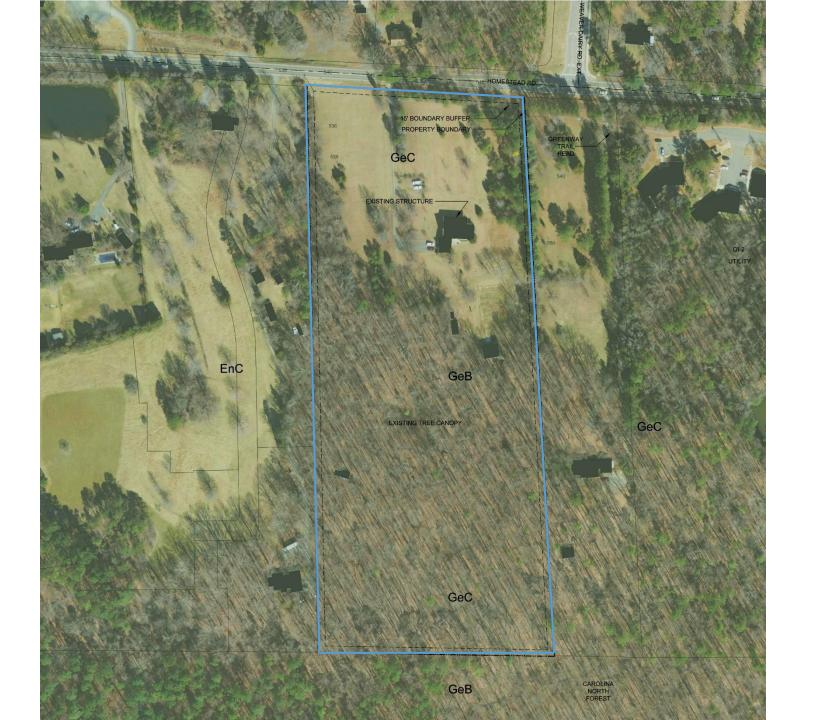
Project site surrounded by current R-5 and R-2 zoning.

Adjacent to UNC Carolina North Entry

Across Homestead Road from proposed mixed use project

Retirement – Senior Living – residential as adjoining neighbor

R-**5** Zoning Proposed – Age Restricted Apartments



### **Existing Features**

Mostly Hardwood Tree Cover

Open Area at Existing Dwelling

Pine buffer with Greenway Entry

# **Rezoning Request**

## 1. Project Overview

**198 Age Restricted Rental Apartments** 

Amenities and Design for a specific demographic

Community need for rental housing for this population segment

Allows aging in place - social network - contributions to the community

Allows Chapel Hill to maintain a diversity of ages and income levels through moderately priced rental housing

Not health related 55+ housing

## 1. Project Overview

### Reduced impact on traffic generation - HNTB TIA

Zoned R-2 4units/Acre = 60 single family – ITE Rate .99 = Base 59.4

Zoned R-5 12units/Acre = 190 Senior Housing — ITE Rate .26 = Base 49.4

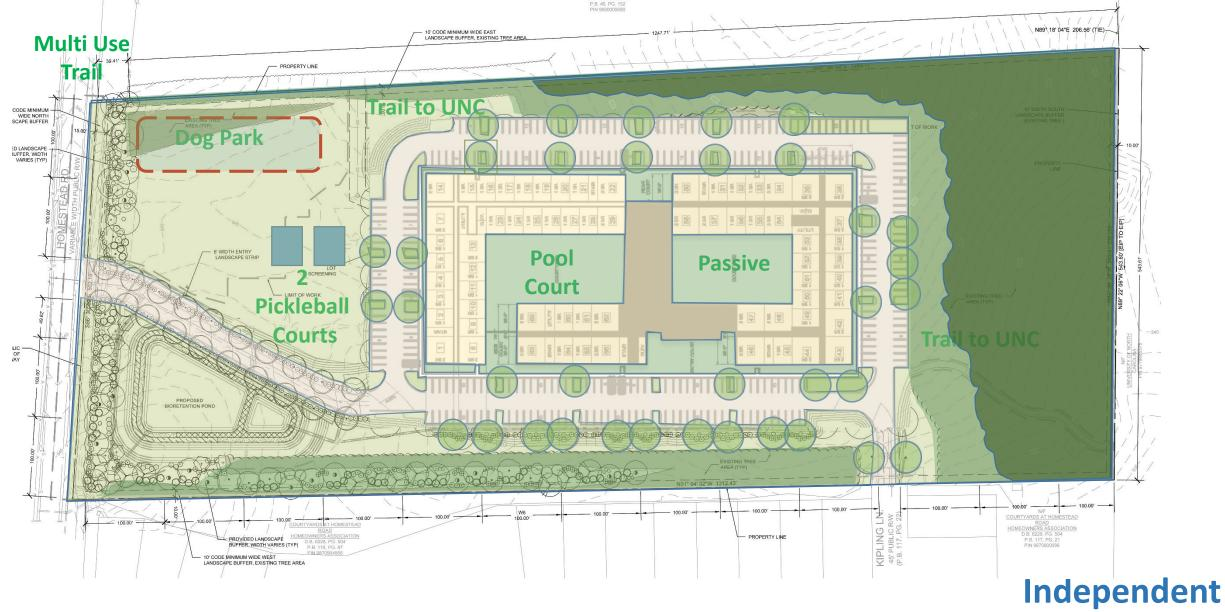
**OVERALL 16% REDUCTION IN TRIPS GENERATED** 

Limited or no impact on school system

Sustainable tax base

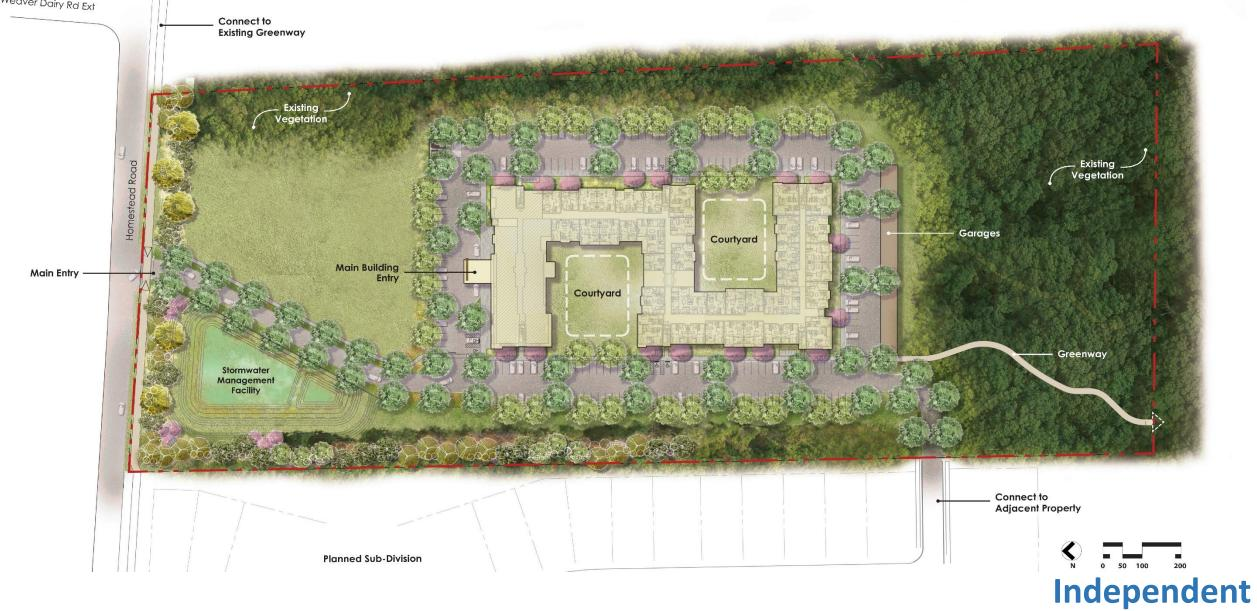
Increases in-town economic development – promotes local purchasing

Provides 16 -20 on-site new jobs



**198 Age Restricted Apartments – 3 stories** 

Senior Housing



Senior Housing

## 2. Rezoning Comments

- 1. 2020 Land Use Plan designation call for residential uses on this site.
- 2. The concurrent SUP will establish standards that address any impacts on surrounding properties.
- 3. The proposed zoning is harmonious with the zoning of surrounding properties.
- 4. The property is located at the intersection of Homestead Road and Weaver Dairy Extension. Properties on two of the other corners of this intersection are currently zoned R-5-C, similar to the proposed zoning designation for this project.

## 2. Rezoning Comments

- 5. No significant environmental constraints have been identified that would suggest less intense development.
- 6. The location allows future development to take advantage of investment in an expanded transportation network including sidewalks, greenways, bike paths, streets, and transit, all of which could support more intense use.
- 7. The Future Focus Area designation, recent and proposed development nearby, and Town infrastructure projects nearby suggest changing conditions in the area.
- 8. The development achieves various purposes of the Comprehensive Plan increasing the diversity of housing types, promoting connectivity, and sustaining healthy neighborhoods.

  Independent

Senior Housing

## 3. Inclusionary Zoning

"This section promotes the public health, safety and welfare of the town by promoting housing of high quality located in neighborhoods throughout the community for households of a variety of income levels, ages and sizes in order to meet the Town's goal of preserving and promoting a culturally and economically diverse population in our community."

Chapel Hill Land Use Management Ordinance
3.10 – Inclusionary Zoning
Purpose Statement

## **Independent Senior Housing**

### Scale Visualization

02-13-2019



#### **VISUALIZATION SOFTWARE**

#### **FINAL GRAPHIC**

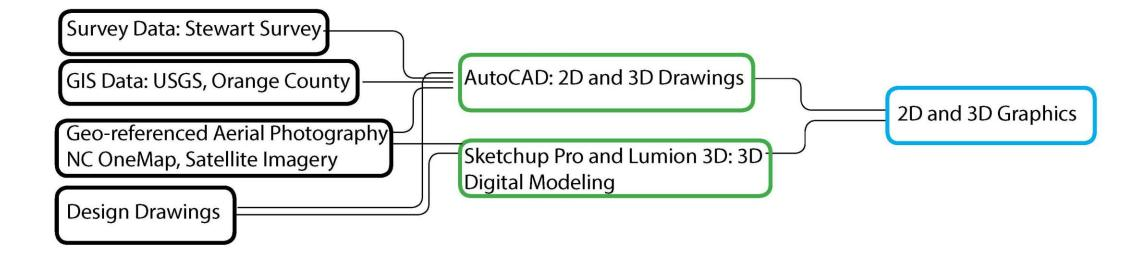
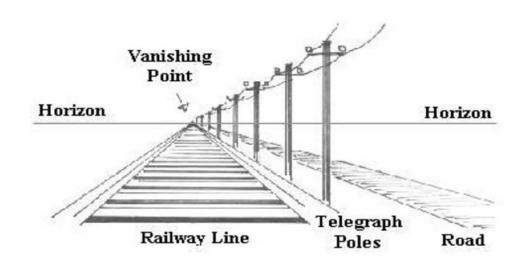


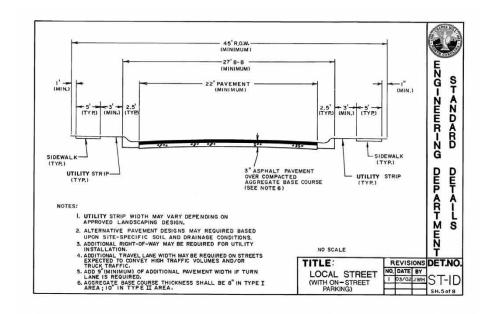


Photo Credit – H C Sorensen Middelgrunden Wind Turbine Cooperative





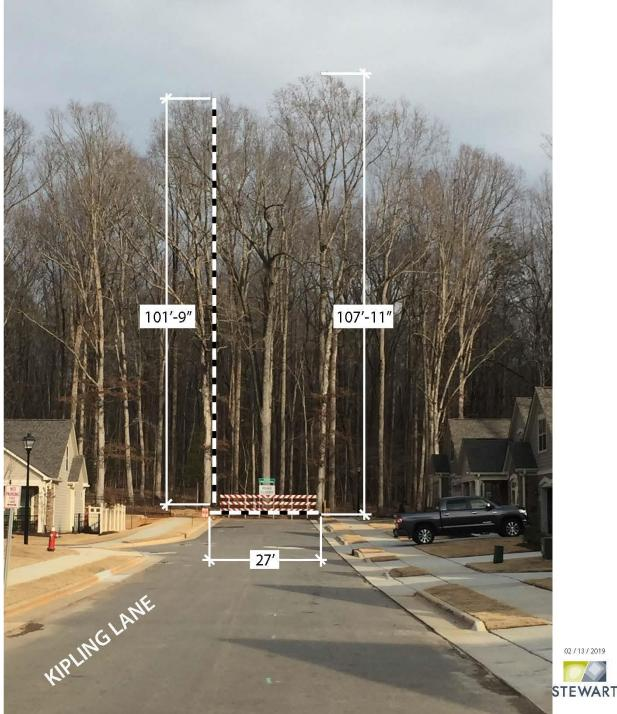
02/13/2019 STEWART




**ROADWAY SECTION** 

### **Kipling Lane**

INDEPENDENT SENIOR HOUSING











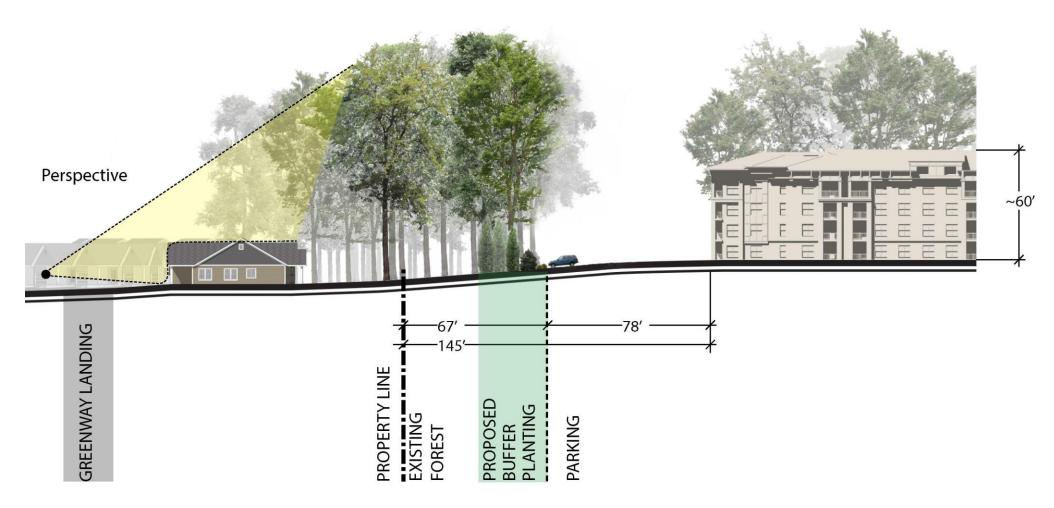
### **Existing View from Neighborhood**

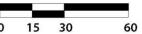




### **Existing Neighborhood with Proposed Building**










02/13/2019 STEWART



### **Scale Comparison**





### **Existing Neighborhood with Proposed Building**





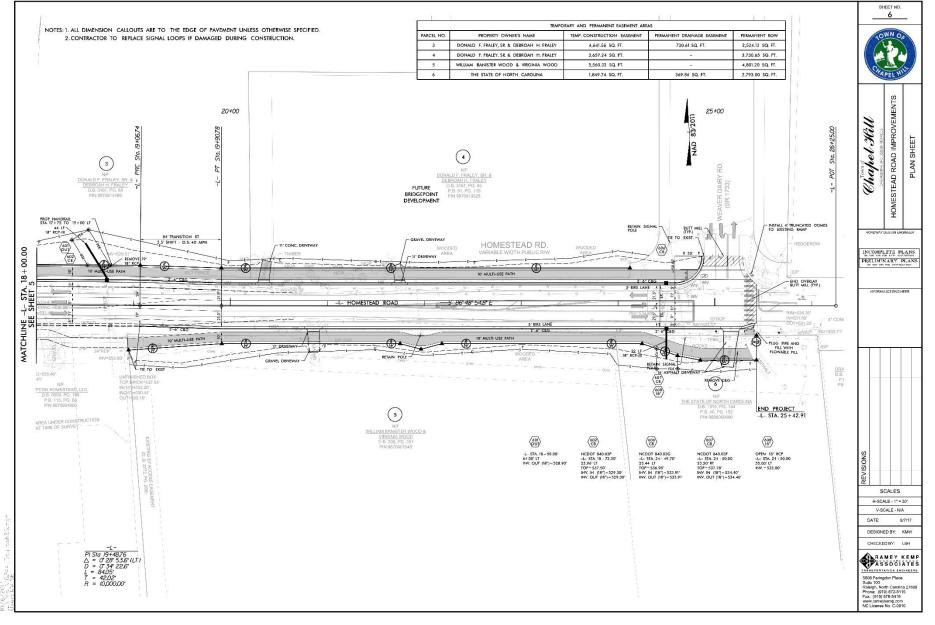
Perspective from Homestead Rd.



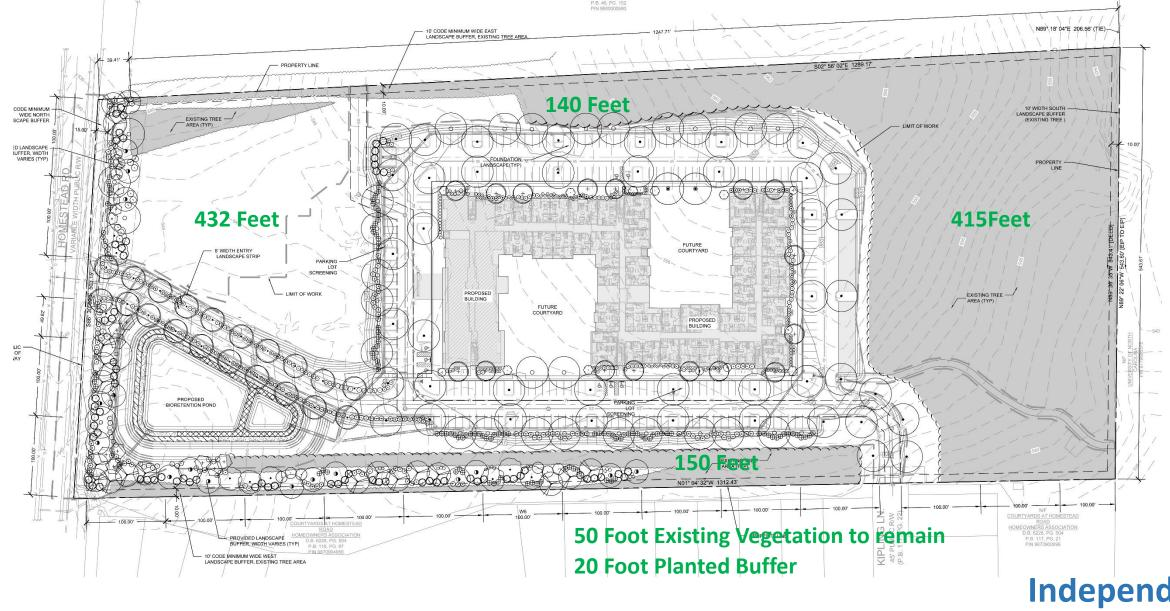




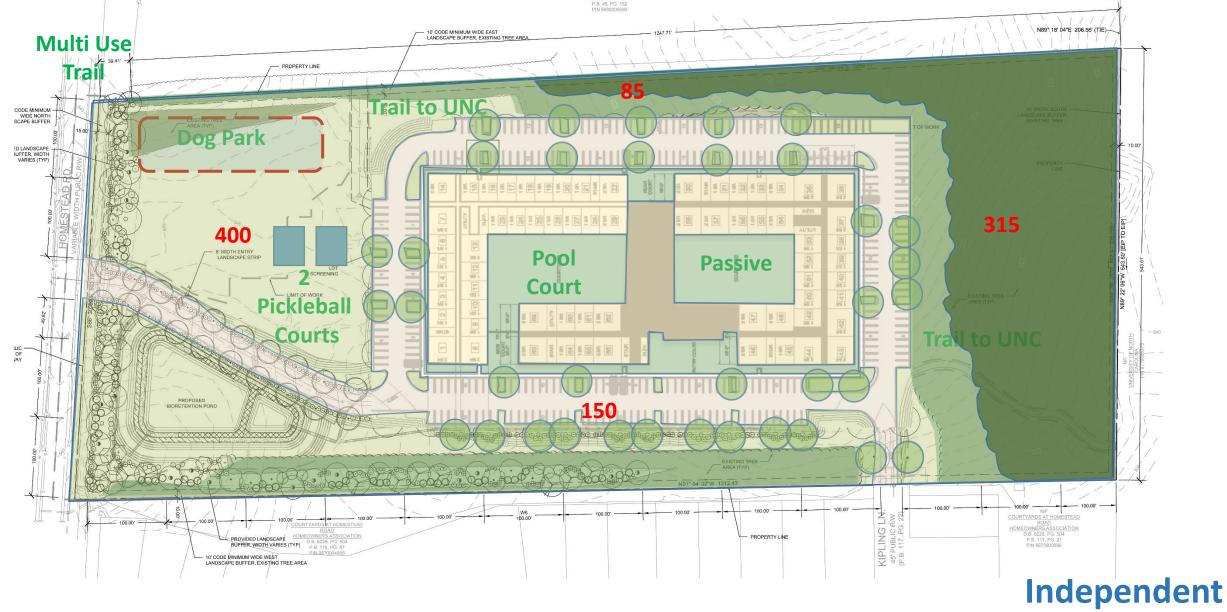
# **Special Use Permit**



4. TRANSPORTATION - Homestead Road Widening and Multi-Use Path

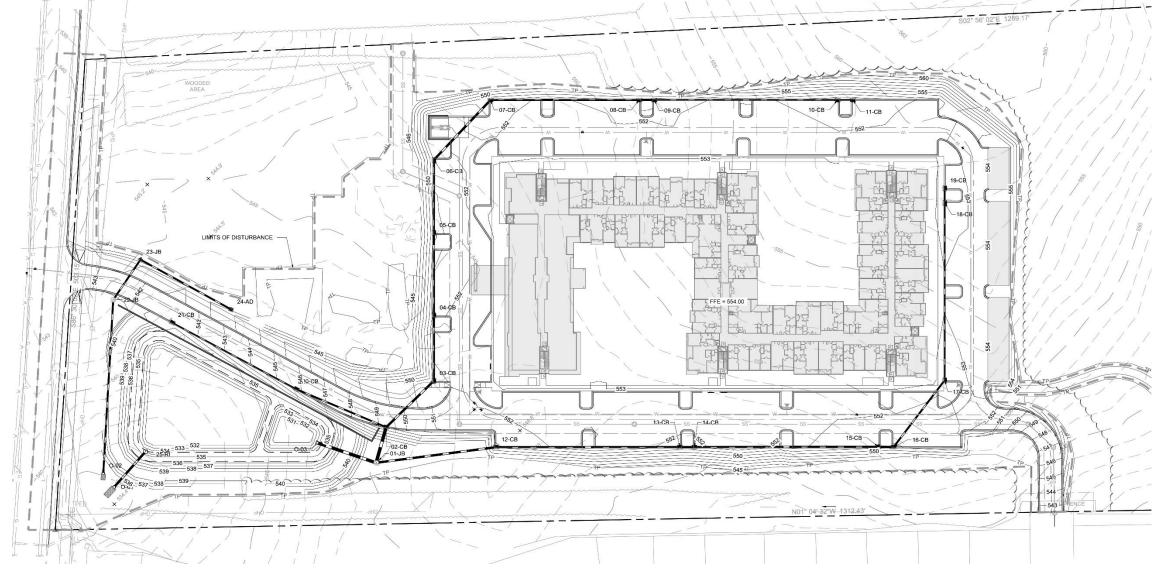


#### **5. SITE LAYOUT AND BUFFERING**



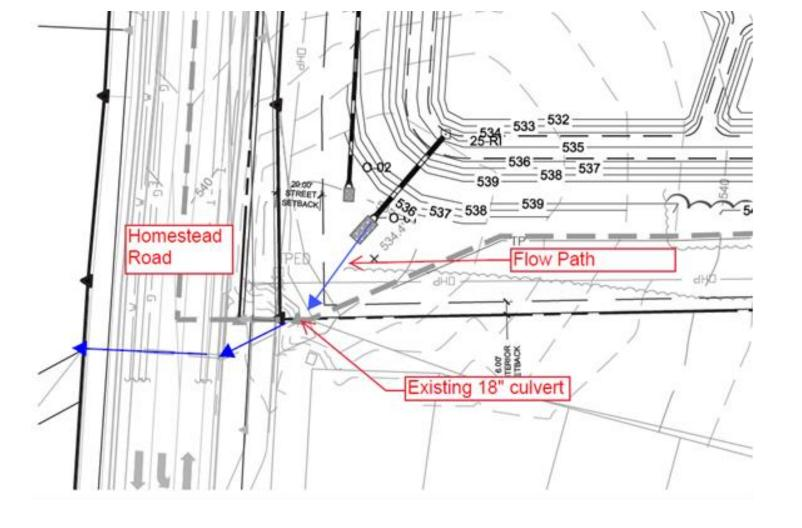
198 Age Restricted Apartments – 3 stories

Senior Housing



All impervious surfaces for 1,2,5,10 and 25 year 24 hour events channeled to pond for detention and filtration

**6. STORMWATER CONTROL** 




During an extreme event like a 100-year storm, there will be an increase in the runoff leaving the site. During such event the earthen spillway will be activated along with the primary spillway. Water will discharge from spillways to the northern edge of the property near Homestead road. Runoff will then travel 50' to an existing roadside culvert at the north west corner

The runoff will travel under Homestead road to an existing draw on the north side of the road. This draw runs 500' and then ties into an unnamed portion of Booker Creek


#### 6. STORMWATER CONTROL

#### 7. RECREATION



**198 Age Restricted Apartments – 3 stories** 

Senior Housing



Senior Housing