

## Feedback and

## Next Steps

#### **Tonight:**

Share report and receive Council feedback



#### **Next Step:**

Share report with TCAB



#### Spring:

Return to Council with updated report

### Presentation

## Overview

- 1. Background and Context
- 2. Connected Community Report
- 3. Traffic



# Strategic Plan Prototype

### Affordable Housing Prototype

- -Strategic Goal
  - -Work Plan
- -Quarterly Report



# Connected Community Prototype

- -Strategic Goal
  - -Work Plan
- -Quarterly Report



# Connected Community Strategic Goal

To create a highly connected community where bicycling, walking, and transit are convenient, everyday choices for our neighborhoods, businesses, and public spaces.

# Community Survey Context

### 2018 Community Survey Priority Investments

- Overall Management of Traffic Flow
- Overall Quality of Public Parking

## Master Plan

## TOWN OF CHAPEL HILL MOBILITY AND CONNECTIVITY PLAN



# Current Discussions

#### What Have We Heard So Far?

#### **Final Preference Survey Question Results:**



- 1. Making it easier to walk, bike or take transit
- 2. Enhancing parks and open space
- Managing traffic
- Providing affordable housing
- Preserving our neighborhoods
- Creating more jobs





## Report Purpose







USER-FRIENDLY

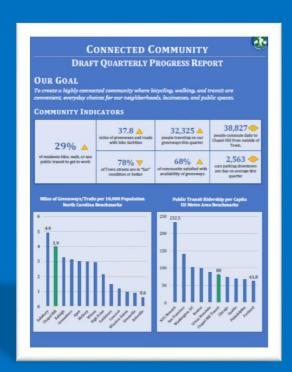
COMMUNITY INDICATORS

PERFORMANCE MEASURES

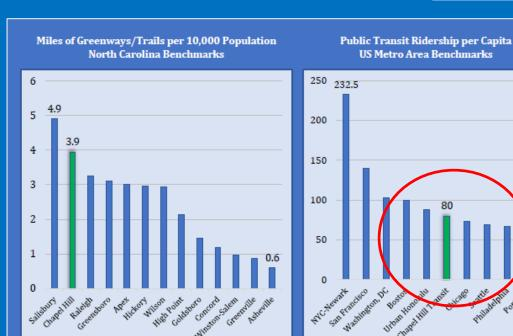
# Page 1:

- Goal
- Community

Indicators







# Page 2-3:

Performance

Measures

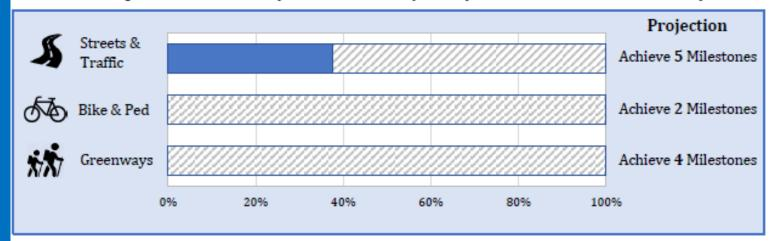


#### FY19 Performance-to-Date

Year-to-Date Metrics on Streets, Traffic, Bike and Ped, and Greenways Activities

Streets & Traffic	Bike & Ped	Greenways	Total
X	X	X	X
service requests	service requests	service requests	service requests
X%	X%	X%	X%
of service requests resulting			
in improvements	in improvements	in improvements	in improvements

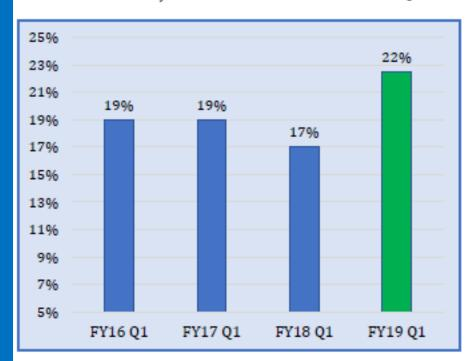
#### Year-to-Date Progress Towards FY19 Project Milestones on Capital Projects that build Connected Community



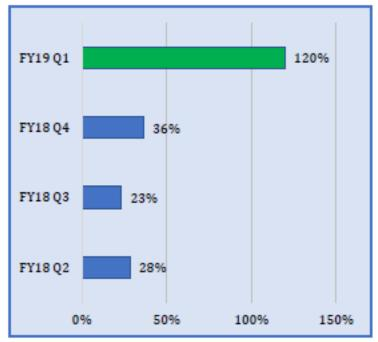


#### Metrics on Parking Services

## Parking Revenue Trend Percent of Projected Revenue Received as of FY Q1

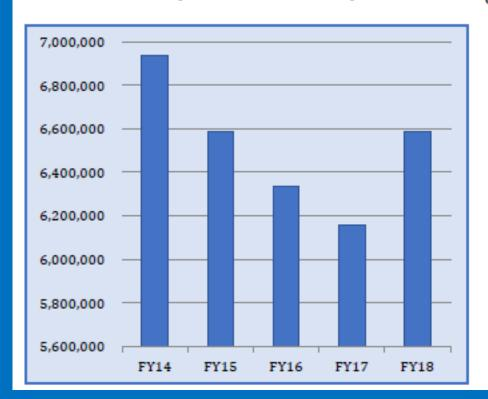


#### ParkMobile App Usage Trend Quarter over Quarter Growth

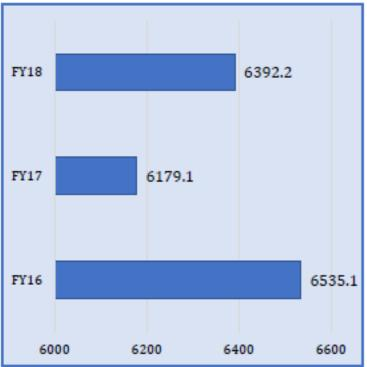




Chapel Hill Transit Ridership



#### Environmental Footprint Trend Carbon Dioxide Emissions in Metric Tons over Time



# Page 4-7:

Work Plan

	Strategic Projects	Notes	Status
9	Homestead Road Sidewalk	•//	
Park	Me .		
9	Management of current and expanded parking investory		
1	Install and activate Smart City parking technology	•	
4	Complete necessary Wallace Deck repairs		
0	Implement Selected Improvements from Parking Study		
4	Create Downtown Ambassador Program	•	
Tran	it.		
	Chapel Hill Transit Service Development Plan	•	
	Chapel Hill Transit Memorandum of Understanding	•	
0	Coordinate with GoT risingle and others in level and regional transportation planning a North-South Rus Rapid Transst - P	No.	

#### Short Range Transit Flas Notes & Citations

- Community indicators Section. The year gone up or down compared to the last o A : the trend for the metric o Y : the trend for the metric in the metric
- the trend for the metric i

   Percentage of residents who bike, wolk
  Community Survey, which is managed
- Council in 2017, established a gnal to

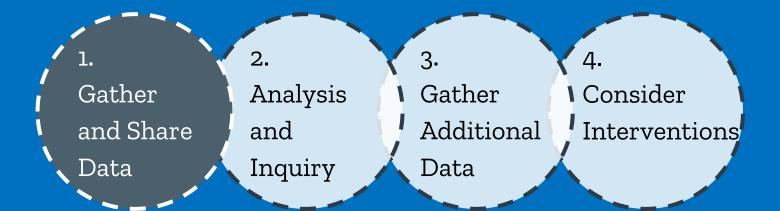
  Number of miles of greenways and roo and uses centerline miles. Bike facilità
- Percent of Town streets in foir condition which is managed by the Institute for Carolina Benchmarking Project, the T average pavement rating. This metric maintained by the North Carolina Den
- Number of people traveling on our gracounters on the Town's greenways. To are the only trails with pedestrian co.

#### FY19 Q1 Update | Connected Community Work Plan

	Strategic Projects	Notes	Status
Stree	ts & Traffic		
3	Develop Connected Community report and traffic dashboard		
(8)	Biennial traffic signal study		
(8)	Targeted Truffic Calming		
Š	Conduct Hue Hill Transportation impact Analysis		
3	Holistic Evaluation of Existing Traffic Impact Analysis Processes and developing options for the Future		
3	Public-private partnerships to implement projects through the development review		
3	Extending Elliott Rd. from Fordham to Ephesus Church (Design)		
Š	Friday Center Drive Reconstruction		
3	Hillsberough St. Reconstruction	•	
3	Assess street conditions		
3	Identify opportunities for street reconfiguration		
Š	Annual Resurfacing Plan Implementation		
S	Respond to resident concerns/inquiries	•	
Bún	- Ped		
9	Work to incorporate recommendations of the Greenways Master Plan into the Mobility Plan		
9	Examine Town complete streets policy		
94)	Explore bike-ped wayfinding program		
9	Road to Zero Pedestrian Safety Initiative		
9	Conduct Downtown Streets and Sidewalks Study		
34)	Downtown Alley Renovations		
9	Downtown Streetscape (W. Franklin St., Merritt Mill Rd. Roberson St. Graham St.)		
9	Estes Drive Blike/Ped MLK to Caswell (construction)		
9	Estes Drive Est. Bike/Ped MLK to Carrboro (design)		
	Old Durham Chapel Hill Road Blke/Ped		
9	Seawell School Road Sidewalk		
9	Ephesus Church Road Sidewalk		

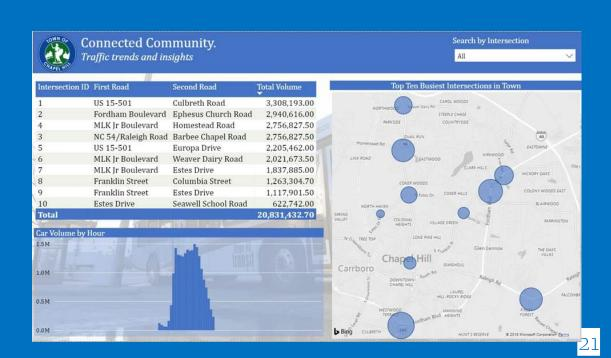


# From Analysis to Solutions



## Current Focus





Is there any additional feedback you would like to provide?