## **Chapel Hill Downtown Multimodal Mobility Plan**

Town Council Meeting June 7, 2023







#### Recommendation

 Adopt Resolution R-5 Council approves the continuation of Downtown Multimodal Mobility Plan and authorizes the Town Manager to proceed with an RFQ for phase two of the Streetscape Enhancement Plan

#### **Purpose of Phase One**

#### Establish vision for Downtown streets that:

- Determines best use of the existing street network for all modes of transportation
- Emphasizes the pedestrian experience and economic vitality
- Prioritizes safety and inclusivity

#### **Timeline of Work**

- November 16, 2022: Council Approved funding for two- part Streetscape
   Enhancement Plan: \$500,000 Total Allocated (\$100,000 for Phase One)
- February 2023: RFP Process was completed, and Toole Design was awarded contract.
- March 2023: Project Kick-Off
- April 19-20<sup>th</sup>: Discovery Charette
- May 22-25<sup>th</sup>: Design Charette









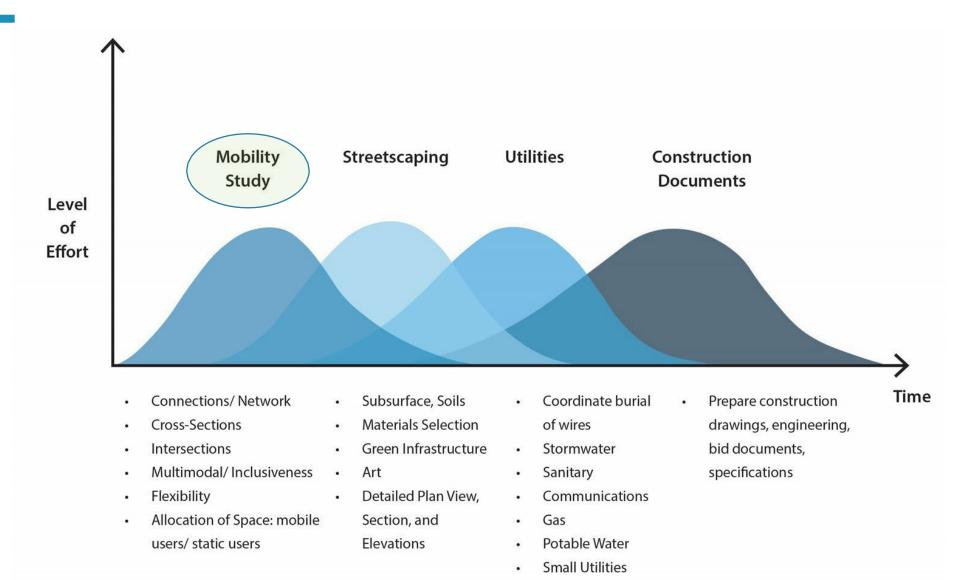


#### **Public Engagement**

#### Recommendation

 Adopt Resolution R-5 Council approves the continuation of Downtown Multimodal Mobility Plan and authorizes the Town Manager to proceed with an RFQ for phase two of the Streetscape Enhancement Plan

#### Implementing Streetscape Changes





# Why do we need a vision for Mobility in Downtown?



#### Feedback on current conditions

- Current mobility patterns are degrading the Place
  - People are traveling through rather than to
- Improvements have been piecemeal and uncoordinated
  - Results in low levels of trust among stakeholders
- Everyone is concerned about conflicts between users
  - Resulting in frustration for everybody
- Businesses need safe, easy access
  - Solutions may vary but change needs to be thoughtful



#### Path as Place

#### What does Path as Place mean?

PATH A road, street, parkway, trail, path, highway (any linear feature for moving things)

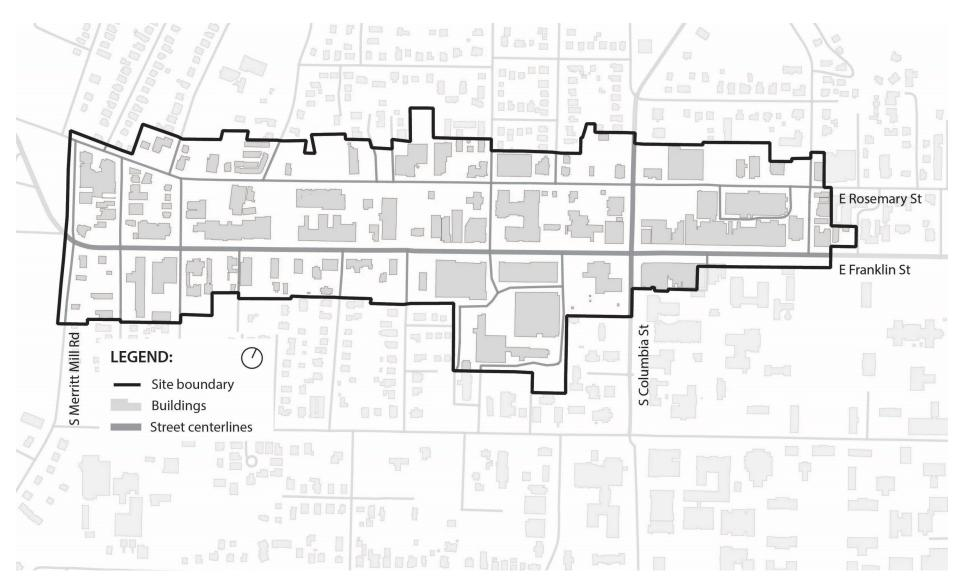
AS ———— Through its design and composition is

■ PLACE → A defined, memorable location within the built or natural environment





#### **Current Street Conditions**





#### **Current Street Conditions**





#### **Current Street Conditions**













#### **Mobility**

Outside of cities & metro areas

#### The movement of people and goods.

**Assumption**: faster, farther, and in greater numbers meant progress for society





#### **Mobility**

Within cities and metro areas

The populations' capabilities and strategies to move in order to access what they need to live and thrive within the city/metro area.



#### Mobility (now & in the future)

The populations' capabilities and strategies to move in order to access what they need to live and thrive within the city/metro area.

Young, elderly, disabled, genders, different income levels, walkers, pedestrians, cyclists, transit users, students,...



#### Mobility (now & in the future)

The populations' capabilities and strategies to move in order to access what they need to live and thrive within the city/metro

Movement is —	→ <u>Trip Type</u>	<u>%</u>
purposeful.	work	18.0
	work-related	2.6
	shopping	20.2
	doctor/dentist	1.5
	family/personal	24.2
	church/school	8.8
	social/recreational	24.5

other



area.

#### Mobility (now & in the future)

**Equity** 

The populations' capabilities and strategies to move in order to access what they need to live and thrive within the city/metro area.

Young, elderly, disabled, genders, different income levels, walkers, pedestrians, cyclists, transit users, students,...



#### Chapel Hill's A Streets: Rosemary and Franklin



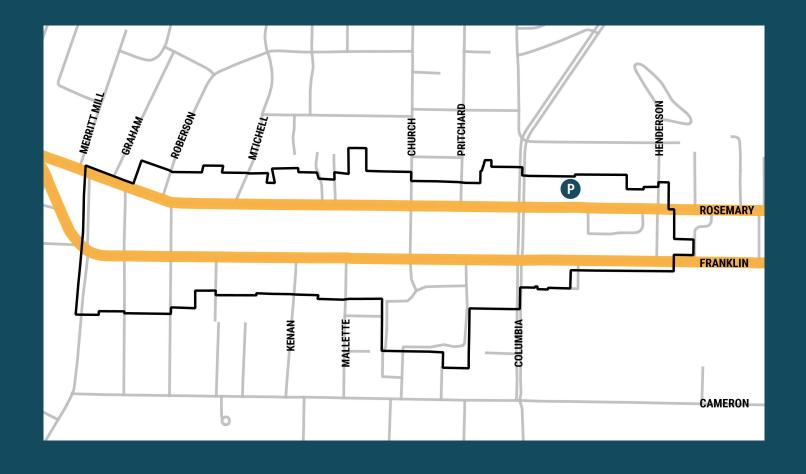








### "A Streets" Rosemary and Franklin: Working in the Network





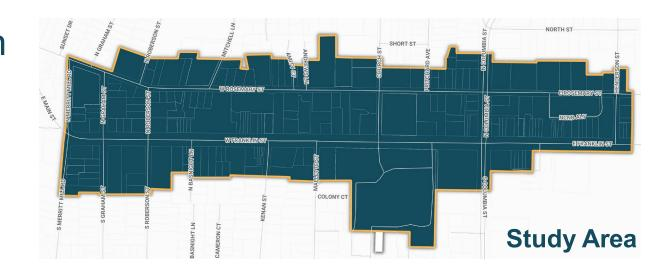
### Leaving a Legacy

## 



#### **Project Purpose**

- Establish vision for streets in downtown that provides:
  - Safety for all
  - Vibrancy and economic vitality
  - Connectivity to/between destinations
  - Functionality of streets to access and serve businesses





#### **Guiding Principles**







## Slowing Speeds on Rosemary and Franklin streets

1) Enclosure

2) Engagement

3) Deflection





#### Design Week Reveal





#### **East/West Connections**





Supporting Network

#### **Street Network**



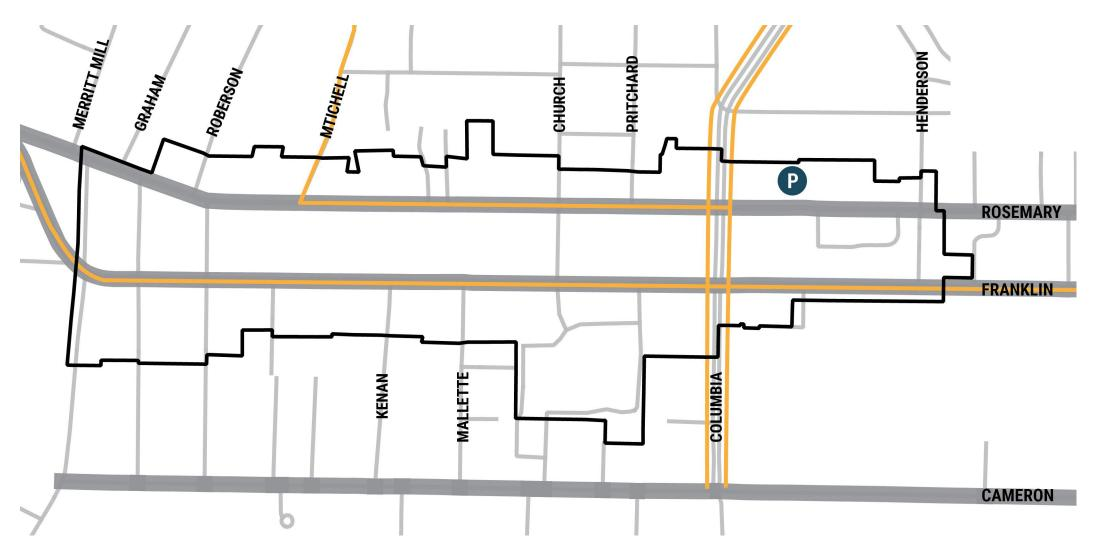


#### **Transit Connections**

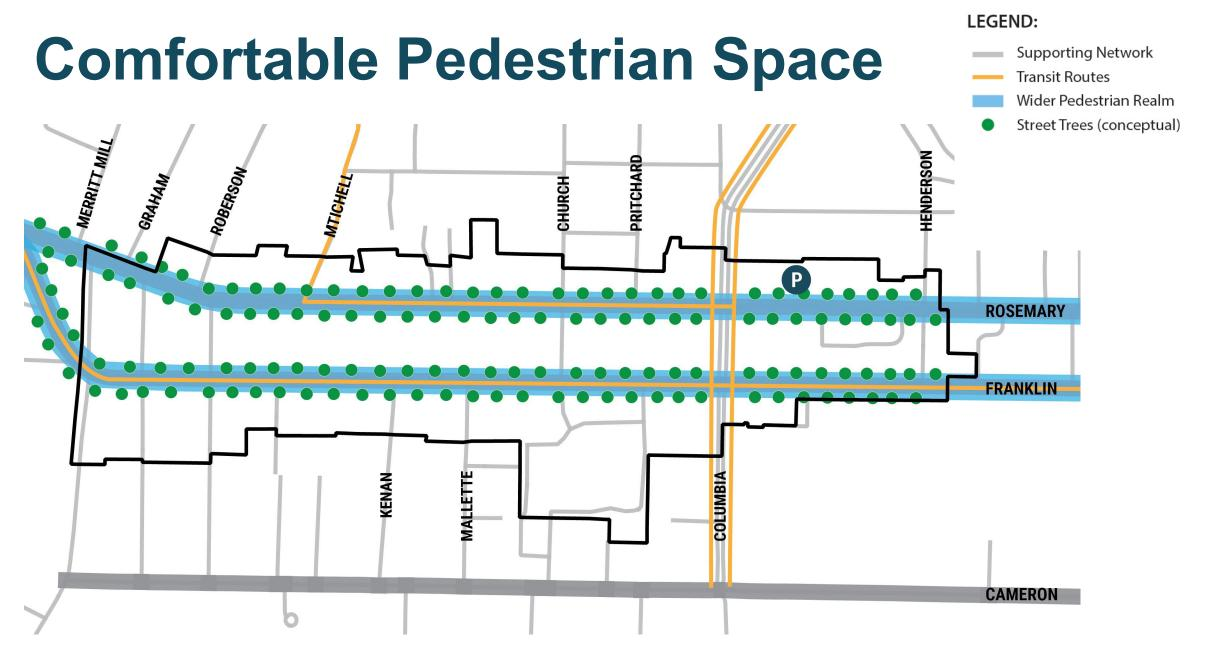
#### LEGEND:

Supporting Network

Transit Routes









#### **LEGEND: New Connections** Supporting Network **Transit Routes** Wider Pedestrian Realm Street Trees (conceptual) Lateral Shift HENDERSON New Connections **ROSEMARY** FRANKLIN KENAN COLUMBIA MALLETTE **CAMERON**



#### **LEGEND: Gateways** Supporting Network **Transit Routes** Wider Pedestrian Realm Street Trees (conceptual) Lateral Shift HENDERSON PRITCHAR New Connections Gateways **ROSEMARY** FRANKLIN KENAN MALLETTE COLUMBIA **CAMERON**



#### **LEGEND: High-Quality Bikeways** Supporting Network **Transit Routes** Wider Pedestrian Realm Street Trees (conceptual) Lateral Shift HENDERSON **New Connections** Gateways **Bikeways ROSEMARY** FRANKLIN KENAN COLUMBIA MALLETTE **CAMERON**

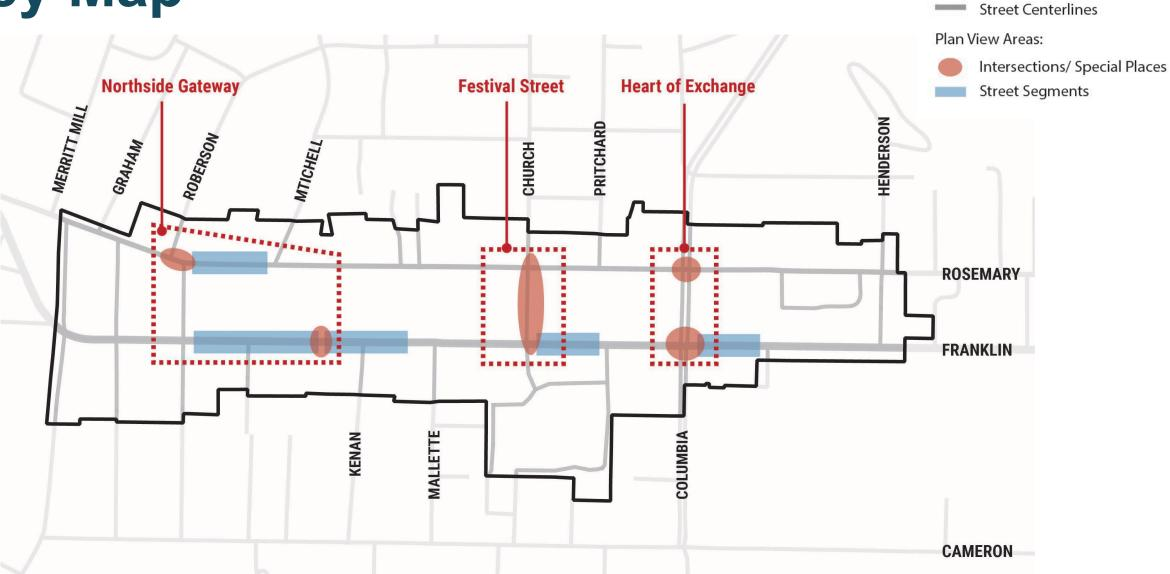


## A Closer Look at Rosemary & Franklin

- Rosemary St. is a Front Door to the Downtown District
  - Wider pedestrian space
  - Comfortable: Lighting and street trees
  - Uses: Residential, Office/Institutional Employment, Civic
- Franklin St. is the center of exchange
  - Wider pedestrian space
  - Comfortable: Lighting and street trees
  - Uses: Restaurant, Civic, Retail, University



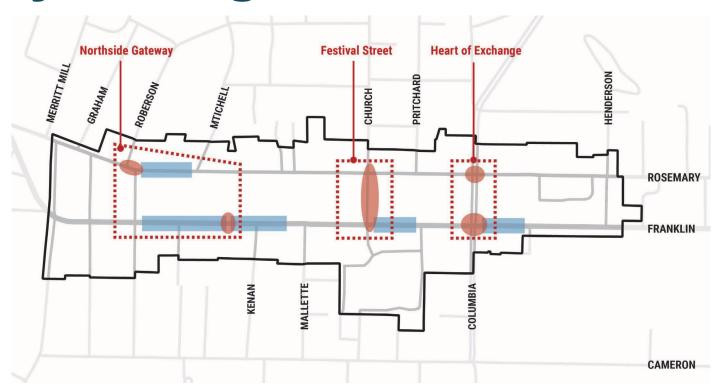
## **Key Map**



**LEGEND:** 



## **Key Changes**



#### **LEGEND:**

Street Centerlines

Plan View Areas:

Intersections/ Special Places

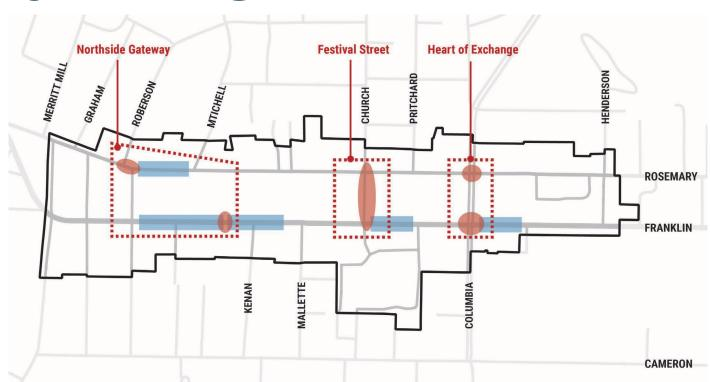
Street Segments

#### Rosemary St.

- No bike lanes
- Continuous street trees
- Designated loading zones



## **Key Changes**



#### **LEGEND:**

Street Centerlines

Plan View Areas:

Intersections/ Special Places

Street Segments

#### Rosemary St.

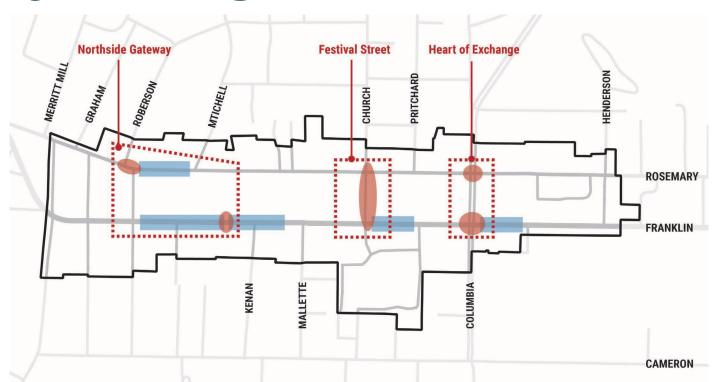
- No bike lanes
- Continuous street trees
- Designated loading zones

#### Franklin St.

- Designated bike facility on E.
   Franklin
- New bikeway type
- Designated loading zones



## **Key Changes**



#### **LEGEND:**

Street Centerlines

Plan View Areas:

Intersections/ Special Places

Street Segments

#### Rosemary St.

- No bike lanes
- Continuous street trees
- Designated loading zones

#### Franklin St.

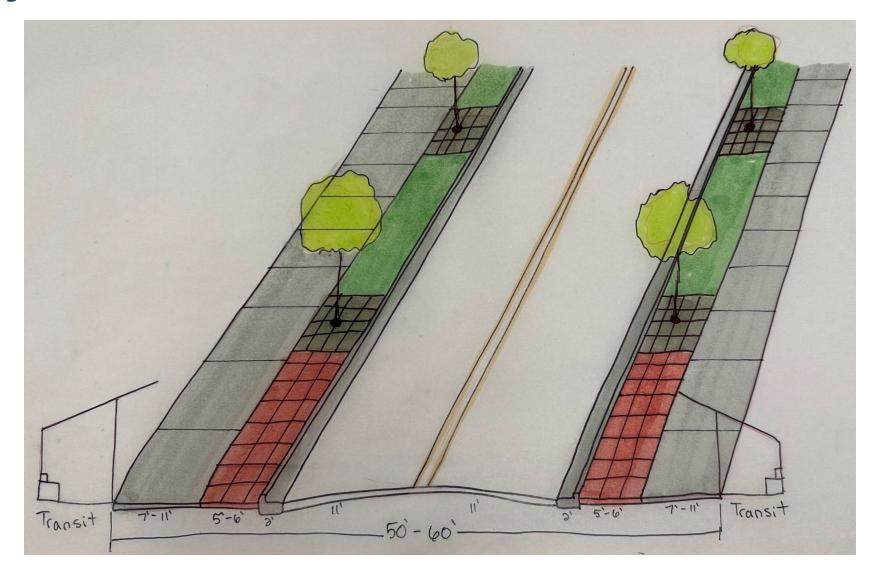
- Designated bike facility on E.
   Franklin
- New bikeway type
- Designated loading zones

#### Cameron Ave.

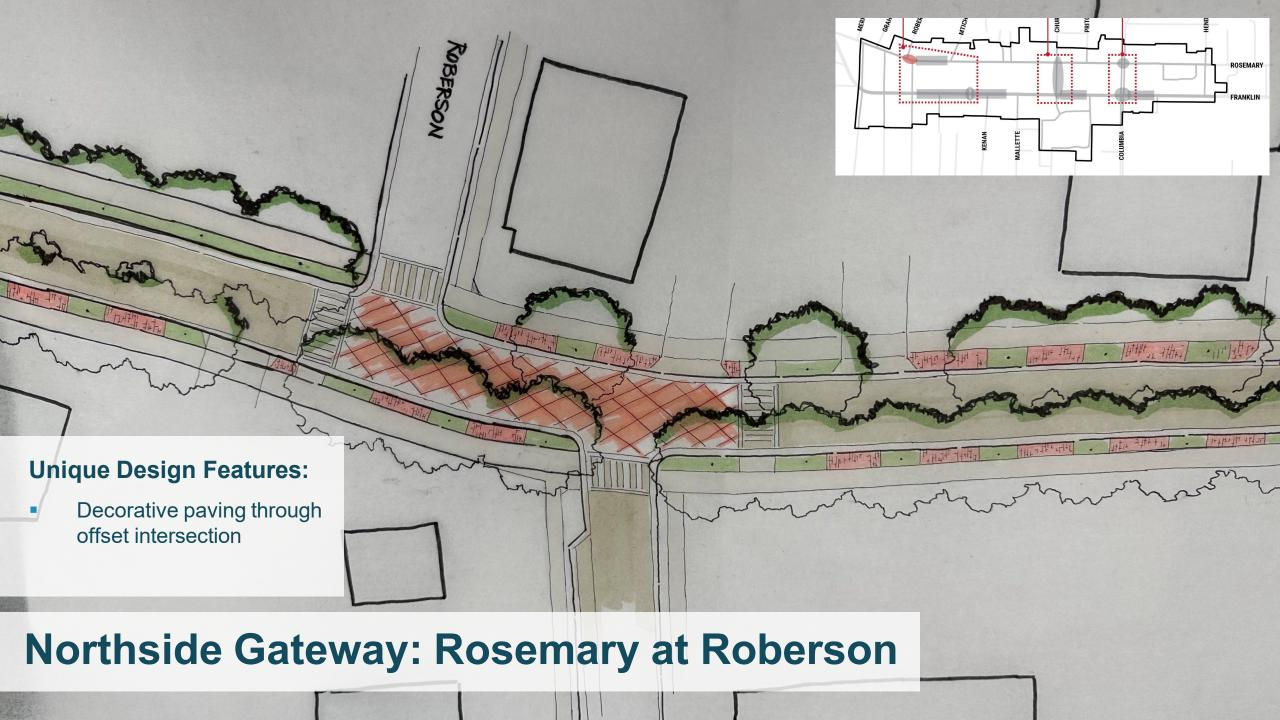
New bikeway type

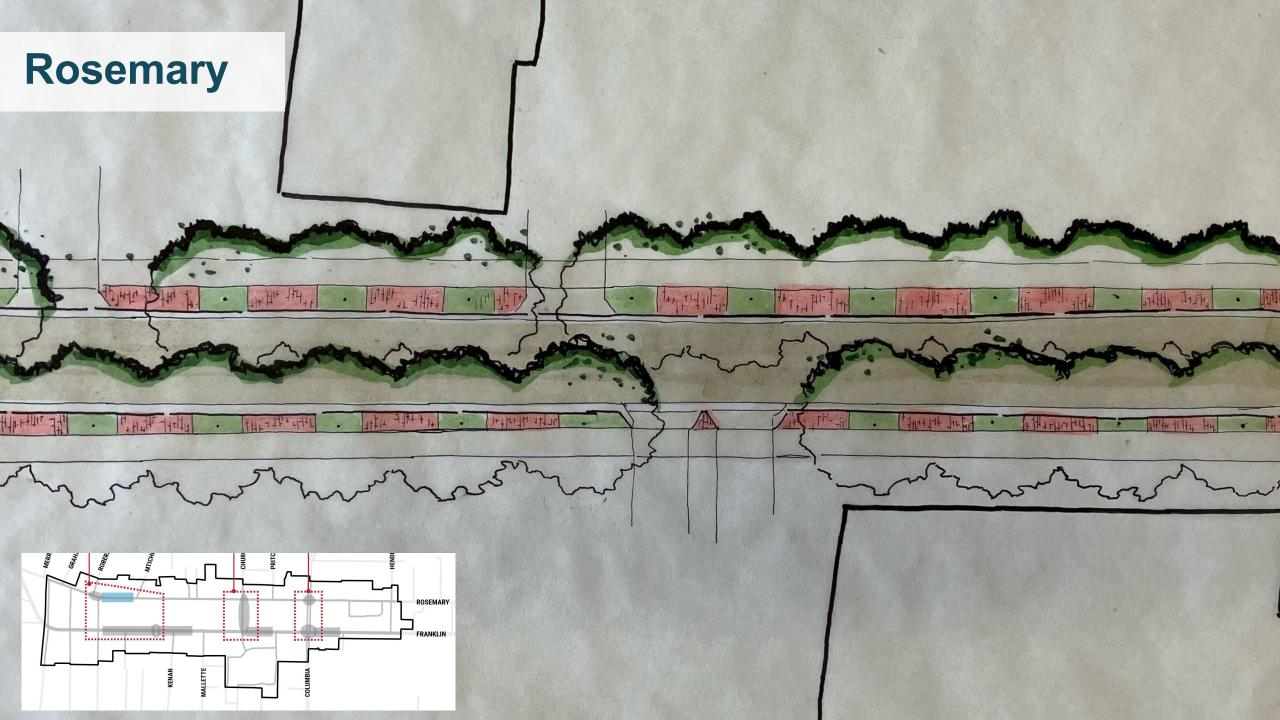


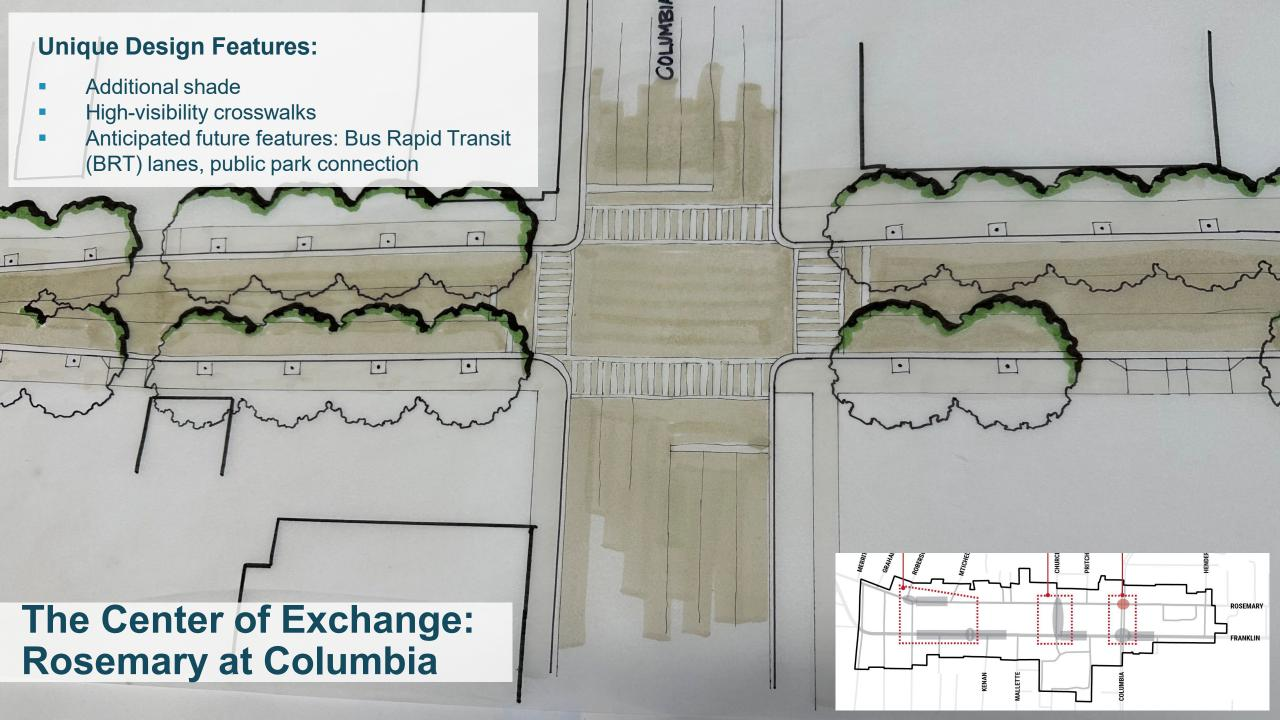
## Rosemary





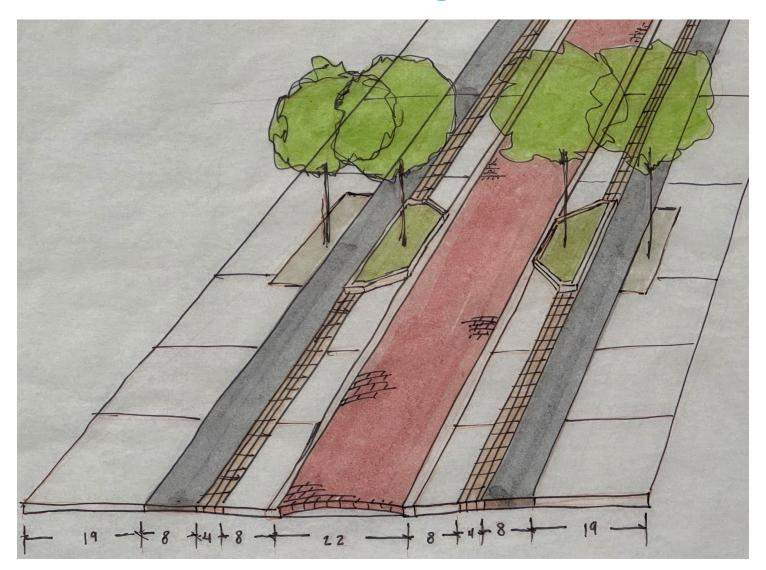






#### W. Franklin:

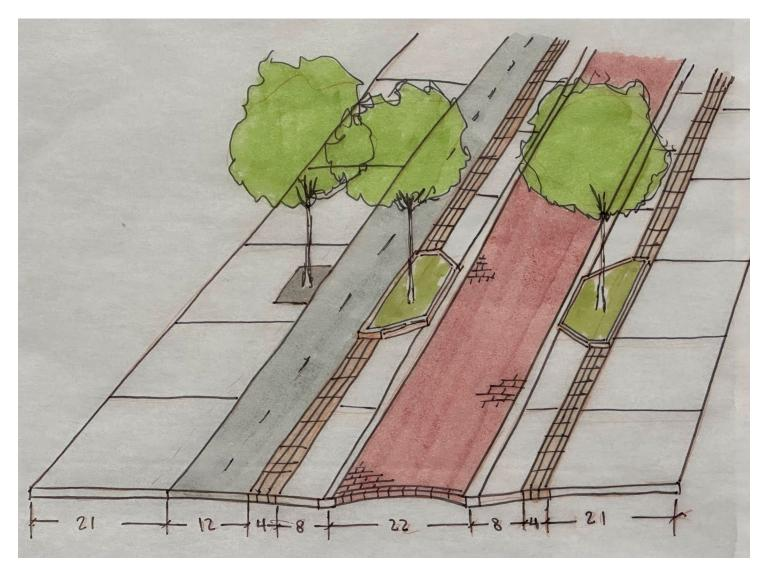
## **Directional SBLs and Parallel Parking**





#### W. Franklin:

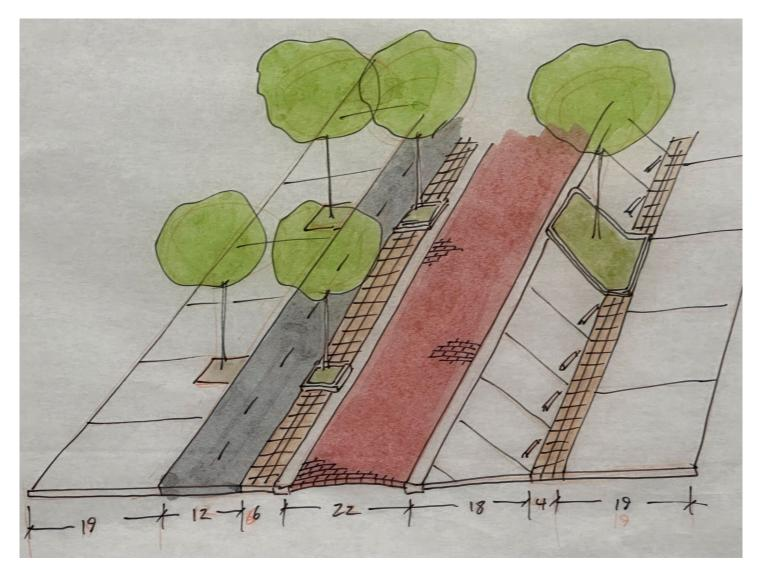
#### **Two-Way SBL and Parallel Parking**





#### W. Franklin:

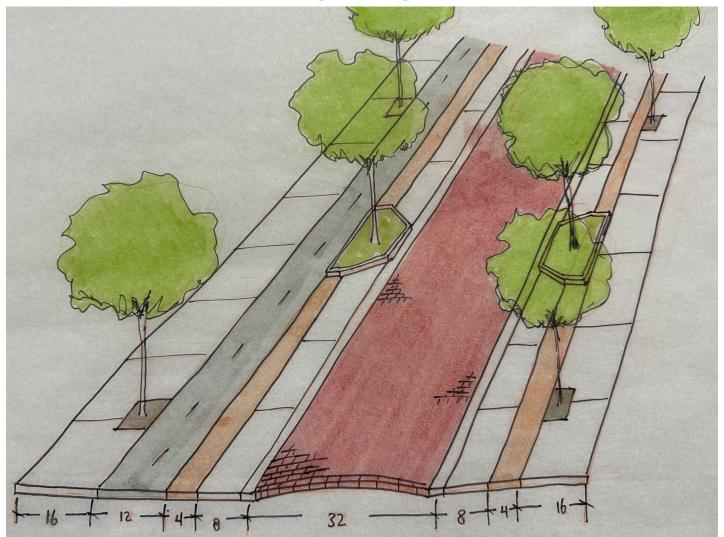
#### **Two-Way SBL and Reverse Angle Parking**





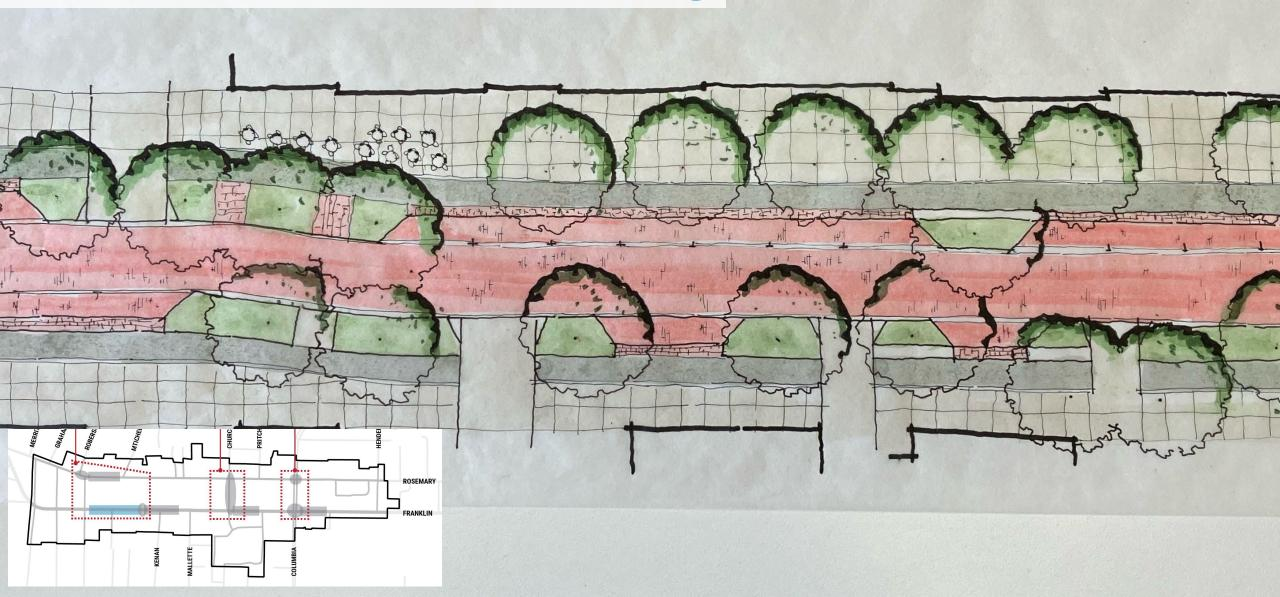
#### E. Franklin:

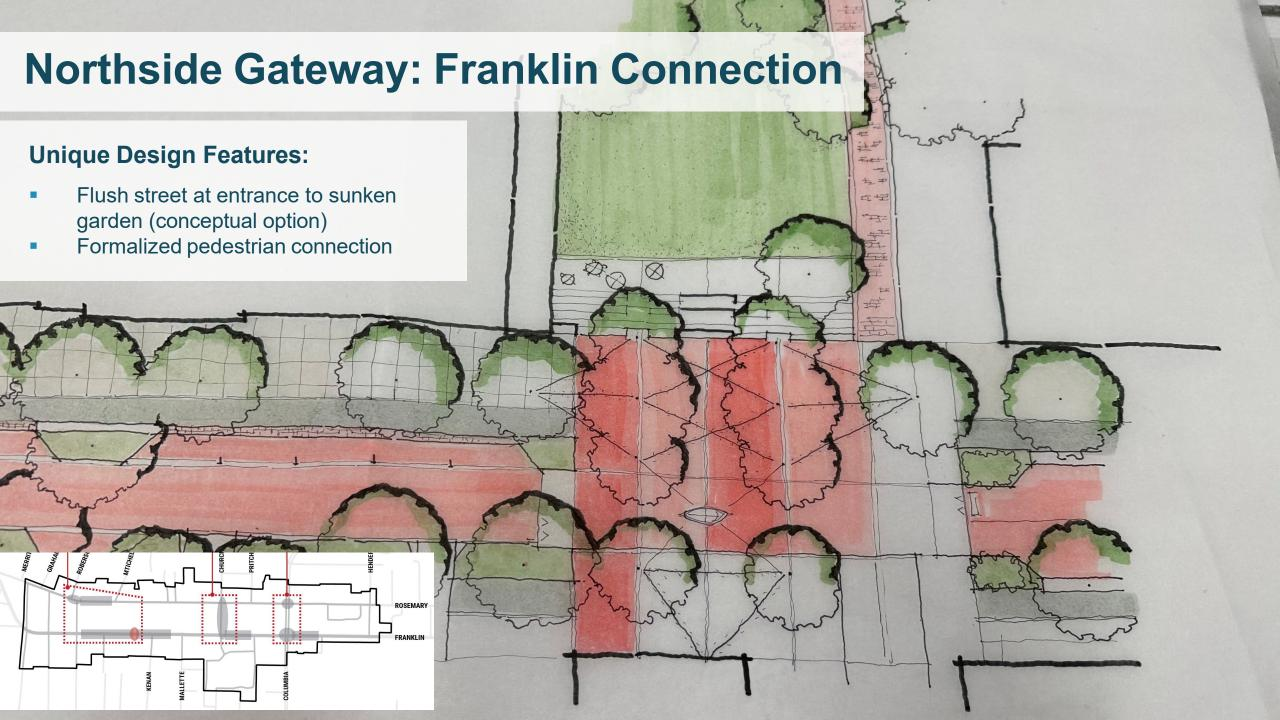
## Two-Way Separated Bike Lane (SBL) and Parallel Parking

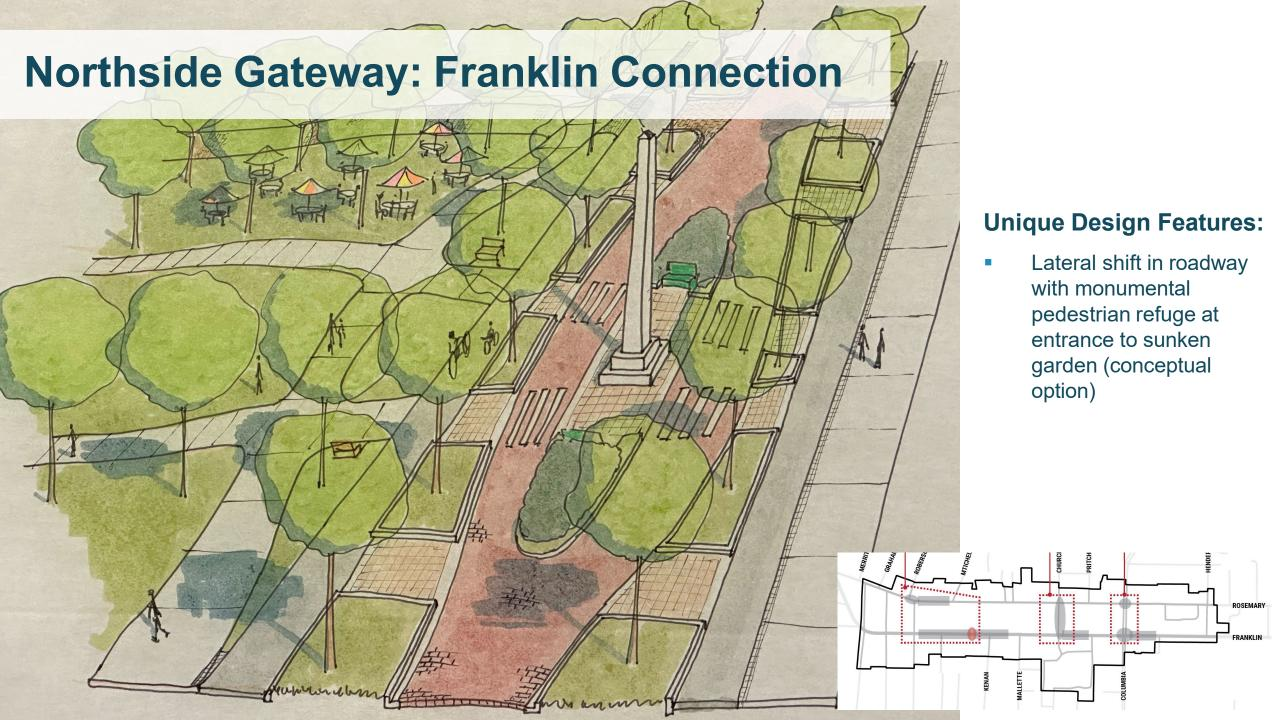


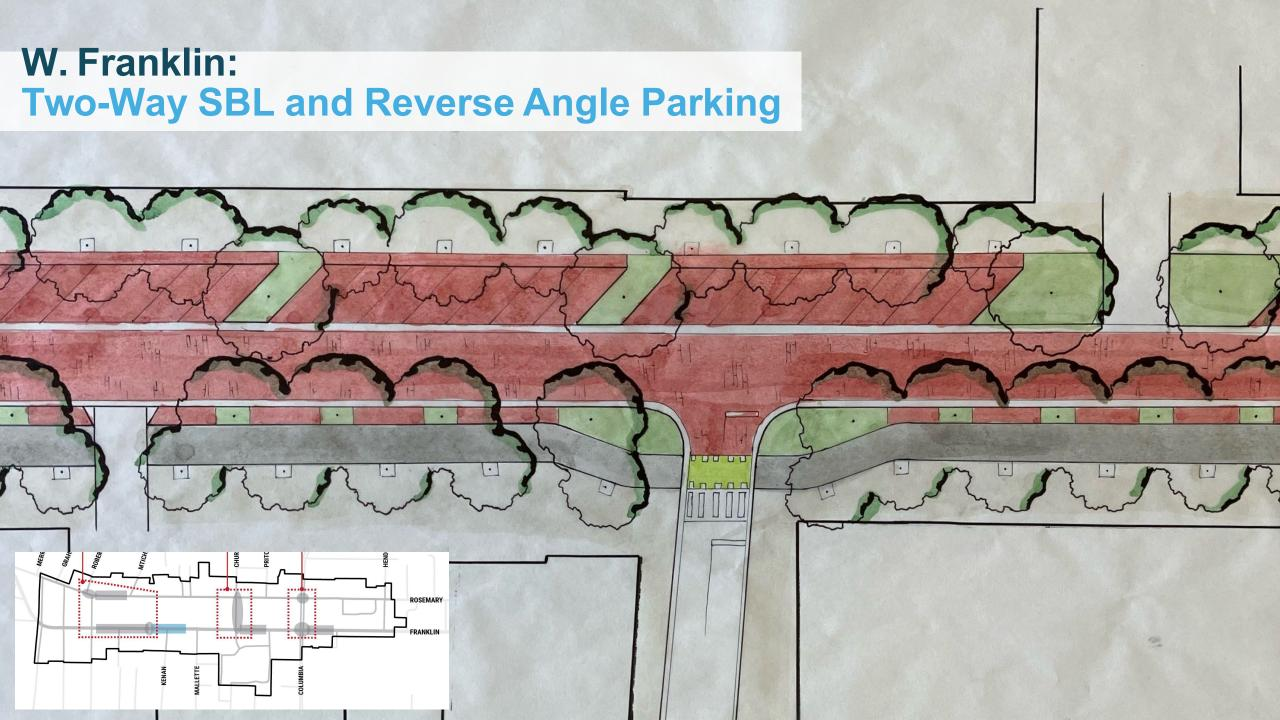


# W. Franklin: Directional SBLs and Parallel Parking









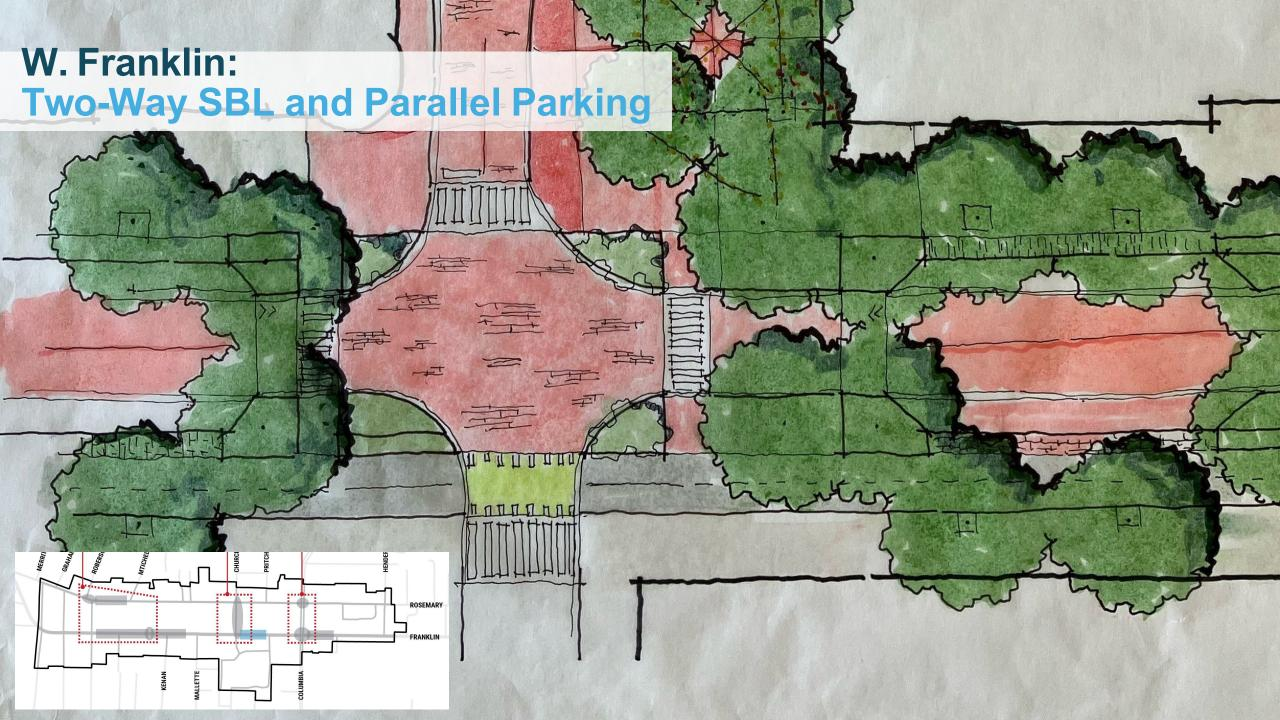
# **Church Street: Festival Connector**

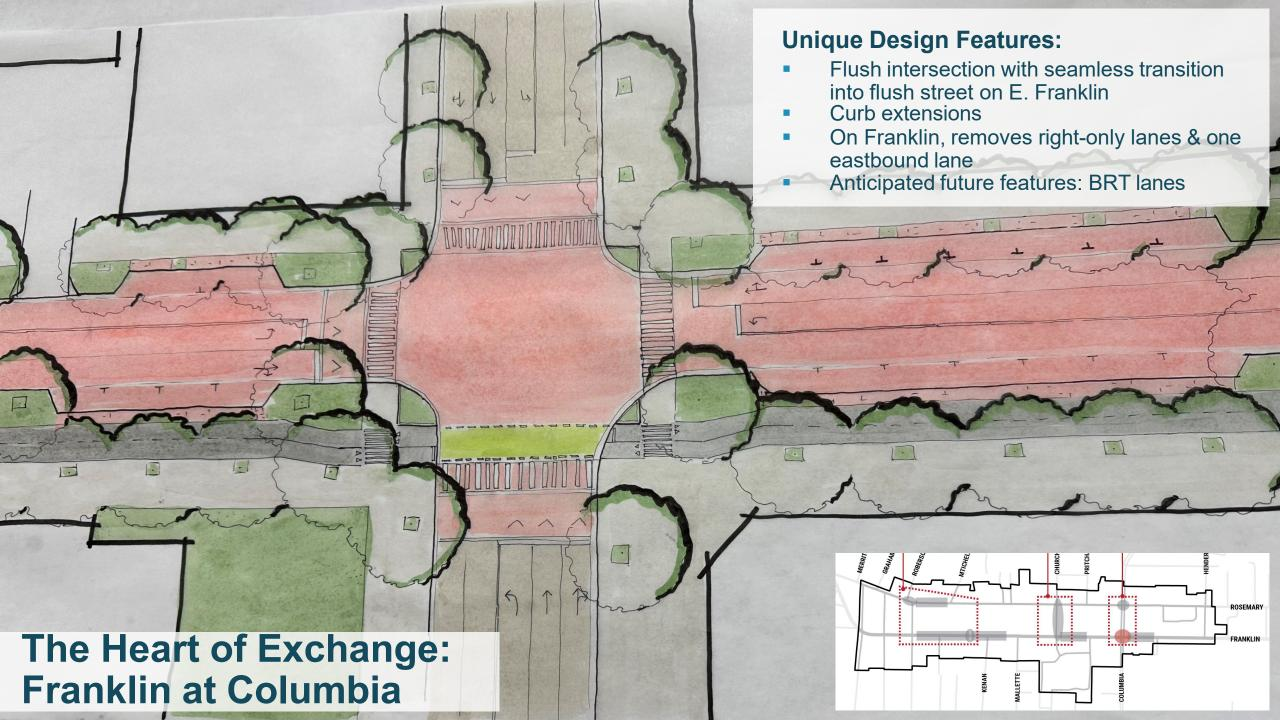
#### **Unique Design Features:**

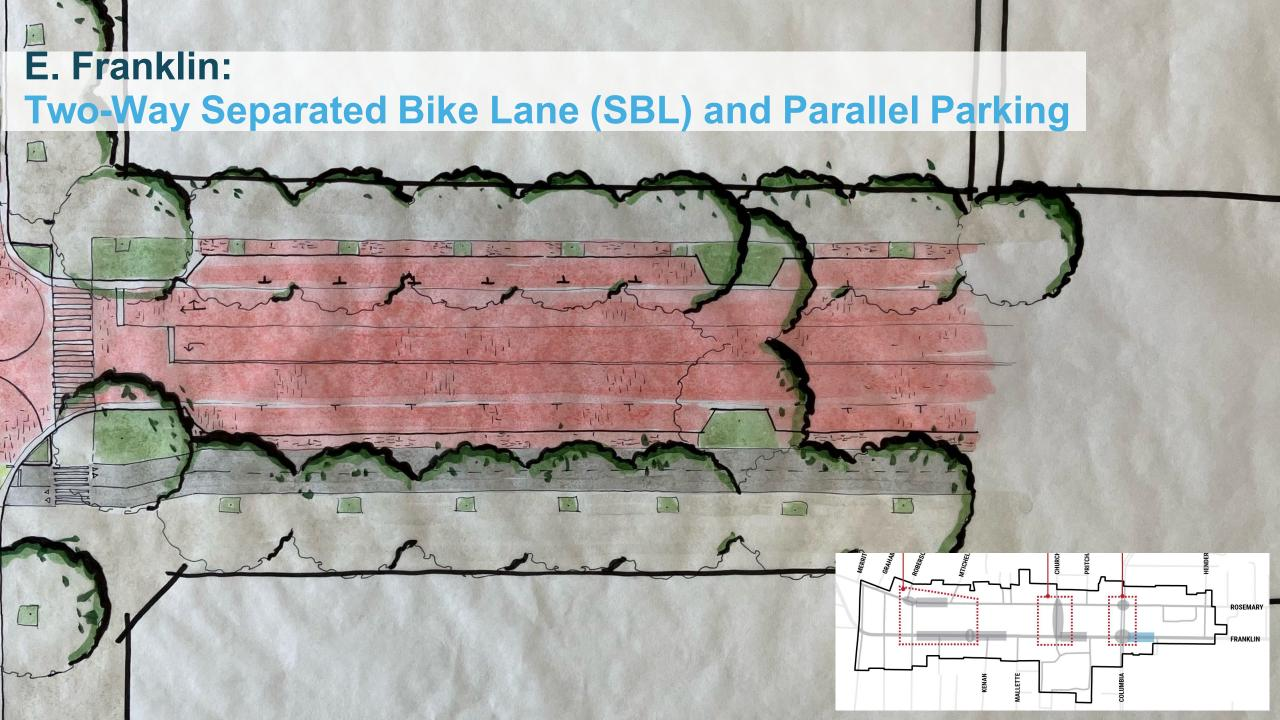
- Flush street with seamless transition into 140 W. Franklin plaza
- Catenary lighting
- Ample trees for shade and sense of enclosure
- Lateral shift on Franklin just east of Church for traffic calming









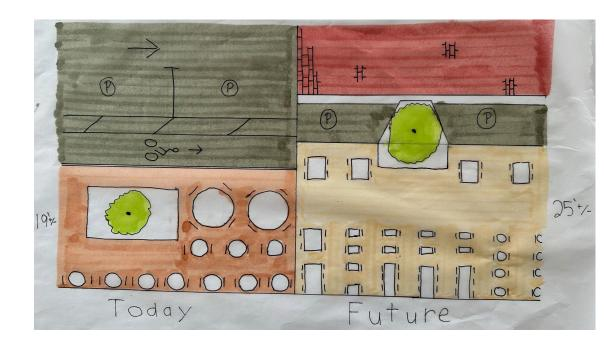


## Street Space by User





<sup>\*</sup> Design details (e.g., bike lane buffers, landscape placement, etc.) influence these percentages



## **Next Steps**

# 

### **Mobility Study Document**

- Refinement
- Comments will be considered during document creation
- Deliver Mobility Vision
- Set the foundation for streetscape effort



