

Chapel Hill Crossings

Conditional Zoning Application



Town Council 7 June 2023

EB Capital Partners













Chapel Hill Crossings





CIVITECH















Chapel Hill Crossings is not just another residential development, but rather a modern, vibrant mixed-use development richly designed for diversity, attainability, sustainability, and connection. This community features an array of housing options, including cottages, apartments, rowhouses, and townhomes with ADU options to enhance obtainability and opportunity for residents to live and work in one convenient location.

Ample green spaces, walking trails, and pedestrian and bike-friendly paths encourage outdoor activity and healthy living. The development is located close to UNC Medical Center, making it an ideal choice for medical professionals and others working in the healthcare industry. Families with young children will appreciate the playground and multiple recreation spaces, while fitness enthusiasts can take advantage of the on-site fitness centers. Residents and the broader community can enjoy a range of additional amenities within the development, such as a community garden, numerous workspaces and greenspaces, a stunning clubhouse, and multiple amenity decks. A cozy wine bar, a charming coffee shop, an inviting ice cream parlor, and other social gathering spots, together with convenient area shopping and grocery stores, give residents opportunities to gather and experience their community together.

As residents settle into their new homes, they feel a sense of pride and connection to their community. They know that they are part of a new way of living, where diversity, attainability, sustainability, and connection are integral parts of everyday life.









Chapel Hill Crossings - Project History

Framework

Town of Chapel Hill Initiatives and Project Development



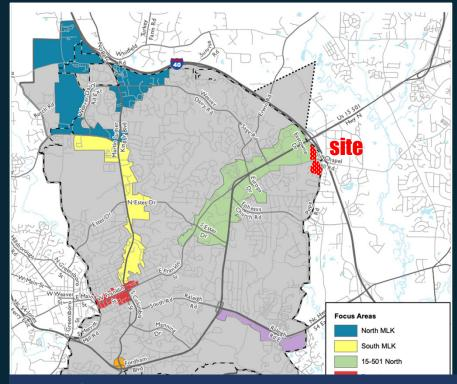
Spring 2023

Chapel Hill Crossings- Project Alignment with Town Goals - FLUM & Parkline East Village Framework

FLUM

This property is in the North 15-501 Corridor Focus Area promoting mixed uses, taller buildings, higher density, more interconnectivity especially for pedestrians

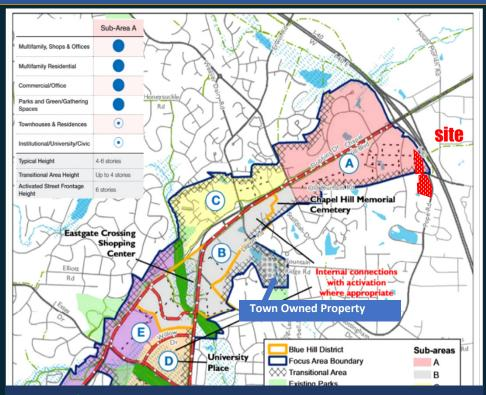
FLUM amendment requested in accordance with Chapel Hill Charting Our Future 2020



Future Land Use Map Interpretation

The Future Land Use Map, including both the town-wide map and the individual maps for each Focus Area, the Land Use Categories, and the Character Types were developed to provide guidance for specific areas throughout the Town. Special care was taken to ensure that the FLUM is generally accurate in interpreting the vision for the Town. However, the Future Land Use Map is not intended to provide site level guidance with precision. For sites located on the boundaries between Land Use Categories on the Future Lane Use Map (2050) or Sub-Areas on the Focus Area Maps, the mapped edges are not intended to be interpreted as a rigid boundary but should be interpreted in light of Chapel Hill 2020, Town policies relevant to the site, and the particular site circumstances.

Source: Chapel Hill Charting Our Future 2020



Map Amendments

The Future Land Use Map was constructed to provide flexibility and to reduce the need for FLUM amendments. However, there may be instances in the future that will require amendments to the FLUM. Such FLUM amendments should take place only in situations when the proposed amendment is:

1. Consistent with the goals and policies in the Chapel Hill 2020 comprehensive plan; and, 2. Addressing significantly changed circumstances since the Future Land Use Map-Update to Chapel Hill 2020 was adopted and/or amended.

Source: Chapel Hill Charting Our Future 2020

Chapel Hill Crossings - Project Alignment with Town Goals



Diverse offering of attainable for-sale housing

Offering public and civic spaces to better integrate the greater community and build neighborhood fabric through community activities, playground, and outdoor activity spaces for healthy living.

Expand pedestrian connectivity and designed for pedestrian experience

Urban design to place properly scaled structures in appropriate areas of the project. Concentration of higher density adjacent to major streets and single-family housing adjacent to existing single-family neighborhoods

More detailed stormwater mitigation plan

Design and project scope in line with Town's desired

Complete Communities development strategy

Reduce parking in front of the building and bring the building closer to the street

Accommodate some of the parking underground

Improved pedestrian connectivity

Incorporated Town's comments and design guidelines

Bring larger buildings to street edges

Create a series of connected green community spaces and pedestrian circulation

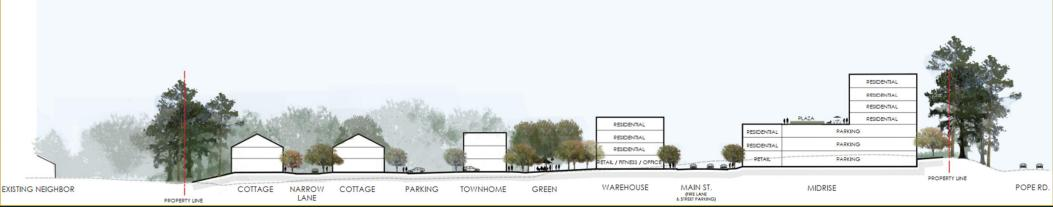
Accommodate a grid of smaller streets

Protect stream corridors




Chapel Hill Crossings - Project Section





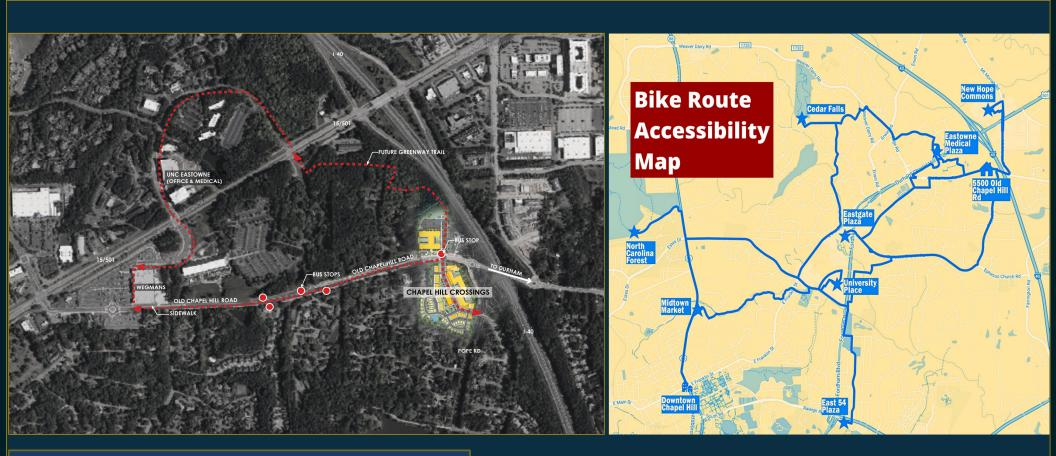
Chapel Hill Crossings - Placemaking



Chapel Hill Crossings - Bird's Eye View



Chapel Hill Crossings - Connectivity



Pedestrian Accessibility Map per Town proposed framework

Chapel Hill Crossings – Broad For Sale Housing Mix













This community features an array of housing options, including cottages, apartments, rowhouses, and townhomes with ADU options to enhance obtainability and opportunity for residents to live and work in one convenient location.

25-32 For Sale Cottages: range 800 -1,400 SF

12-36 For Sale Rowhouses: range 1,200 – 1,600 SF

17-23 For Sale Townhomes: range 1,600 –2,800 SF with first floor flex space

Community Amenities: fitness center, common greenspaces, co-working space, pedestrian walks









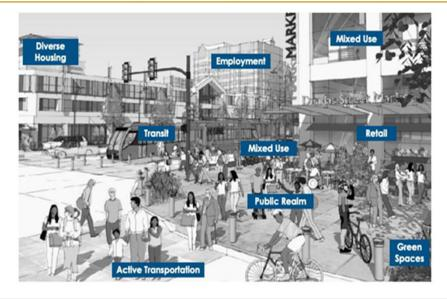




Chapel Hill Crossings – Complete Community Elements

Complete Community Elements		Chapel Hill Crossings
Wide variety of housing	٧	Studio to 3-bedroom, rental and sale, units with rentable ADUs
Walkable community	٧	Multiple pedestrian paths, limited vehicular crossings. Most cars will enter structured parking near the community entries to reduce car traffic within the project.
Transit	٧	Transit stops are located on Old Chapel Hill Road. Development will make a payment to Chapel Hill Transit for improvements.
Mixed Use including retail space	٧	Mixed use including retail space – small retail spaces are provided, and civic green space is appropriate for pop-up retail programming
Employment	٧	Nearby office, medical, and retail employment opportunities.
Civic space	V	Coworking space, indoor and outdoor gathering spaces
Green space	٧	Central green space, community garden, playground

Anatomy of a Complete Community









EB Capital Partners



