Translate Calendar lobs Contact Us News

How can we help you today?



SERVICES RESIDENTS BUSINESSES GOVERNMENT THINGS TO DO

- Planning
 - + Plans and Ordinances

Planning and Zoning **Application Forms**

- + Active Development
- Transportation Planning

Transportation Plans and Studies

Connected Roads Plan

Regional Transportation

Merritt Mill Lane Reallocation

Wayfinding

Shared Transportation and Bikeshare

Franklin Street Temporary Lane

CONNECTED ROADS PLAN













Town of Chapel Hill



Town Council Summary MAY 2023



















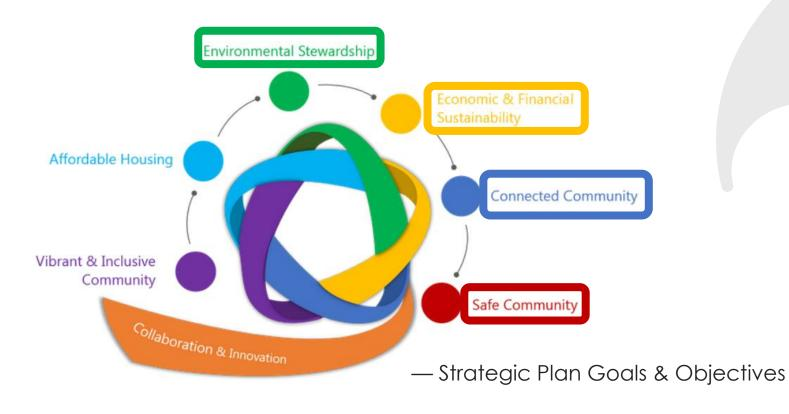
WHAT is a Connected Roads Plan?

Seeking to implement a consistent approach to local street connections

 seeking <u>best practices</u> of connecting communities for all modes

WHY is this important?








WHAT are the benefits?

DIRECT BENEFITS:

- Connectivity improves Fire / EMS response times
- Connectivity reduces trip length (miles + time)

INDIRECT BENEFITS:

- Safety
- Delay at intersections
- Mode choice
- Emissions



More physically

active residents

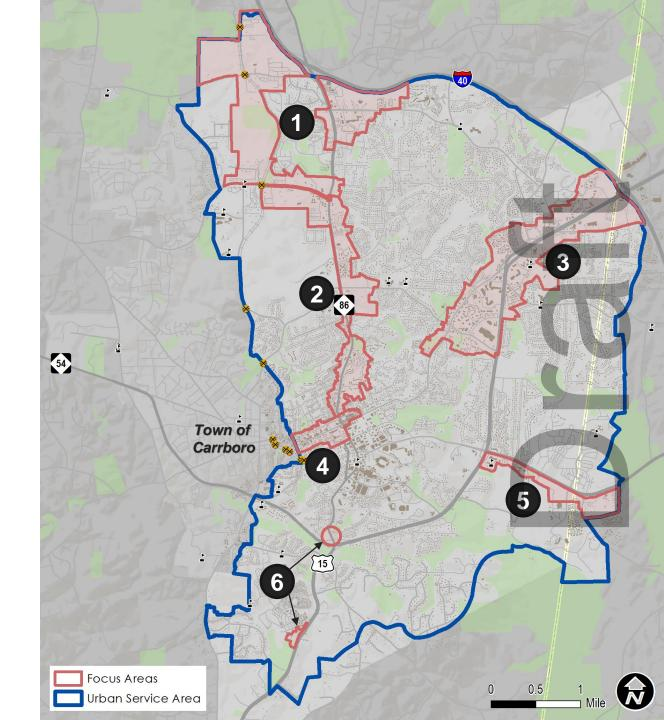
A safe way for

children to travel

WHERE are we prioritizing connections?

Potential for **new mixed-use development** (growth)

Major corridors are *constraint* to greater connection








HOW did we proceed?

In-person & *Virtual* Participation

- 1. Focus Group Discussions (x6)
- 2. Survey
- 3. Interactive Web Map
- 4. Round #1 Public Meeting
 - In-person meeting
 - Virtual meeting
- 5. Round #2 Public Meeting
 - In-person meeting
 - <u>Virtual</u> meeting



December 2022 – April 2023

Survey

Launched Jan 3rd
Closed Feb 16th
179 respondents

Top 3 Important TOWN Initiatives:

- 1. Improving walkability
- 2. Eliminating fatal / severe injury crashes
- 3. Environmental sustainability

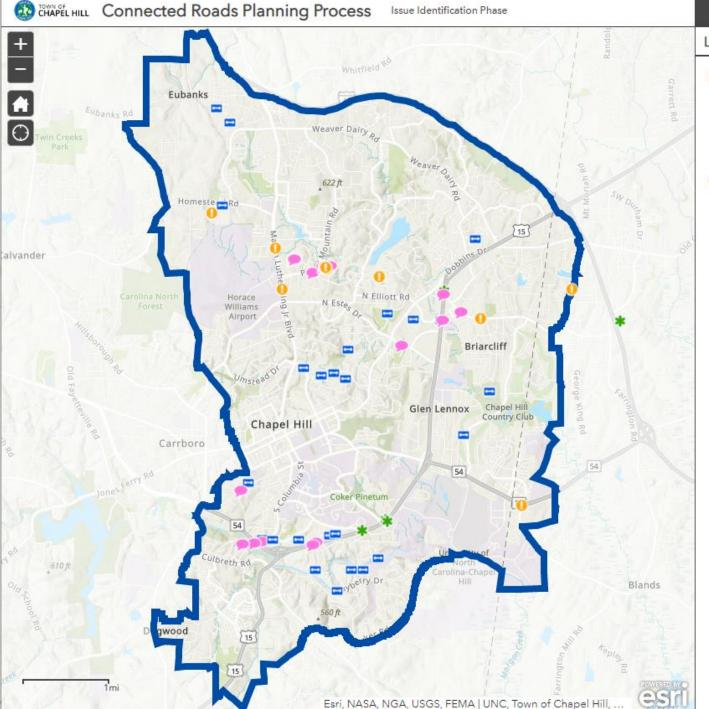
Convenience & Speeding Cars were recurring themes



Interactive Map

78 Points of Interest

- 32 Connection Needed
- 28 Other
- 13 Safety Hazard
- 5 Traffic Congestion



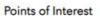




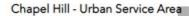








- * Traffic Congestion Here
- Safety Hazard
- New Connection Needed
- Other Describe





Urban Service Area





Connected Roads Planning Process (arcgis.com)

spoke spoke we listene

WHAT did we hear?

- 1. Value walkability and safety
- 2. Prioritize greenway connections
- 3. Residential cul-de-sac streets should be off-limits
- 4. No buildings to be impacted
- 5. Traffic noise and speeding cars are potential issues
- 6. For consistency, align with



Out

32%

ASSEMBLE

WHAT process did we follow?

Screening - Cut #1

68%

1. ASSEMBLE: all possible connections!

Cut #1: Not-feasible or Potential impact to buildings

EVALUATE

Screening – Cut #2

54%

14%

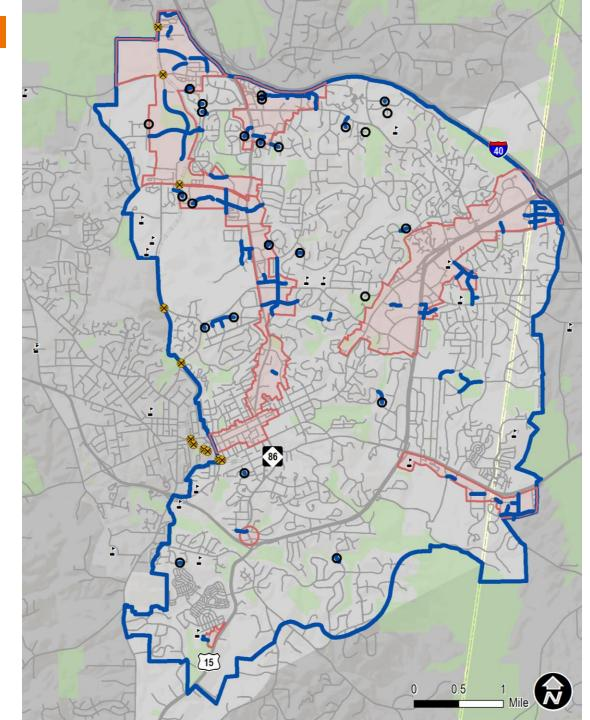
Bike / Ped

- 2. EVALUATE: desktop screening
 - Review: hydro / topo, adjacent land uses
 - Cut #2: Bike / Ped Connection Only

CATEGORIZE

14% 32% 8% high

- 3. CATEGORIZE: based on constructability
 - Few Constraints: relatively few constraints; Focus Areas
 - Moderate Constraints: some constraints; longer segment
 - High Constraints: several constraints / challenges

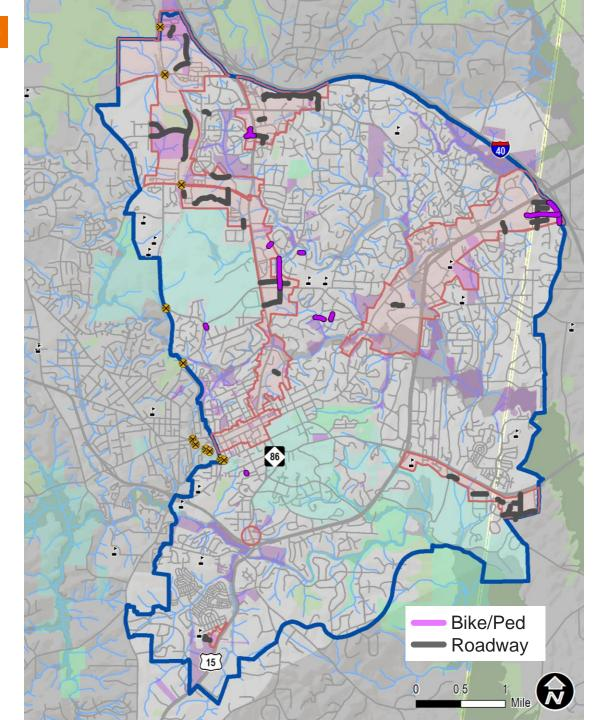


(1) ASSEMBLE

Existing stub-out streets
Interactive Map 'connections'
FLUM locations
"Universe" of connections



75 total connections considered Screening – Cut #1



(2) EVALUATE



Constraints that limit constructability

- Streams / Topo / Floodplain
- Railroad crossing
- Adjacent properties / uses

Potential benefits

traffic / walking / transit

50 remaining for review Screening – Cut #2





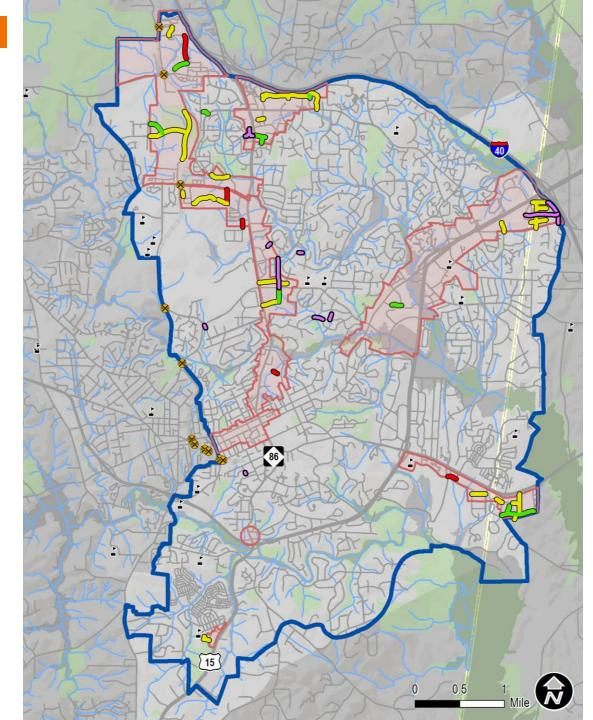




EVALUATE

Screening - Cut #2





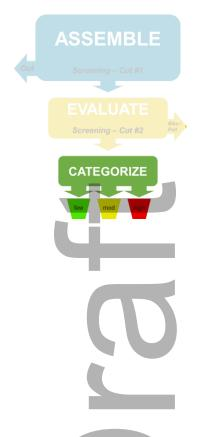
(3) CATEGORIZE

Based on 'constructability'

- Few constraints
- 24 Moderate constraints
- High constraints

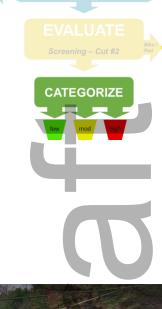
40 potential connections remain

Bike/Ped Connection Only













Next Steps

Adoption Process

- Open legislative hearing: Wednesday May 10th
- Public comment period/finalize plan
- Council action: Wednesday June 14th





Mike Rutkowski, Project Director mike.Rutkowski@stantec.com (919) 277-3106

Timothy Tresohlavy, Project Manager timothy.Tresohlavy@stantec.com (919) 532-2333



Bergen Watterson, Transportation Planning Manager <u>bwatterson@townofchapelhill.org</u> (919) 969-5064

Joshua Mayo, Transportation Planner jmayo@townofchapelhill.org (919) 969-5061

