

CONCEPT PLAN REVIEW: AURA SOUTH ELLIOTT, 200 S. ELLIOTT ROAD (Project #CP-23-1)

STAFF REPORT

TOWN OF CHAPEL HILL PLANNING DEPARTMENT

Britany Waddell, Director

Judy Johnson, Assistant Director Corey Liles, Planning Manager

DD	AD.	DED:	TY A	ПГ	1DE	cc
\mathbf{r}	VГ		1 I P	\ D L	/RL	.33

MEETING DATE

APPLICANT

200 S. Elliott Road; 1 and 3 Couch Road March 22, 2023

Katherine Murdoch, McAdams, on behalf of Trinsic

Residential Group

STAFF RECOMMENDATION

That the Council adopt the attached resolution transmitting comments to the applicant regarding the proposed development.

PROCESS

Council hears from the applicant, receives comments from the Community Design Commission, hears public comments, and offers suggestions to the applicant.

Because this review is a Concept Plan submittal, statements by individual Council members this evening do not represent an official position or commitment on the part of a Council member with respect to the position he or she may take when and if the Council considers a formal application.

PROJECT OVERVIEW

The approximately 4.2-acre site is located near the Village Plaza shopping center and Berkshire Chapel Hill apartments. Zoning for the site is Office/Institutional-2 (OI-2) and Residential-5 (R-5).

The proposal includes demolition of the existing building and construction of a 5-story multifamily project with structured parking and amenities.

The proposal would require a rezoning. A Conditional Zoning review is typically necessary for the formal application.

- ATTACHMENTS Long-Range Plans Evaluation
 - **Draft Staff Presentation**
 - Resolution A, Transmitting Council Comments
 - Community Design Commission Comments
 - Applicant Materials
 - Applicant Draft Presentation

PROJECT LOCATION





Long Range Plans Evaluation

The following report provides an evaluation by Planning Staff of the Concept Plan site, based on long-range planning considerations.

	T				
PROPERTY ADDRESS 200 S. Elliott Road; 1 and 3 Couch Road	CURRENT ZONING DISTRICT Office/Institutional-2 (OI-2) and Residential-5 (R-5)				
EXISTING LAND USE Office/Institutional		PROPOSED LAND USE Multifamily Residential			
	ERTIES – EXISTING LAI ng (Signature Healthcare)	ND USES			
South: Retail; Multifamil	y (Sunstone Apartments)				
East: Retail; Multifamily	(Village Plaza, Elliott Squ	are, Berkshire Chapel Hill)			
West: Office					
APPLICABLE ADOPTE	D PLANS				
□ Future Land Use Map		□ Cultural Arts Plan			
$\ oxdot$ Mobility and Connecti	vity Plan				
☑ Parks Comprehensive Plan		oxtimes Climate Action and Response Plan			
		☐ West Rosemary Street Development Guide			
\hfill Chapel Hill Bike Plan		☐ Central West Small Area Plan			
SUMMARY OF DIAN CO	ONSTDEDATIONS AFEE	TING THE CONCEDT DIAN SITE			

SUMMARY OF PLAN CONSIDERATIONS AFFECTING THE CONCEPT PLAN SITE

Map excerpts on following pages demonstrate the Plan Considerations listed below. The location of the Concept Plan proposal is marked with the

symbol.

Future Land Use Map (FLUM): North 15-501 Corridor, Sub-Area B

- Sites within the North 15-501 Corridor are designated for high intensity uses that "balance its role as a gateway to Town from points east and a destination that draws residents, employees, shoppers, and visitors from elsewhere." Employment centers within proximity to future transit stops are encouraged in this area.
- Multifamily residential, Multifamily/Shops/Offices, Commercial/Office, and Parks/Gathering Spaces are listed as *Primary (predominate) Uses* for the Sub-area.
- Institutional/University/Civic and Townhouses/Residences are listed as *Secondary Uses* for the Sub-area (allowed, but not predominate).
- Typical building height guidance for the sub area is 4-6 stories.
- The frontage along Elliott Road is designated as an *Activated Street Frontage*. The suggested building height is 6 stories, and buildings should engage with the street without parking located in between.

Mobility and Connectivity Plan

- The Mobility and Connectivity Plan recommends bike lanes for the site's frontage along Elliott Road.
- The Plan also recommends multi-use paths along major roadways in the 15-501 corridor, and significant transit-oriented improvements such as dedicated transit lanes in the center median of US 15-501.
- The site is located near the proposed "Eastern Explorer" bicycle/pedestrian priority corridor.

Parks Comprehensive Plan

- The site is within the Neighborhood Park service area of Pritchard Park.
- The site is within the Community Park service area of Community Center Park as well as a proposed Community Park near Ephesus Church Road.

Greenways Master Plan

 The site is located in close proximity to the Lower Booker Creek Trail. The Plan does not identify any other greenway opportunities impacting this location.

Chapel Hill Bike Plan

 Mapping of future bike facilities in the Bike Plan is superseded by the Mobility and Connectivity Plan. The Bike Plan provides some additional detail on facility design.

Stormwater Management Master Plan

• The site is located in the Lower Booker Creek Subwatershed (BL10). The applicant should coordinate with Chapel Hill's Stormwater Management Division to understand relevant stormwater considerations.

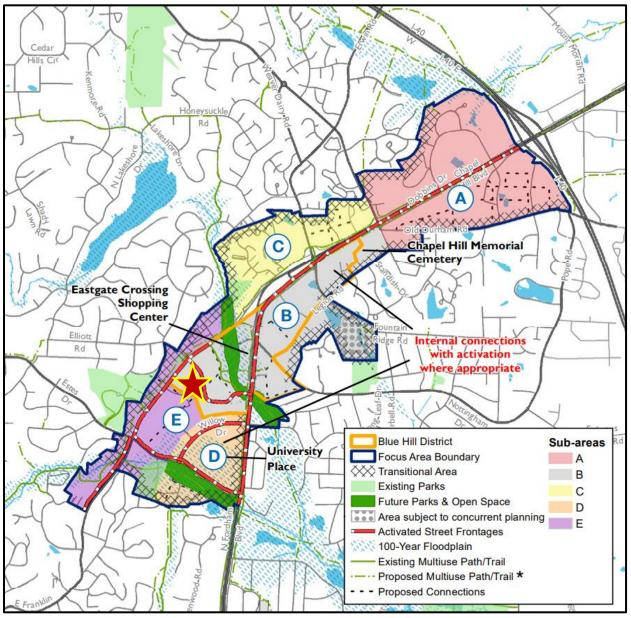
Climate Action and Response Plan

(Note: no map excerpt provided, as the Plan is generally text-based)

- Developing the site in accordance with the Future Land Use Map and Mobility Plan would contribute to the following Plan actions:
 - o Create walkable, bikeable, transit-served neighborhoods
 - Increase bicycling, walking, and transit use
- Conditions for development could contribute to the other actions in the plan such as:
 - o Increase transit ridership and implement Bus Rapid Transit
 - Net-zero emissions for new construction
 - Create a town-wide EV charging station network
 - o Protect water quality, natural, and agricultural resources
 - o Enhance green infrastructure

Aura South Elliott

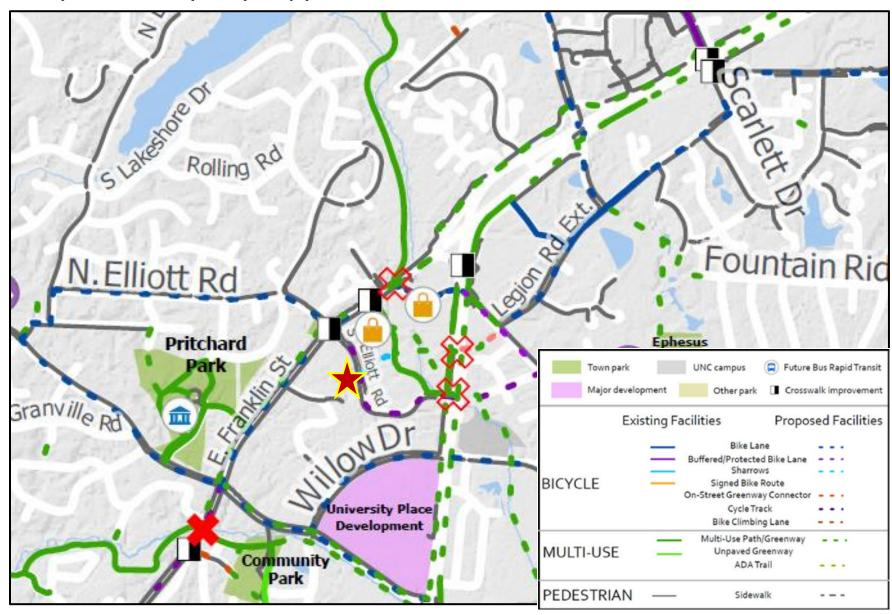
Future Land Use Map (Excerpt)



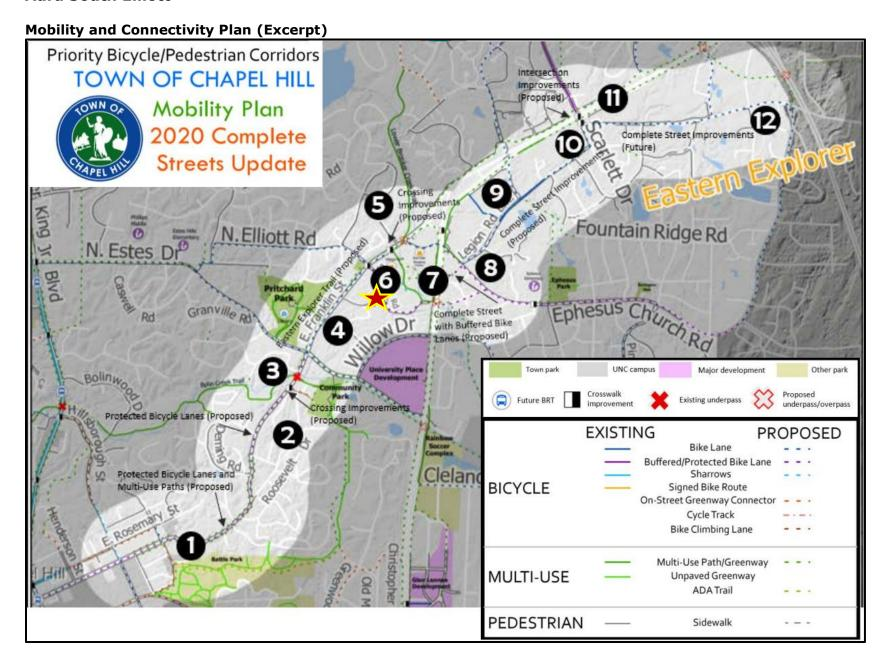
	Sub-Area B	
Multifamily, Shops & Offices		
Multifamily Residential	•	
Commercial/Office		
Parks and Green/Gathering Spaces		
Townhouses & Residences	•	
Institutional/University/Civic	•	
Typical Height	4 stories	
Transitional Area Height	Up to 4 stories	
Activated Street Frontage Height	6 stories	

Aura South Elliott

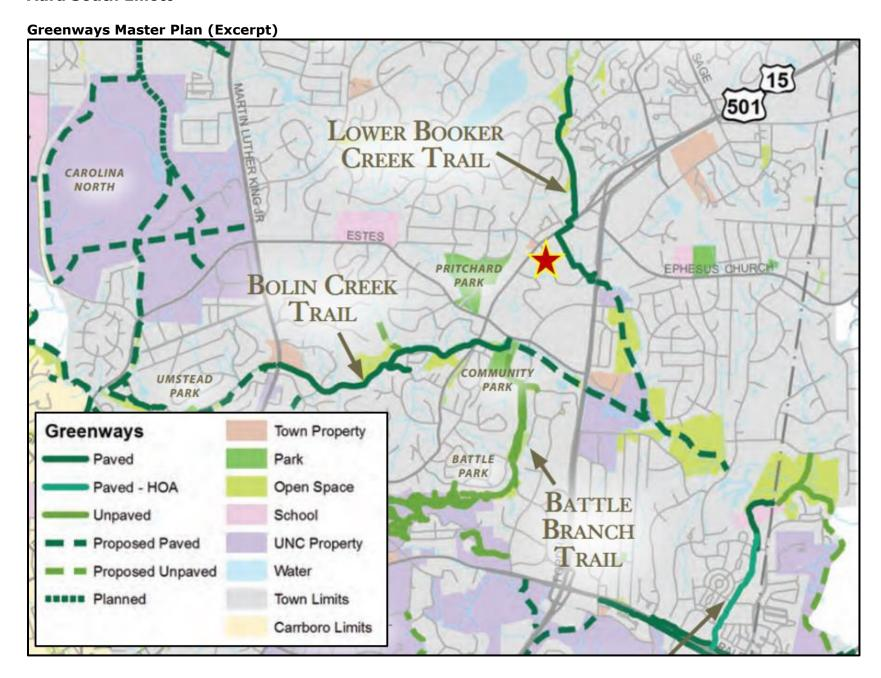
Mobility and Connectivity Plan (Excerpt)



Aura South Elliott

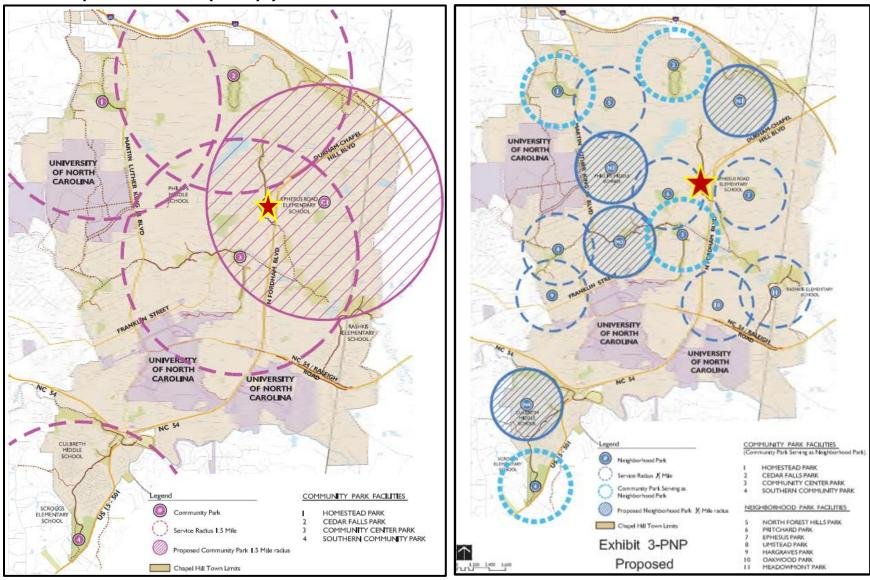


Aura South Elliott



Aura South Elliott

Parks Comprehensive Plan (Excerpt)



Aura South Elliott

Stormwater Management Master Plan (Excerpt)

