

LONG-RANGE PLANS EVALUATION

Hillmont

The following report provides an evaluation by Planning Staff of the Concept Plan site, based on long-range planning considerations.

PLICANT	CURRENT ZONING DISTRICT
dams, on behalf of Northwood in	Mixed Use Village (MU-V)
١	dams, on behalf of Northwood

EXISTING LAND USE	PROPOSED LAND USE
Vacant / Undeveloped	Multi-Family
SURROUNDING PROPERTIES - EXISTING LAND U	JSES
NC-54 Vacant (North), Multi-Family (South), Residential (Residential (West)	al (East),
FUTURE LAND USE MAP (FLUM) FOCUS AREA	FLUM SUB-AREA
NC-54 Corridor	A
OTHER APPLICABLE ADOPTED PLANS	
$\ \square$ Parks Comprehensive Plan	□ Climate Action and Response Plan (NEW)
□ Greenways Master Plan	$\hfill \square$ West Rosemary Street Development Guide
□ Chapel Hill Bike Plan	☐ Central West Small Area Plan
□ Cultural Arts Plan	
<u> </u>	

SUMMARY OF PLAN CONSIDERATIONS AFFECTING SITE

Map excerpts on following pages demonstrate the Plan Considerations listed below. The location of Hillmont is marked with the **symbol.

Future Land Use Map (FLUM)

- The project is located in the NC-54 Corridor Future Focus Area, Sub-Area A.
- Multifamily Residential is identified as one of the appropriate Primary land uses.
- Typical Height in the Sub-Area is 4-6 stories.
- No features are shown for Transitional Area, Activated Street Frontages, Proposed Connections, or Future Parks & Open Space impacting the site.

Mobility and Connectivity Plan

- The site has minimal road frontage.
- Multi-Use Path/Greenway is proposed on the north edge of the site along NC-54.
- A future Bus Rapid Transit station is located within ¼ mile of the site. The applicant should coordinate
 with Chapel Hill Transit for the latest information on BRT design, station locations and any potential
 connections.

Greenways Master Plan

- Proposed paved, north side of site along NC-54.
- The applicant should coordinate with Chapel Hill Parks & Recreation for the latest information on trail alignment, design, and construction timing.

Chapel Hill Bike Plan

• Mapping of future bike facilities in the Bike Plan is superseded by the Mobility and Connectivity Plan. The Bike Plan provides some additional detail on facility design.

Cultural Arts Plan

• No opportunities for integrating public art are identified at locations that impact the site. There are adjacent nodes adjacent to the site.

Stormwater Management Master Plan

 The site is mostly located in the Little Creek Arm Subwatershed, with an eastern portion of the site located in the Cedar Fork Subwatershed (BL8). The applicant should coordinate with Chapel Hill's Stormwater Management Division to understand relevant stormwater considerations.

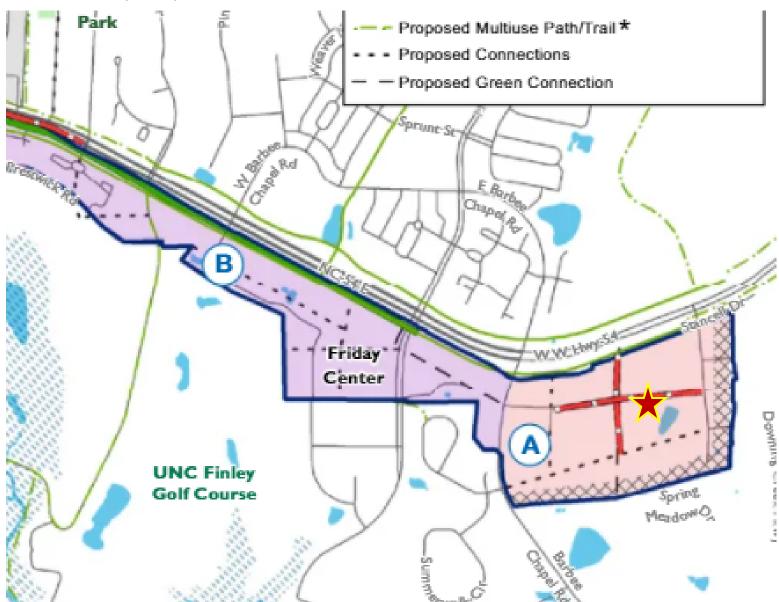
Climate Action and Response Plan (NEW)

(Note: no map excerpt provided, as the Plan is generally text-based)

- Developing the site in accordance with the Future Land Use Map and Mobility Plan would contribute to the following Plan actions:
 - Create walkable, bikeable, transit-served neighborhoods
 - Increase bicycling, walking, and transit use
- Conditions for development could contribute to the other actions in the plan such as:
 - Net-zero emissions for new construction
 - Create a town-wide EV charging station network
 - Protect water quality, natural, and agricultural resources
 - Enhance green infrastructure

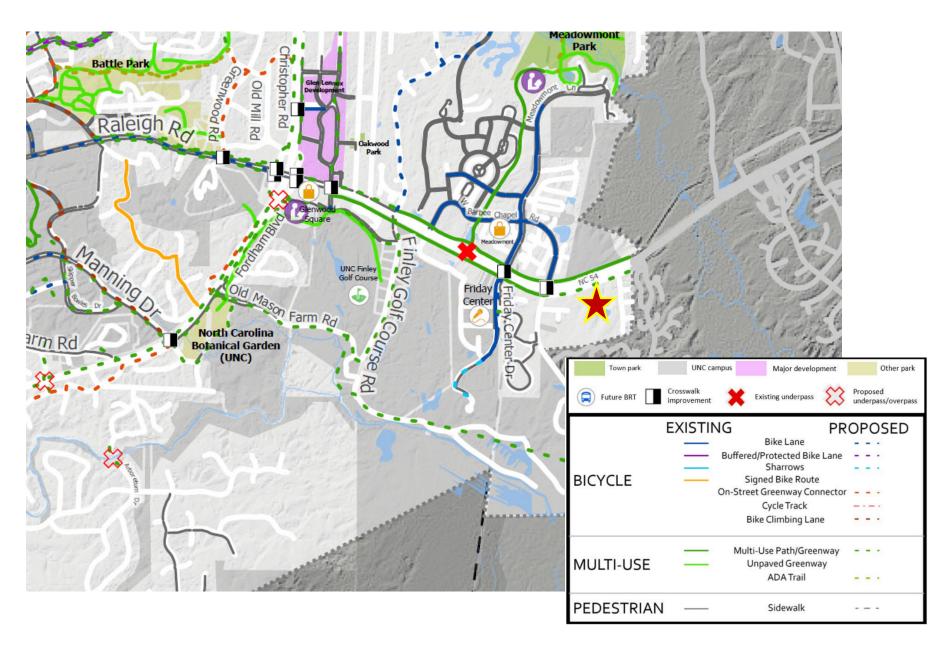
Hillmont

Future Land Use Map (Excerpt)



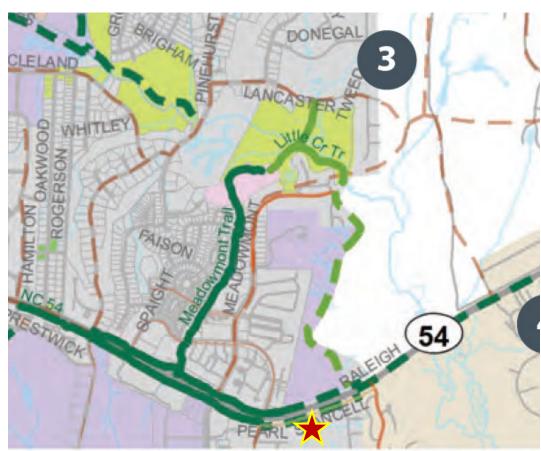
Hillmont

Mobility and Connectivity Plan (Excerpt)



Hillmont

Greenways Master Plan (Excerpt)



Hillmont

