# STREETSCAPE & INFRASTRUCTURE: ANN ARBOR DOWNTOWN DEVELOPMENT AUTHORITY

Greater Chapel Hill – Carrboro Visit (WELCOME!!): September 16, 2024



# AGENDA

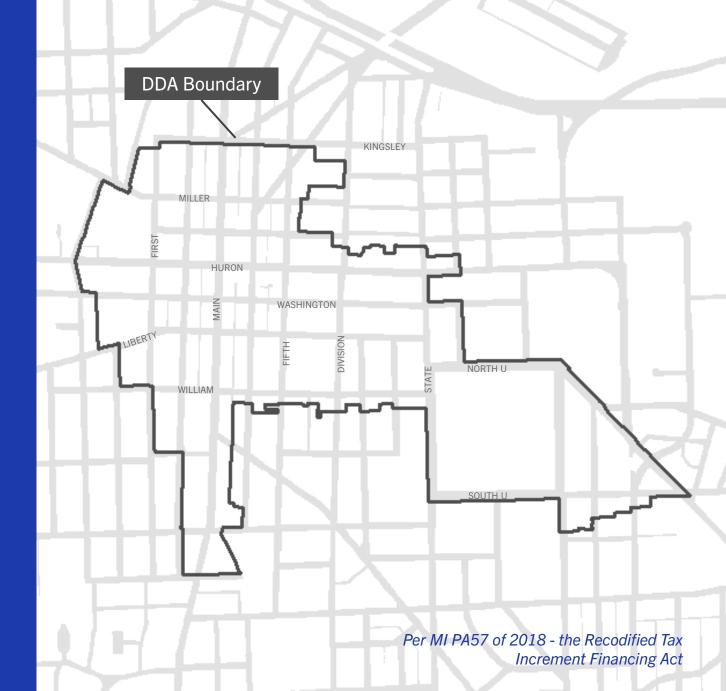
- Ann Arbor DDA Overview
- Capital Projects
- Maintenance
- Construction Disruption Management
- Public Restroom Pilot

What is a Downtown Development Authority (DDA)?

A component-unit of the City in which it is established.

Uniquely positioned to accomplish goal driven infrastructure downtown.





# **DDA: Two Separate Systems**

#### PARKING

#### Operate public parking system for the City

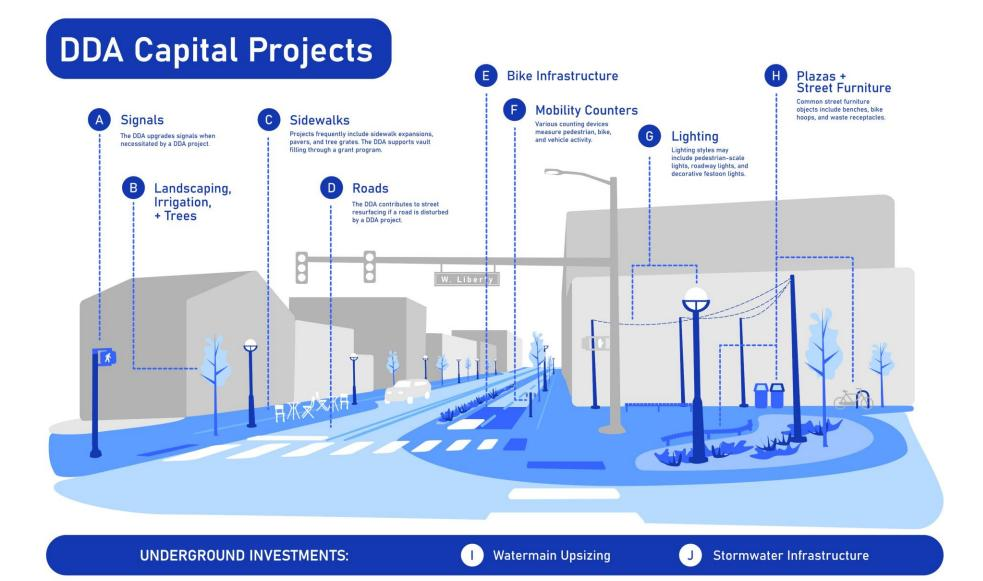
#### **TAX INCREMENT FINANCE SYSTEM**

Investments in downtown in support of City goals





# **Goal-Driven Capital Projects**







Development of City-Owned Properties for Affordable Housing



### **People-Friendly Streets Projects**

Eight Major Infrastructure Projects Completed Since 2017


- South University Streetscape
- Fifth & Detroit Streetscape
- William Street Bikeway Ann Arbor's First Two-Way Protected Bikeway
- Huron Street Streetscape & Fourth Ave. Canopy Removal
- First & Ashley Street Two-Way Restoration & Bikeway
- Division Street Bikeway
- Miller/Catherine Bikeway & Affordable Housing Utility Upgrades
- State Street Curbless Street Ann Arbor's First Curbless Street

# Fifth & Detroit Reconstruction & Streetscape

Drivers stopping for pedestrians increased from **48%** to **97%** after the project construction.

**15%** visitor increase after construction compared to **0%** increase for Kerrytown as a whole.





# **Bikeway Projects – William, Division, First Street**







# First & Ashley 2-Way Restoration & Reconstruction

**43%** reduction in speeding drivers on First Street


**30%** reduction in speeding drivers on Ashley Street

28% visitor increase afterconstruction compared to9% increase for the MainStreet area as a whole






# **Huron Street Streetscape**



Extensive **streetlight** installation

Permeable pavers

Critical signal changes



# Miller/Catherine Bikeway and AAHC Watermain Installation

**Final segment** of protected Bikeway loop


**\$1.2M** in infrastructure support for Dunbar Tower



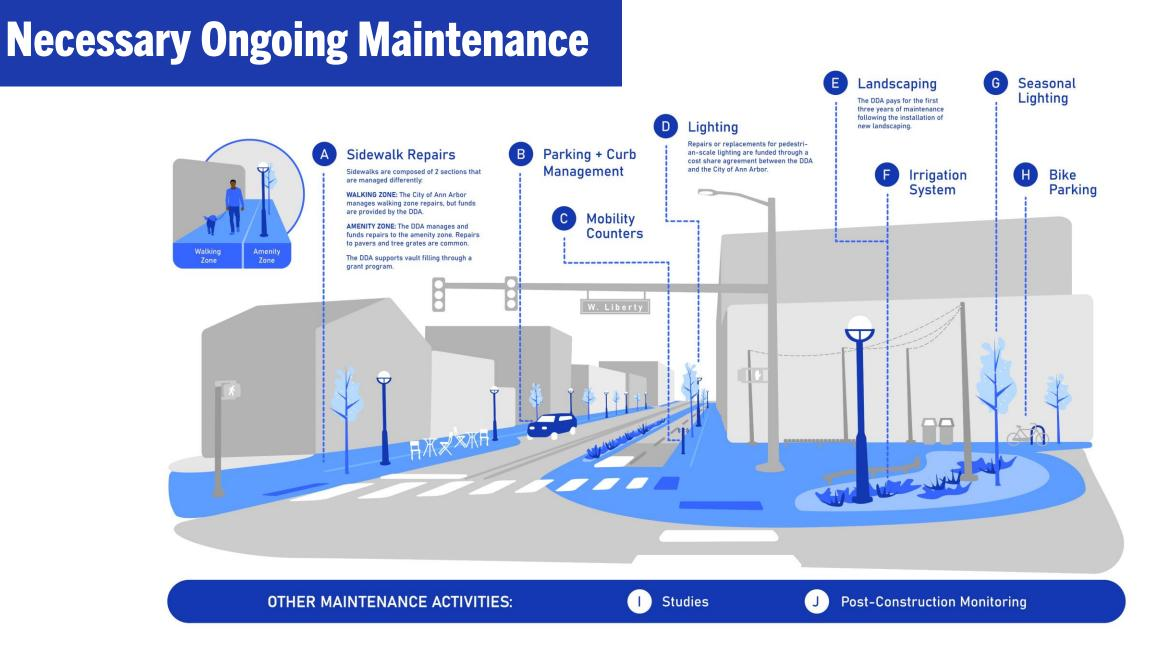
### **State Street Streetscape & Reconstruction**

**3** blocks of curbless street in the heart of State Street to provide great accessibility and flexibility for special events & outdoor dining


18% visitor increase afterconstruction compared to 14%increase for the State Streetarea as a whole







#### Sidewalk and Paver Repair



#### Benches and Landscaping




#### Mobility Counters




#### Tree Grate Expansion and Maintenance



#### Vault Grant



#### Holiday Lights



Irrigation



# **Construction Disruption**



No silver bullet

Acknowledge construction is disruptive

Realistic, responsive, and frequent communications

Comprehensive communications plan

- Impacted businesses
- Public
- Navigation

# **Communications – Impacted Businesses**

Weekly / daily email updates

**Dedicated Facebook group** chronicling project with updates and photos

Weekly on-site construction meetings

|     | Chats                                | Manage 4 |
|-----|--------------------------------------|----------|
| A   | Community home                       |          |
| 0   | Overview                             |          |
| Adr | nin tools                            | ,        |
| ٢   | Admin Assist<br>1 action, 1 criteria |          |
| ò   | Participant requests<br>0 new today  |          |
| Ū   | Badge requests<br>0 new today        |          |
| Ч   | Promote group<br>Start campaign      |          |
| å   | Participation questions              |          |



#### Group by Ann Arbor DDA

| ublic group | 84 members |               |                  |
|-------------|------------|---------------|------------------|
| 00          |            | 200           | 🕂 Invite 🍌 Share |
|             |            | 2 ° 0         |                  |
|             |            | \$** <b>0</b> |                  |

### **Communications – Public**

Lamp post banners


Local publication ads

Bus ads

Monthly newsletter updates

Website

#### ANN ARBOR'S FIRST PROTECTED BIKE LANE



William Street Bikeway peoplefriendlystreets.org

#### **Project Updates**

#### State Street



Phase 2 of the <u>State Street project</u>, North University to Huron, is underway. Clean up will begin the week of July 10 in preparation for the or pausing for Art Fair, July 20 -22. Constructor will remobilize immed. Constructor will remobilize immed. Construction This final phase of the project is anticipated to be complete in early September. For ongoing updates visit the State Street <u>construction</u> page on Facebook.

# **Communications – Navigation**

Signage plan in advance

Signage on demand




# LOCAL TRAFFIC ONLY **DETROIT ST. OPEN**



**KERRYTOWN**<sup>®</sup>

**THIS WAY** 



# **CITY OF ANN ARBOR THRONE BATHROOM LOCATIONS**





**1. 100 block of East Washington Street** (east of Main Street on the north side of the street)

Robert J. Delonis Center, 312 W. Huron Street
Ann Arbor Farmers Market, 315 Detroit Street
Liberty Plaza Park, 310 South Division Street

- 5. West Park, 215 Chapin Street
- **6. Riverside Park, 1000 Canal Street** (*near the Border-to-Border Trail*)
- 7. and 8. Veterans Memorial Park, 2150 Jackson Avenue

### Public Restroom Pilot

Goals of one year pilot

· Welcoming and easily accessible to all people

- A well-used amenity that adds to the Downtown experience and overall vibrancy
- Inclusive and responsibly managed

• Clean and reliable public restrooms that people would be happy to use them more than once

### Turnkey service

Flexible placement

Data-informed



\$24k annual lease per unit

\$3k - \$5k monthly service fee per unit

DDA funding 2 units

Minimum 10 units / City funding 8 units

